

Figure 6: Kingston Town Neighbourhood

Metropolitan Open Land

Local Centres

Key Areas of Change

Priority area where barriers to employment are to be addressed

Strategic Landmark

District Centres

Housing Opportunity Areas

Locally Significant Industrial Site

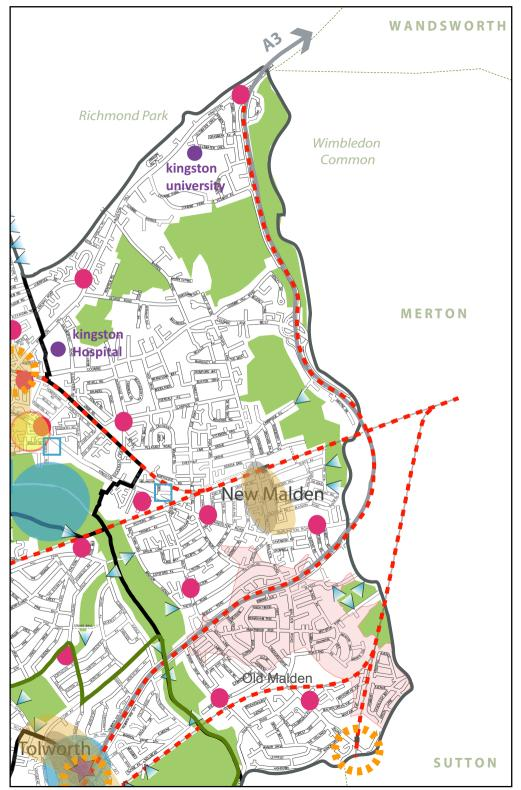
Gateway

Key Views into and out of Open Space

Major Movement Barrier

Figure 7: Maldens and Coombe Neighbourhood







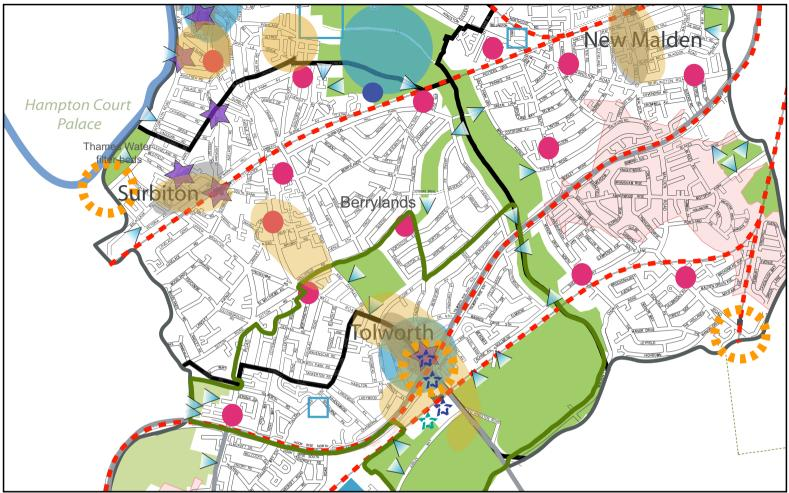
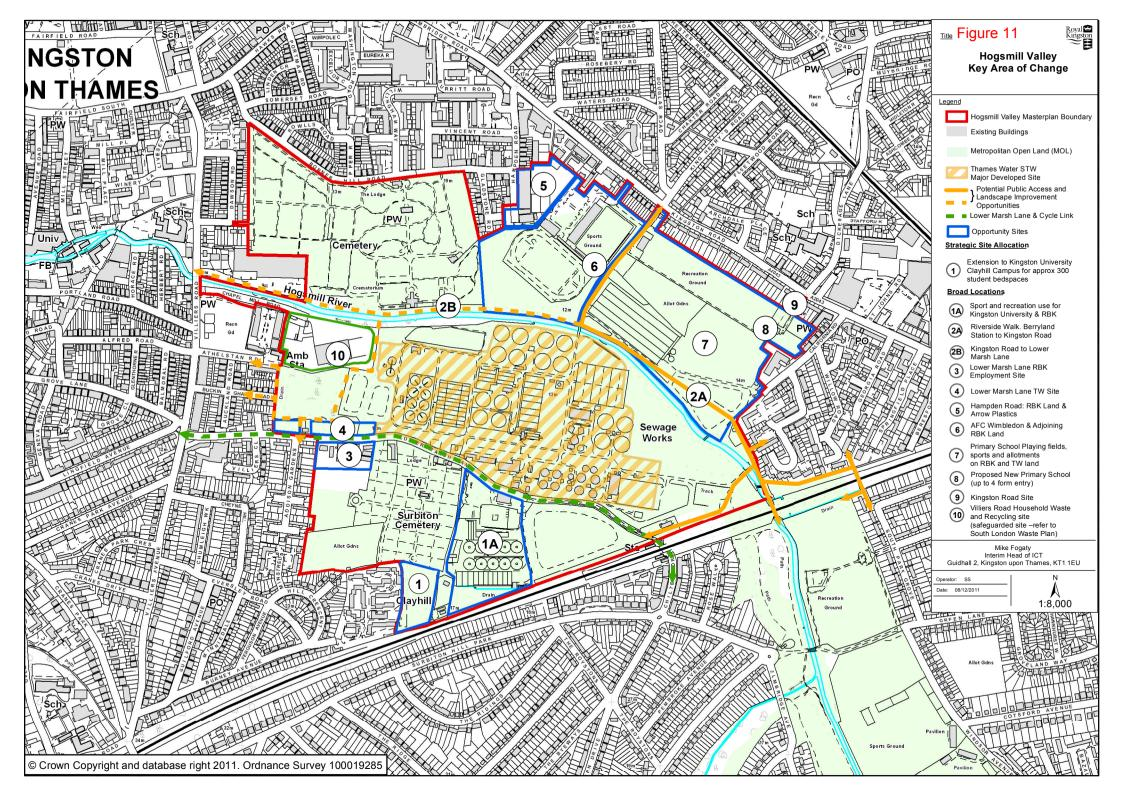
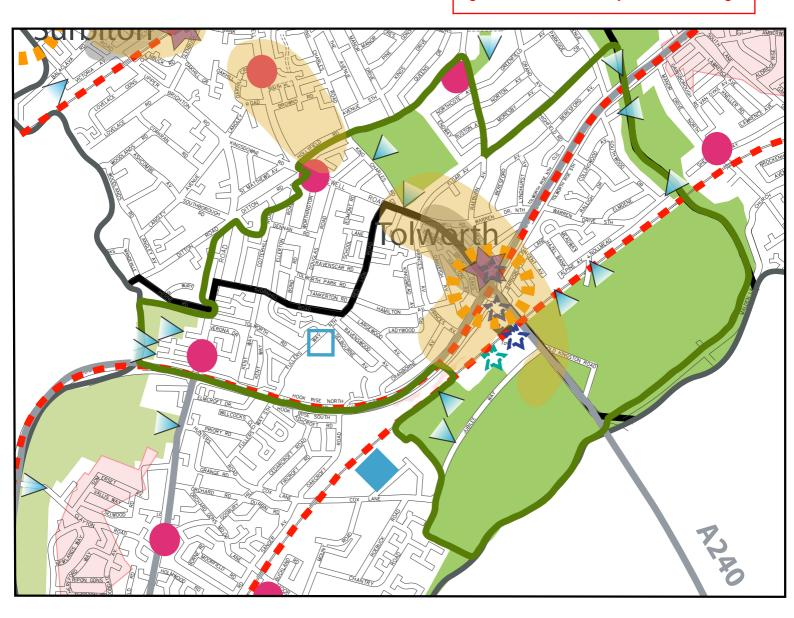


Figure 9: Surbiton Neighbourhood Metropolitan Open Land **Housing Opportunity Areas** Potential Area of New Managed Student Housing Green Belt **Locally Significant Local Centres Industrial Site** Strategic Industrial Location Key Areas of Change Gateway Retail Deficiency Areas Key Views into and out of Open Space Strategic Rail Freight Site Strategic Landmark Major Movement Barrier **Development Areas District Centres**







- Green Belt
- Local Centres
- Strategic Landmark
- Development Areas
- District Centres
- Tolworth Boundary

- Housing Opportunity Areas
- Locally Significant Industrial Site
- Strategic Industrial Location
- Gateway
- Key Views into and out of Open Space
- Major Movement Barrier
- Strategic Rail Freight Site



