Statement of Consultation Riverside Public Realm SPD

July 2018



Statement of Consultation Draft Riverside Public Realm Supplementary Planning Document

Contents

1. Introduction	2
2. Consultation Process	2
3. Stage One - (October 2016) Early Engagement with stakeholders	2
Walkabouts	2
Drop-in Session	3
4. Stage Two - Formal public consultation	4
Consultee Notification	5
Riverside Newspaper	5
Drop in public consultation events	6
Online survey	6
5. Summary of responses and main issues	7
6. Responses received from specific consultation bodies	7
7 . Conclusion	7
Appendix 1 - Consultees	8
Submitted representations	15
Appendix 2 - Online Survey and Quantitative Analysis of Survey Results	17
Content of online survey	17
Main findings from online survey	17
Profile of respondents	21
Appendix 3 - Proposed changes to the Riverside SPD	24

1. Introduction

This Consultation Statement sets out the approach and summarises the results of the public consultation undertaken by the Royal Borough of Kingston on the draft Kingston Riverside Public Realm Supplementary Planning Document (Riverside SPD) which took place between the 19 January 2018 and 19 March 2018.

The draft Riverside SPD was produced to explore how the riverside in Kingston can be improved. The vision and project ideas set out in the SPD were produced in collaboration with local groups and stakeholders at an early stage to help shape the SPD, so that it reflects local aspirations.

This report summarises the feedback received during the different stages of the consultation process. These comments have helped to shape the final draft of the SPD.

2. Consultation Process

The overall engagement process carried out for the SPD is set out below. The vision for the Riverside area has been developed through a process of analysis, high level engagement at an early stage, assessment and then finally engagement. The process comprised two stages of engagement, concluding with formal consultation carried out in early 2018:

- Stage 1 (October 2016) Early Engagement with stakeholders
- Stage 2 (January-March 2018) Formal Public Consultation

3. Stage One - (October 2016) Early Engagement with stakeholders

Between 4 and 11 October 2016, Stage 1 sought to understand the issues and aspirations of the Riverside area with a wide range of stakeholders. These included a selection of local businesses, landowners, resident associations, community and boat user groups with particular interest in the operation of the river, or were located in or close to close the SPD area.

Walkabouts

An important part of this process was the Council's focus on engagement with stakeholders who used the River Thames. The Council organised three informal walkabouts within the SPD area. During each walkabout attendees were invited to share their thoughts, concerns and reactions to the riverside and its operation.





Drop-in Session

In addition to the walkabouts, stakeholders were invited to come to a drop in session hosted at the Guildhall to provide additional or more in depth feedback.





4. Stage Two - Formal public consultation

The draft Riverside SPD was published for the formal consultation period from the 19 January 2018 until 19 March 2018 for a period of eight weeks. During this time the Council undertook a wide range of methods of communication in order to ensure that notification of the consultation reached as many people in the borough as possible. A full list of all engagement activity with details of timings are set out below.

Engagement activity	Date
10,500 Riverside newspapers were distributed to residents, local organisations and businesses within a 500m radius of the draft Riverside SPD area.	18/01/18
900 newspapers and posters distributed to community hubs such as places of worship, education establishments, cafes, leisure centres and large businesses in Kingston Town Centre.	January-February 2018
2500 emails sent to statutory consultees, residents, boat user groups and businesses informing them about the consultation and how to respond	19/01/18
Printed copies of the SPD made available in all 7 libraries throughout the borough, at the Information and Advice Centre at Guildhall 2 and at all the drop in events	18/01/18
JCDecaux digital screens in Clarence Street and Wood Street in Kingston Town Centre	19/01/18 -19/03/18
80 posters were put up on community notice boards and lampposts in SPD area and Kingston Town Centre	January - February 2018
A Public Notice was produced to inform people about the consultation, drop in events and how to respond in the Surrey Comet	19 January 2018
A press release was produced in collaboration with the Communications team and published in the Surrey Comet	26 January 2018
Online engagement	Date
Social media (Facebook, Twitter) - organic and paid for social media campaign	January - March 2018
The document was available to download via the Council's website www.kingston.gov.uk/rverside as well as the Council's online survey portal at https://www.kingstonconversations.co.uk/riverside .	January - March 2018
A specific webpage about the consultation and how people	January - March 2018

can respond at www.kingston.gov.uk/riverside , plus banner advertising on the council homepage	
Online consultation portal page set up with online survey - www.kingstonconversationbs.co.uk/riverside	January - March 2018
Kingston University newsletter	March 2018

Consultee Notification

All those on the Strategic Planning database, which included more than 2,000 consultees, were informed of the consultation by email, advising on details of the online survey and upcoming drop in events.

A complete list of consultees can be found in Appendix 1 of this report.

Riverside Newspaper

A special Riverside information newspaper and poster was produced to tell people about the consultation, consultation timings and how to respond. Over 10,000 newspapers were distributed to residents within a 500m radius of the SPD area. In addition copies were distributed to libraries, local businesses, community groups, leisure facilities and education establishments.



Drop in public consultation events

The Council organised three drop in events - all of which were advertised through the distribution of consultation posters across the borough. These events included:

Date and time	Event	Council attendees	Estimated number of attendees
Saturday 13 January 2018 11am-1:30pm	Kingston Conversations event at Richard Mayo Centre	2	10-20
Wednesday 31 January 2018 3pm-6:45pm	Minima Yacht Club	2	50-60
Saturday 3rd February 2018 10am-2pm	Minima Yacht Club	3	60-70

At the drop in events we asked people to share their thoughts in response to the vision for the riverside. We split the Riverside into three areas - Canbury Gardens, Historic Wharves and Market Town and Town End park to Ravens Ait. Large maps displayed the proposals for each of the three areas of the Riverside and people were invited to give their feedback as to whether they agreed or disagreed with each proposal, justification for their feedback, and provide any further comments.



Poster and Drop in event at Minima Yacht Club

Online survey

All stakeholders were encouraged to respond to the Riverside SPD via an online survey on the council's engagement portal. The full list of survey questions are set out in Appendix 2 of this report.

5. Summary of responses and main issues

In total, the Council received **141** consultation responses. This includes:

- **104** online respondents to the online survey, 76% of which were from local residents;
- **35** emailed responses received from local residents, resident associations, local businesses and specific consultation bodies.
- 2 postal responses from local residents, resident associations, local businesses and statutory consultees.

The main issues identified fall into three main areas:

- the impact of proposals on the operation of the river for river users and the potential for conflict between different uses (e.g. fishing or ecological enhancements on boating, sailing and other leisure activities),
- the potential for conflict between different land-based users (inc. pedestrians and cyclist, residents and activities such as eating/drinking and, balancing the restfulness of certain parts of the river with more active uses), and
- the impact of moorings on the use and attractiveness of the riverside.

6. Responses received from specific consultation bodies

- **Environment Agency:** The key issues and opportunities for the Environment Agency relate to: riverside development; flood risk management and climate change; ecological enhancement of the waterfront)
- **Thames Water:** Concerns raised about the provision of infrastructure (particularly water and wastewater infra) in support of new developments.
- Surrey County Council: No comment.
- London Borough of Richmond upon Thames: See letter for full response (inc. detailed points not summaries here
- **North Kingston Forum:** See letter for full response (inc. detailed points not summaries here)

7. Conclusion

All comments received through the formal consultation methods have been reviewed, a summary of which are available in Appendix 3. This Appendix also sets out how comments raised have been responded to, including an explanation of why changes have been taken on board. Where comments have not been incorporated into the revised SPD an explanation is provided, in compliance with Reg.12 of the 2012 Local Planning Regulations. A revised version of the SPD document has been developed, including extensive changes in response to consultation feedback.

In light of the main issues raised the following revisions have been incorporated. Changes focus on the resolution of conflict, including;

- Highlighting the risks to continued operation of the river as a result of conflict with other uses including biodiversity improvements,
- Clearer definition of the location of and scope for the proposed sharing of cycle and pedestrian areas,
- More clearly defining the appropriateness (or otherwise) of 'active' uses, in areas which are cherished for their relaxing qualities.

In line with feedback about the clarity and useability of the SPD significant changes have been made to formatting and clarity of the document.

Appendix 1 - Consultees

Specific Consultation Bodies

Claygate Parish Council

Coal Authority

Elmbridge Borough Council

Environment Agency

Epsom and Ewell Borough Council

Ham and Petersham Neighbourhood Forum

Kingston CCG

Kingston Hospital NHS Foundation Trust

London Borough of Croydon London Borough of Lambeth London Borough of Merton London Borough of Richmond London Borough of Sutton London Borough of Wandsworth London Gypsy and Traveller Unit

Mayor of London (Greater London Authority)

Mayor's Office for Policing And Crime (MOPAC)
Metropolitan Police on behalf of Metropolitan Police

Authority

Mole Valley District Council

National Grid Natural England Network Rail NHS Kingston

North Kingston Forum Ofgem - London Surrey County Council Historic England Highways England Transport for London Thames Water

Businesses

Adams and Adams Ltd Adrienne Hill Ltd

AK II Property Investments Limited

Alderwick James and Co Allen Pyke Associates Aquilon Global Invest Ltd

Arrow Plastics Ltd Aviva Investors Barton Willmore

Barwell Court Farm Management Co. Ltd

Bell Cornwell Partnership Bentall Centre Management

Bentalls

Berkeley Group

BMR Boots

British Home Stores

British Land C/o: DTZ

Canadian Portland

Carluccios Carter Bells LLP CBI (London Region) Chelsea Building Society

Cherwell (3-5 Penrhyn Road) Ltd Chessington World of Adventures Resort

Chris Thomas Ltd.

Diocesan Board of Finance DTA Computer Systems

Ease & Co Edward Jones Ltd Jones Lang LaSalle Kidd Adam Ltd Kingston First Kingston Informer

Kingston Innovation Centre

Kingston Jobcentre

Kingston Market Traders Association

Kingston Plaza LLP Kingston Tour Guides Lakeside Estates Ltd

LIDL UK Lloyds TSB

London and Provincial Accommodation Limited

Longford Securities and Equities Limited

Marks & Spencer McDonalds Nova Distribution

O'Neils (Mitchell and Butlers)

Old London Road Traders Association

Osiers Court Properties Ltd

Palmers Solicitors Parrs Boat Hire

Pearson Maddin Solicitors

Planware Ltd

Prim Vintage Fashion

Pryzm Radio Jackie

Riverside Vegetaria Ltd

Roofwise Ltd

Sainsbury's Supermarkets

Egmont UK

Enstar Capital

Federation of Small Businesses Four Communications Group PLC

Fusion Arts

Gerald Cullfiord Ltd Goldcrest Land Hammersons Hermes Hotel

Howdens Joinery Co. Indigo Planning Insight Services

Jackson-Scott Associates LTD

John Lewis

John Sharkey and Co.

SAV Group

Simone Kay Stained Glass

SNP Associates Spires Sports Ltd

Spiritbond Kingston Road Ltd Spiritbond Student Housing Ltd

Spuds

SRIL Penrhyn Road Limited The Hippodrome Nightclub

The Rose Theatre
Tony Miller Systems Ltd
TP Bennett Architects
Turk Launches Ltd

University Superannuation Scheme (USS)

Watkins Jones and Son Ltd

West & Partners Wilkinson Stores

Community Groups

Freepost Equality Advisory Support Service

Kaleidoscope

Kingston Advocacy Group Kingston Carers Network Kingston Citizens Advice

Kingston Citizens Advice Bureau

London Forum of Amenity and Civic Societies

Royal British Legion Institute

Disability Groups

Anchor Trust

Crescent Resource Centre Disability Equality Group

HFT

Home Farm Trust

Kingston Association for the Blind

Parkinson's UK

People with Learning Disabilities Partnership Board

Positive Action for Multiple Sclerosis Scope (N E Surrey) Geneva Road

Talking Newspaper
The Fircroft Trust

Education

Alexandra Infant School

Bedelsford School

Buckland Infant and Nursery

Burlington Junior School

Chessington Community College

Chessington Community College

Christ Church Infants' School Christ Church Junior School

Christ Church New Malden C of E Primary

Christ Church Primary School

Coombe Boys School Coombe Girls School

Coombe Hill Infant and Junior School

Corpus Christi Primary School

Dysart School

Ellingham Primary School

Euphrates Education Foundation (Arabic

School)

Fern Hill Primary School Green Lane School

Hindi Bal Bhawan

Holy Cross Preparatory School King Athelstan Primary School

Kingston College

Kingston Grammar School

Kingston Gurjarati School Kingston Tamil School

Kingston University

Knollmead Primary School

Latchmere Junior School Learn English at home

Lovelace Primary School

Malden Manor Primary

Malden Parochial Primary School

Maple Infants School

Nathaniel Lichfield & Partners

Our Lady Immaculate Primary School

Princes Trust- Merton College

Richard Challoner School

Robin Hood Primary School

Roehampton University

Shrewsbury House School

Southborough High School

Southborough High School

St Agatha's Catholic Primary School

St Andrews and St Marks C of E Junior School

St Joseph's RC Primary School

St Luke's Primary School

St Philip's School

St. Andrews & St. Marks C of E Junior School

St. Johns C of E Primary School

St. Mary's Primary School

St. Matthew's Primary School

St. Paul's C of E Junior School

St. Paul's C of E Primary School

The Hollyfield School and Centre for Continuing

Education

The Holy Cross School

The Mount Primary School

Tiffin Boys School

Tiffin Girls School

Tiffin School

Tolworth Girls School

Tolworth Infants and Nursery School

Tolworth School

Ethnic Groups

Equality and Human Rights Commission

Irish Traveller Movement in Britain

Kingston Asian Arts Forum

Kingston Chinese Association

Kingston Muslim Women's Association

Kingston Racial Equality Council

Kingston Ulster Society

Kingston, Richmond and Surrey African Positive

Outlook

London Gypsy and Traveller Unit

Milaap Centre

National Federation of Gypsy Liaison Groups

Refugee action Kingston

Royal Borough of Kingston upon Thames

Sarvoday Hindu Association

The Gypsy Council

Health

ASCA (Addiction Support and Care)

Canbury Medical Centre

Health and Safety Executive

HUDU

Kingston & District Welcare Association

Mental Health Partnership Board

NHS London Healthy Urban Development Unit

Public Health Directorate

South West London and St George's Mental Health

NHS Trust

Heritage

Conservation Area Advisory Committee Coombe Wood Conservation Area Committee Friends of Kingston Museum & Heritage Service Garden History Society

Historic Royal Palaces
Kingston Society

Kingston Town Neighbourhood CAAC

Kingston upon Thames Archaeological Society Malden & Coombe Conservation Area Advisory Committee

MLA London

Museum of London Archaeology Department Surbiton Conservation Area Advisory Committee Surbiton Conservation Area Advisory Committee

Thames Heritage Trust

Housing

A2 Housing Group

Ability Housing Association

Affinity Sutton

Appley Properties Limited

Bridger Bell

Crown Simmonds Housing Fairview New Homes Ltd

Family Mosaic Housing Association

Gleeson

Hanover Housing Association

Hestia Housing (Kingston Womens Centre)

Horizon Housing Group Inquilab Housing Association

Kingston Churches Housing Association Kingston upon Thames United Charities Moat Housing Society

Molior London Origin Housing

Paragon Community Housing Group PML Building Services Limited Shepherds Bush Housing Group

St George West London Stonewater Homes

Teachers' Housing Association Terry Hill Design and build

Thames Valley Housing Association Town and Country Housing Group Wandle Housing Association

YMCA

Infrastructure

ΕE

EMF Enquires

London Fire and Emergency Planning Authority

London Fire Brigade

Thames Water

Three

UK Power Networks

Leisure

AFC Wimbledon

AFC Wimbledon

Campaign for Real Ale

CAMRA - Kingston & Leatherhead Branch

Chessington Young Mums Group

Kingston Arts Council

Kingston Centre for Independent Living

Kingston Debating Society

Kingston Museum
Kingston Theatre
Kingston Tour Guides
Leatherhead Golf Club Ltd
Malden Camera Club

Malden Wanderers Cricket Club

Minima Yacht Club

Natural History Museum

New Malden Tennis, Squash and Badminton Club

Places for People

PRO-ACTIVE South London River Thames Boat Project

Rotunda

Saheli (Asian Womens Group)

Scout Association Surbiton Croquet Club Thames Sailing Club

The Lawn Tennis Association

The Theatres Trust Turk Launches Ltd

Older people

Age UK Richmond upon Thames Kingston Pensioner Forum

Kingston Pensioners Forum

Older Peoples Partnership Board Staywell

Planning Interest

Affinity Global Real Estate Arnold Gilpin Associates Itd Assent Environmental Planning

Barton Willmore

Bell Fischer Landscape Architects

Bonsors

Boyer Planning London Broadway Malyan

C/o Hammerson PLC, Montagu Evans LLP

Canadian and Portland Estates Ltd.

Capitalise Assets LLP Carter Jonas LLP Cattaneo Commercial

CBRE

CgMs Consulting Chapman Lily Planning Chase & Partners Chessington Nurseries

Cluttons LLP

Coal Pension Properties

Colliers CRE

Colliers International

Cunnane Town Planning LLP
Cushman and Wakefield
Dalton Warner Davis LLP
David A Lewis Associates
David Lock Associates Ltd

Davis Planning

Deloitte

General Partner Limited

Deloitte LLP

Deloitte Real Estate

Deloitte Real Estate C/O Eden Walk GP Ltd

Denton Wilde Sapte Design Council Designature DevPlan

Dewar Hogan Solicitors DLP (Planning) Ltd

dp9

DPDS Consulting Group Drivas Jonas Deloitte

Entec, Environmental and Engineering

Consultancy ESA Ltd.

Evans Roden Myzen

Farrer & Co

Nathaniel Lichfield & Partners

Nicholas Taylor Associates on behalf of John Lewis

Paul Dickinson and Associates

PB

Peacock and Smith Ltd

Pegasus Group

PlanInfo

Planning Mineral Products Association Ltd.

Planning Potential Planware Ltd

PPML Consulting Ltd Premier Inn Tolworth Proper Decision LTD

Quadrant Town Planning Ltd

Quod

Quod Planning Rapleys LLP

Reside Developments Ltd Robin Bretherick Associates

RPS Planning

RPS Planning on behalf of Costco Wholesale UK Ltd

Savills

Savills C/O Crest Nicholson Savills Commercial Ltd

SLR

Smith Jenkins

Solum Spiritbond

SSA Planning Limited St George West London Ltd

St James Group Ltd Stanley Hicks Ltd Surrey County Council

Taylor Wimpey Strategic Land

Terence O'Rourke Tesni Properties Limited Tetlow King Planning

TFL Planning
The Crown Estate

THE JTS PARTNERSHIP LLP The Milton Group Limited The Planning Inspectorate

The Theatres Trust Thomas Eggar LLP

Thorncliffe TPAC Ltd.

Firstplan

Fusion Online Ltd

G R Planning Consultancy Ltd

GL Hearn Limited

Gladman Developments

Greater London Authority

Hammerson plc Harper Planning

Heaton Planning Ltd

Hemingford Properties

Hepher Grincell

Her Majesty's Court Service

HTA Design LLP Iceni Projects Limited Indigo Planning Ltd

Jones Lang LaSalle

Kennet Properties Ltd.

Knight Frank

Lancashire Digital Technology Centre

Levvel Ltd

Troy Planning + Design

Turlev

Turley Associates

Turley Associates on behalf of Sainsbury's

Union of Kingston Students

Lichfields Lidl - Tolworth

London Assembly

Longmoore Regeneration Limited Malcolm Scott Consultants Ltd Marcus Beale Architects

Martin Campbell Commercial Metropolis Planning and Design Mineral Products Association

Ministry of Defence - Defence Infrastructure MoD - DIO Safety Environment & Engineering

Vanderbilt Homes Waind Gohil Architects

Walker Morris Warner Estates

Wexham Homes Limited

White and Sons Planning Consultants

Political

Kingston and Surbiton Conservatives Kingston and Surbiton Constituency Labour Party Kingston Borough Liberal Democrats

Religious Groups

United Reformed Church

African Families Support Services Ahmadiya Muslim Association Surbiton

All Saints Church

Anglican Diocese of Southwark

Church Commissioners

Churches Together in Malden Everyday Church Kingston First Church of Scientist

Institute of Tamil Culture Islamic Resource Centre

Kingston and Surbiton District Synagogue

Kingston Baha'is

Kingston Chinese Association Kingston Liberal Synagogue Kingston Muslim Association

Kingston Quakers

Kingston, Surbiton and District Synagogue

New Malden Methodist Church St Catherine of Siena RC Church Surbiton Community Church

The Korean Church
United Reformed Church

Residents Associations

1-14 Marlborough Gardens Residents

Association

19 Langley Avenue

Alexandra Neighbours Association

Alpha Road Estate Residents Association Ancaster Crescent Residents' Association

Ash Tree Close Residents Association

Avenue Road Residents Association (ARRA)

Kingston Vale Residents Association Knights Park Residents Association

Korean Residents' Society

Lancaster Close Residents Association

Lower Kings Road Residents
Maeldune Residents Association

Malden & Coombe Residents Association Malden Manor Residents Association

Barnsbury Crescent Residents Association Beauclere House Surbiton Management Ltd Blenheim Gardens Residents Association (BGRA)

BRaG Residents Association

Brockley Court (Surbiton) Residents Association I td

Brook Road Residents Association

Cambridge Gardens Residents Association (TA)

Cambridge Road Community Association

Cambridge Road Estate Residents Association

Cambridge Road Estates Community Group

Canbury Court Residents Association

CARA

Chantry Area RA

Charter Quay Residents Association

Chessington Court Residents Association

Chessington District Residents Association

Chessington Hall Residents Association.

Chessington R.A

Claremont House

Clarence Street/ London House Itd Residents

Association

Coombe Park Residents Association

Coombe Ridings Residents Association

Coombe Roads Association

Coombe Wood Conservation Area

Crofts Residents Association

Cumberland House Residents Association

Dengrove Residents Association

Dysart Avenue Residents Association

Eaton Drive Householders Association

Elgar Avenue Residents Association

Ellerton and Bond Road Residents' Association

Fairfield South (Kingston) Management

Company Limited

Fassett Road Residents Association

Federation of Kingston Residents

Federation of RBK Residents Associations

Gateways Residents Association

Glenbuck Studios Residents Association

Gloucester Court Residents Association

Groves Association

Hatfield House Residents Association Ltd

Hawks Road Residents Association

Herne Road Residents Association

Hightrees Residents Association

Hillside Court Residents Association

Hogsmill Valley Residents Association

Homington Court Residents Association

Hook Rise South Residents Association

Horslev Square Residents Co Ltd

Kingsnypmton Park Estate Residents

Association

Kingston Residents' Alliance

Kingston Riverside Residents Association

Kingston Society

Malden Rushett Residents Association

Maple Road Residents Association

Marlowe House Residents Association

McDonald House Residents Association

Melbourne Court (Surbiton) Residents Association

Mill Street Residents Association

Knights Park Residents Association

Korean Residents' Society

Lancaster Close Residents Association

Lower Kings Road Residents

Maeldune Residents Association

Motspur Park Residents Association

New Malden (Beverley Ward) Resident's Association

Newborough Green Residents' Association

Norbiton Village Residents' Association

OADRA

Old Kingston Road Residents Association

One Norbiton

Palmerston Court (Surbiton) No 2 Residents

Association Limited

Penners Gardens Residents Association

Pennington Lodge Residents Association

Queens Road Residents Association

Ravensview Court Residents Association

River Court Residents Association

Rivermead (Surbiton) Residents Association Ltd

Riverside Residents Association

Royal Quarter Residents Association

SCARA

Scarriff Court Residents Association

School Lane Residents Association

Shane Court Resident Association

South Hogsmill Valley Residents Association

Southborough Residents Association

Southwood Drive Residents' Association

Spring Grove Residents Association

St Mathews Residents Association

Sunray and Egmont Residents Association (SERA)

Surbiton Central Area Residents Association

Surbiton Court Residents Association Limited (Flats 1-69)

Surbiton Road Residents Association

The Alexandra Neighbours Association

The Grange Residents Association

Tithe Barn Close Residents Association

Tolworth South Residents Association

Tudor Residents (Kingston) Ltd

Victoria Avenue Residents Association

Victoria, Albert & Church Road Residents Association

Wessex Close Home Owners Association

Westergate House Residents Association

Windsor Court Residents Association

Wolverton Ave Residents Association

Kingston Vale Residents Association	
Transport	
Civil Aviation Authority Freight Transport Association- London and South East Region Go-Ahead London Greater London Motorcycle Action Group Kingston Cycling Campaign Living Streets London Cyclists	Office of Rail Regulation RATP Dev London Richmond and Kingston Accessible Transport Road Haulage Association Ltd Scotia Gas Networks South London Partnership South West Trains Sustrans
Utilities	
BT E.ON Energy Health and Safety Executive London Ambulance Service	London Fire Brigade Police and Community Working Group Utility Distribution Networks Ltd.
Voluntary	
Kingston Voluntary Action	The London Community Foundation
Young People	
Parents Forum	Youth Advisory Council

Submitted representations

In addition to the 104 contributors to the online survey, a further 35 respondents emailed their representations to the local plan inbox and 2 people posted their responses.

The list below represents the consultees who submitted representations in response to the formal consultation for the Riverside SPD.

Specific Consultation Bodies

- Environment Agency
- Thames Water
- Surrey County Council
- London Borough of Richmond upon Thames
- North Kingston Forum

Boat User Groups

- Minima Yacht Club
- Teddington Watersports Centre on behalf of the Royal Canoe Club, Walbrook Rowing Club, The Skiff Club and Kingston Royals Dragon Boat Club.

- Thames Punting Club
- Thames Sailing Club
- Thames Water Utilities Ltd
- Small Boat Club
- The Skiff Club

Businesses and Landowners

- Kingston First
- John Lewis Partnership (JLP)
- Fenwick Limited
- Theatres Trust
- Keyway Estates Ltd

Residential Associations and other groups

- Canbury and Riverside Association (CARA)
- Kingston Upon Thames Society
- Kingston Cycling Campaign

Appendix 2 - Online Survey and Quantitative Analysis of Survey Results

The results below sets out the online survey responses only. This accounts for 104 responses of all 141 responses received.

Content of online survey

• Q1: Please tell us to what extent you agree with our vision for the Riverside?

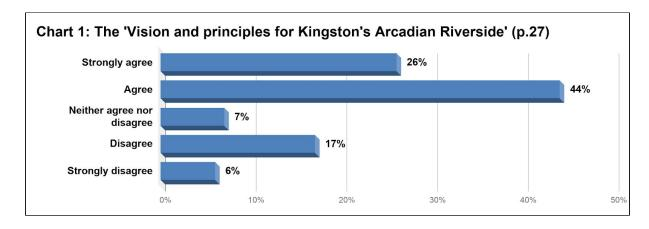
Main findings from online survey

Kingston's Arcadian Riverside

Q1: Please tell us to what extent you agree with our vision for the Riverside?

The 'Vision and principles for Kingston's Arcadian Riverside' (p.27):

- 70% of respondents either strongly agreed/agreed with the vision set out in the SPD.
- 23% either disagreed/strongly disagreed.



Q2: Any other comments.

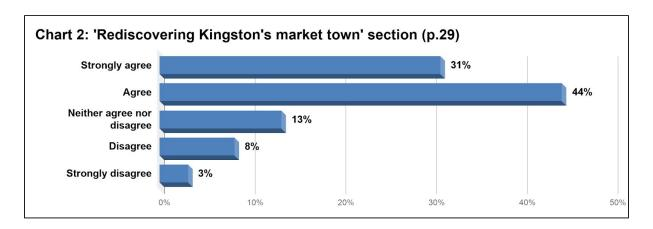
A summary of comments is contained within Appendix 3.

Vision and Themes

Q3: Please tell us to what extent you agree with the below sections of chapter 4.0 (vision and themes) of the supplementary planning document.

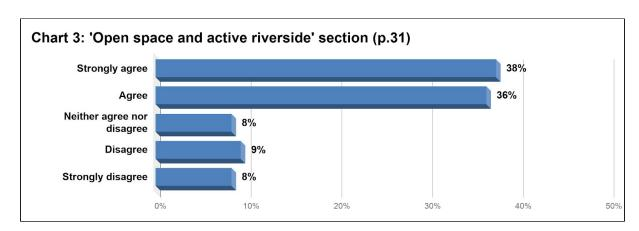
'Rediscovering Kingston's market town' section (p.29):

- 75% of respondents either strongly agreed/agreed with the vision for rediscovering Kingston market town.
- 11% of respondents however either disagreed/strongly disagreed with proposals.



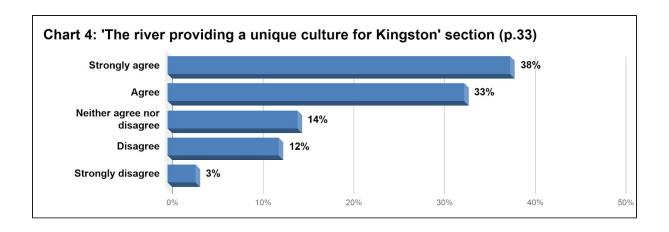
Open Space and Active Riverside (p.31):

- 74% of respondents either strongly agreed/agreed with the proposals for open space and and an active riverside.
- 17% who either strongly disagreed/disagreed with proposals.



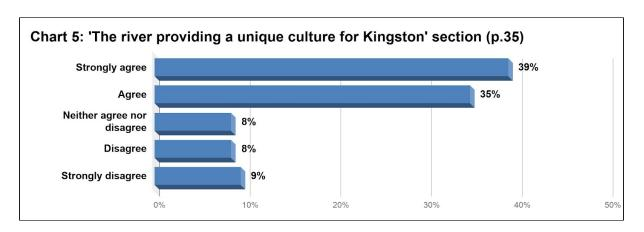
The river providing a unique culture for Kingston section (p.33):

- 71% of respondents either strongly agreed/agreed with the section on creating a unique culture for Kingston.
- 15% who either strongly disagreed/disagreed with proposals.



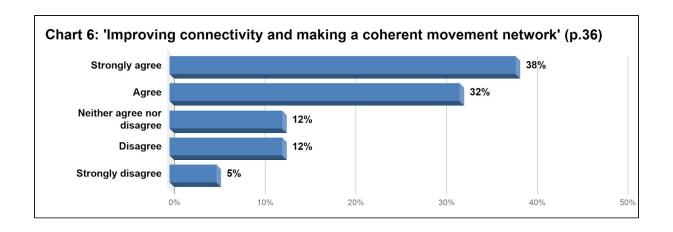
'Making Space for water and biodiversity' section (p.35):

- 74% of respondents either strongly agreed/agreed with the section on making space for water and biodiversity.
- 17% who either strongly disagreed/disagreed with proposals.



'Improving connectivity and making a coherent movement network' (p.36):

- 70% of respondents either strongly agreed/agreed with proposals for improving connectivity.
- 17% who either strongly disagreed/disagreed with proposals.



Q4: Any other comments?

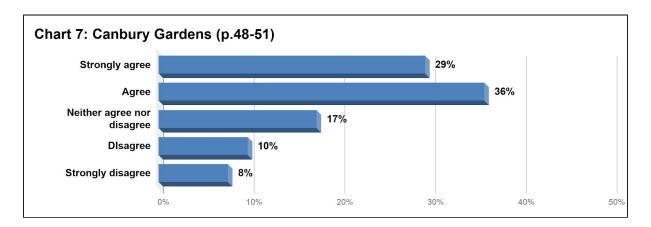
A summary of comments is contained within Appendix 3.

Character of the Riverside

Q5: Please tell us to what extent you agree with the below sections of chapter 5.0 (character of the riverside) of the supplementary planning document

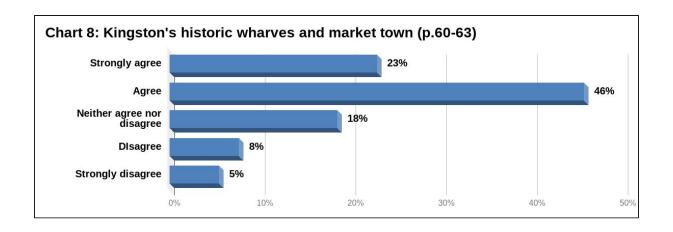
Canbury Gardens (p.48-51):

- 65% of respondents either strongly agreed/agreed with proposals
- 18% either strongly disagreed/disagreed with proposals.



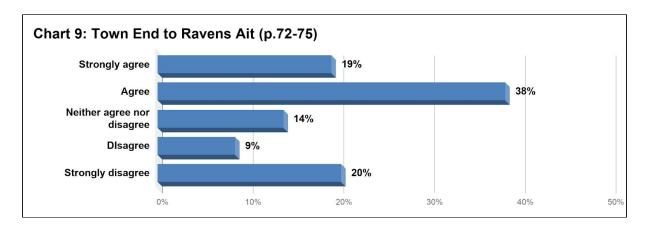
Kingston's historic wharves and market town (p.60-63):

- 69% of respondents either strongly agreed/agreed with proposals
- 13% either strongly disagreed/disagreed with proposals.



Town End to Ravens Ait (p.72-75):

- 57% of respondents either strongly agreed/agreed with proposals.
- 29% who either strongly disagreed/disagreed with proposals.



Q6: Any other comments?

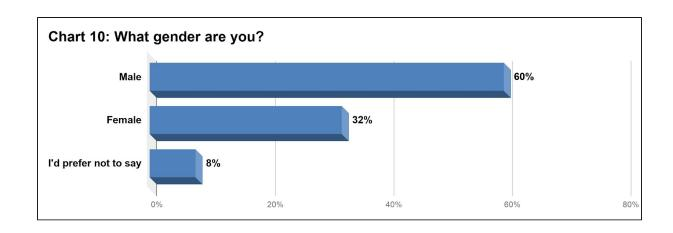
A summary of comments is contained within Appendix 3.

Profile of respondents

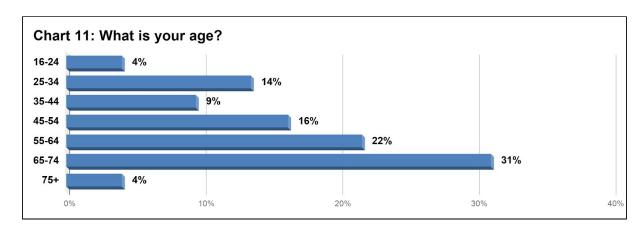
The survey asked a number of standard demographic questions. This is for equalities monitoring and to check how representative the respondent profile is when compared with that of the borough as a whole.

Q7: What gender are you?

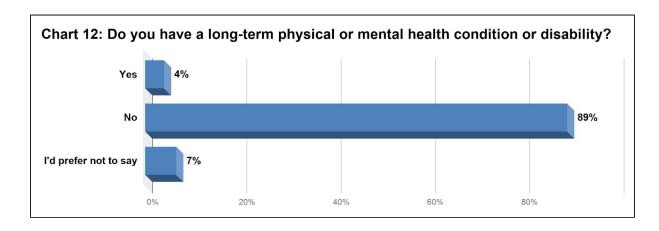
Of the 77 respondents who completed this question, 60% were male and 32% were female.



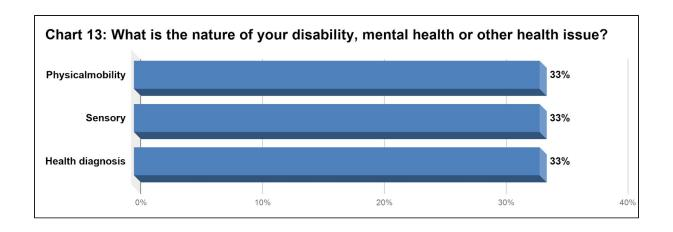
Q8: What is your age?



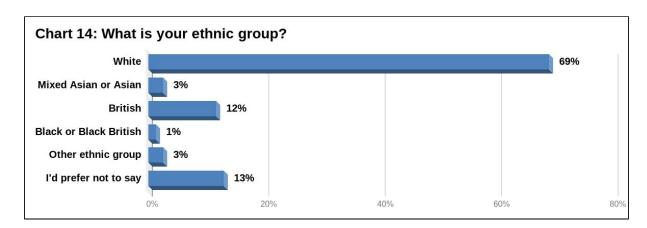
Q9: Do you have a long term physical or mental health condition or disability?



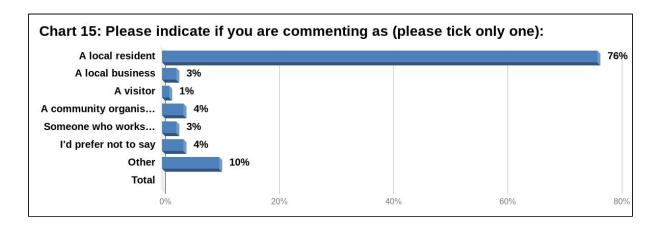
Q10: What is the nature of your disability, mental health or other health issue?



Q11: What is your ethnic group?



Q12: Please indicate if you are commenting as (please tick only one):



Appendix 3 - Proposed changes to the Riverside SPD

The table below sets out all amendments to the Riverside SPD in response to comments from officers and consultation.

	D	Dana suank/		Reason for		
Ref. no	Page number of Draft SPD	Paragraph/ Location	Commentary	changes (if any)	Identified by	RBK response
	1 27-36		Different Icons used.	Wrongly aligned	Officers	Icons updated
			Figure wrongly located east-west route through the privately			
	2	Fig 47	managed May Bate Ave estate.	Wrongly located Wrongly	Resident/Portal	East west route from Sury Basin to Canbury Gardens realigned O2: text updated with removal of "e.g. an additional site to host the
	3 p43	Fig 35	Text wrongly identified location.	identified.	Resident	regatta"
	4 p43	Fig 35	Missing landing stage to rowing and sailing clubs.	Missing information	Resident	Update figure to reflect location of landing stages.
		-				The route of any future cycle infrastructure will be considered in line with the principles of the Riverside Public Realm SPD, and will
	500	O seller e		NO OLIANOE	On any the standard	be subject to further investigation and community consultation to
	5 p86	Cycling	Consider wording of missing cycle link "along the river".	NO CHANGE Missing	Consultee/resident	ensure it/they are appropriately located and designed.
	6 p53	Fig 49	Fenwick"s and other sites are in private ownership	information	Consultee	Update figure 49 1.5.2. "The character of the Riverside is explored in more detail in
						Chapter 5.0 which identifies a vision and design principles for each
						character area, based on a detailed review of existing issues and opportunities. Delivery mechanisms and sources might include
	7 p9	1.5.2	Clarify wording of funding opportunities (inc. CIL 123)	Clarify wording	Consultee	using Section 106 or Community Infrastructure Levy funding." The majority of the riverside area is defined as a conservation
						area, and is host to a significant number of listed buildings of all types, due to their architectural and historic interest. Change text:
						"Principle 4. Exceptional design standards for new buildings and public realm will be required. Changes should conserve and
						enhance the quality of the built and natural environment as identified through the designated heritage status of the area, the
			The CDD should instifut how the requirement for "exceptional			architectural quality of its buildings, the riverfront as part of the
	8 p29	Principle 4	The SPD should justify how the requirement for "exceptional design" is justified	Clarify wording	Consultee	Arcadian Thames and important strategic and local views to and from the study area."
						The aim of housing the Gloriana in the Borough remains an aspiration and would be beneficial for the borough, complementing
						the themes of the SPD to open up the riverside to diverse activities, supporting the cultural and tourist offer for the town, and
	9 p.32, 61	434 Proposals	There is a lack of clarity on the Council"s position with regard to mooring of the barge Gloriana.	NO CHANGE	Consultee	celebrating the borough"s heritage. However, as this aspiration remains unfunded, it is a longer-term ambition.
	- p.02, 01	1 10000013		0.1711101		The river Thames" status as a SMINC and SINC is identified in
1	0 p.84	Appendix B	Clarify the definition and role of the Thames as an area of nature conservation.	NO CHANGE	Consultee (EA)	appendix B where there is a fuller discussion of the designated nature conservation sites in and adjoining the SPD area.
1	1 p.9	1.6.1	Remove reference to Design Guide.	Clarify wording	Officers	Delete para.1.6.1
1	2 p.82	Land use designations"	Update text to reflect planning history.	Clarify wording	Consultee	Delete: "Improvements to the Barge Dock P17c have not been implemented"
			The SPD should not be used to assess forms of development other than public realm			Noted, however the public realm and other forms of development are interrelated, and cannot be considered separately. As such it is
						envisaged that this SPD could be used to inform and guide other types of development as they relate to the success, or otherwise,
1	3	General		NO CHANGE	Consultee (Kingston First)	of the Riverside and the public realm.
1	4 Whole Doc	General	Confusion between Riverside Public Realm SPD and Riverside SPD.	Clarify wording	Consultee (Kingston First)	Updated reference 1.1.1. Add: "Is it known as the Riverside Public Realm SPD (or Riverside SPD for short)."
			The SPD, by not making reference to the emerging Local Plan, fails to most accurately represent the current and emerging		Officers/Consultee	Add text with regard to emerging Local Plan. Add: "The Council will be preparing a new Local Plan"
1	5 p.13	2.5.1	policy position.	Clarify wording	(Kingston First)	
		0.4.4.0.4.0	NAME OF TAXABLE PARTY.	01 16 11	0.00	Add text with regard to revised and reissued NPPF. [replicate paras 7 and 8. The core planning principles no longer exist. Maybe
1	6 p.10	2.1.1-2.1.2	Update reference to NPPF (July 2018) Clarify wording on how greenspace can be incorporated into	Clarify wording	Officer	use text from paras 91-100?. Para 124 as well?] Town Centre Proposals contains high-level and detailed proposals
1	7 p.60-62		Historic Wharves	NO CHANGE	Consultee (Kingston First)	on integration of green space in the town centre.
		Fig 47 &				
	0 = 51 00 75	Fig 69 &	Ensure alignment of proposed cycle parking provision with	Missing	Officers	Bike Parking locations updated in line with the findings of the Cycle
1	8 p.51, 63, 75	Fig 90	other Council initiatives. Suggested additional theme of "() riverside developments	information	Officers	Parking Survey. Noted, the impact of "erosion" of the river is addressed, in different
			should not encroach on (or erode(?)) the river"			aspects under themes "Open Space and Active riverside", "the river providing a unique culture for Kingston" and "making space
						for water and biodiversity". The SPD sets out that the river is a resource with many diverse and often competing roles. The
1	9 p.27	4.0		NO CHANGE	Consultee	potential impacts and benefits of proposals will need to be considered (regardless of the applicant).
	0 0.21	4.0		TO OTHER	Consume	Noted, however the focus of the Kingston Riverside Public Realm
						SPD falls upon public realm and open space. While it is acknowledged that the success of open spaces and other forms of
			Heights assessment should be undertaken to provide further			(built) development are interrelated, and cannot be considered separately it is envisaged that the SPD should be used guide
2	0	General	clarity on the heights of the buildings that are deemed to be appropriate at the river frontage.	NO CHANGE	Consultee (LBRuT)	rather to curtail other types of development as they relate to the success, or otherwise, of the Riverside.
			Concern there is a conflict between the aspiration of the different themes. Identify that "appropriate balance" is needed			Noted, strengthen wording: (pp.27. 4.0.5) "Where there is potential conflict between the aims of these principles, appropriate balance
2	1 p.27	4.0.5	in developing and considering proposals.	Clarify wording	Consultee (LBRuT)	should be struck"
2	2	General	Legibility of figures affect the clarity of the doc	Update formatting	Consultee (LBRuT)	Noted. Document format and layout to be investigated, to improve clarity.
2	3 p.23	Fig 16	SPD should document clubs and river users on the Richmond side, to give a fuller picture of river use.	Update information	Consultee (LBRuT)	Flg 16. Information on river users outside the SPD area to be updated and included in line with information supplied.
	o p.20	1 19 10	orac, to give a failer picture of inter dee.	momaton	Consulto (EBITAT)	Text revised to reduce opposition statement re: Richmond and
						Kingston"s current roles. Proposed text: "Hampton Court, Kew and Richmond Park, were developed as formal landscapes with
						specific functions. Kingston's Riverside has evolved organically over recent decades from a place of industry and private
2	4 p.27	4.0.1	Text is oppositional and divisive.	Clarify wording	Consultee (LBRuT)	ownership to a vibrant, public space for the town's people to enjoy."
					. ,	Noted, no change. Interpretation materials relates to methods and tools used to reveal historic or other interest which is not readily
						appreciated, including notice boards or artistic installations. This is
_	F = 20	4.2.4	Datte define what we want to the	NO OLIVIOT		picked up in para 4.3.4 and further included in 5.6 "Kingston"s Historic Wharves & Market Town proposals". The detail as to how
2	5 p.32	4.3.4	Better define what we mean by "new interpretation materials"	NO CHANGE	First)	this is taken forward is not the scope of this SPD. Noted. Text change add: "to be located outside of the riverside
		4.3.5	Greater clarity and support statements elsewhere in the SPD.			area, taking advantage of facilities across the town."
2	6 p.32	4.5.3	namely para 4.5.3 which seeks to manage the impacts of such activities.	Clarify wording	Consultee (LBRuT)	"Increased leisure use or events on the riverside must consider the impact on adjacent residential areas, and the river itself"
2	V P.VL	1.0.0	Greater clarity and support statements elsewhere in the SPD,	Jianiy Wording	Sometime (EDITAL)	
2	7 p.36	4.5.3	namely para 4.5.3 which seeks to manage the impacts of such activities.	clarify wording	Consultee (LBRuT)	Noted. Text changed add, "actively managed in the Riverside to minimise negative impacts, to rebalance"

Ref. no			Paragraph/ Location		Reason for changes (if any)	Identified by	RBK response
							Text changed "that potential facilities for commercial leisure cruises or for high-quality space for visitor mooring should only be considered in locations where they do not harm the character, openness and views of the river (by virtue or design); they do not interfere with the existing recreational use of the river, riverside or
	28 p.32		4.3.5	Greater clarity and link Movement/connectivity with wider themes.	clarify wording	Consultee (LBRuT)	with river navigation; and that their development provides a benefit to the wider community."
	29 p.37 30 p.36		4.5	Greater clarity and link Movement/connectivity with wider themes. Para. should be titled 4.5, not 4.4	clarify wording Wrongly titled.	Consultee (LBRuT) Consultee (LBRuT)	Add "and to the western bank" Update text
	31 p.38		5.0.2.3	Should be titled "Town End to Ravens Ait" not "Queens Promenade"	Wrongly titled.	Consultee (LBRuT)	Update text
	·			Strengthen wording with regard to further large buildings in the			Noted . No action. The focus of the SPD is on public realm. While the relationship of buildings to public realm is critical to the success of both, the SPD does not seek to give guidance on these aspect
	32 p.44			Riverside SPD area. Concern about the detailed impact of extending mooring at	NO CHANGE	Consultee (LBRuT)	of built development beyond their demonstrable impact.
	33 p65			Canbury Gardens, and their impact in light of LBRuT policy L19		Consultee (LBRuT)	Noted Noted, the proposed green link between the river and the station is
	34 p.47		01	O1 should read "GoCycle improvements."	NO CHANGE	Consultee (LBRuT)	only partly delivered by the Go Cycle programme. Text changed: "Any building must be of high-quality
	35 p.47			Strengthen wording with regard to character and quality of proposed buildings in the riverside area.	Clarify wording	Consultee (LBRuT)	and reflect the scale and character of local boathouse architecture".
	36 p.52			Ensure clarity through continuity of reference to relevant K+20 policy position.	Clarify wording	Consultee (LBRuT)	add "significant impact on the character of the area and must be in line with K+20 Policy K9 and K10"
	37 p.82		Appendix B	Further important views are not referenced within the SPD.	Clarify wording	Consultee (LBRuT)	Views: Policy K9 of the K+20 Kingston AAP identifies and safeguards (the following) views and panorama within the town centre. "Add: "The Views Study" (2018) notes a number of important and highly important views to, from and along the riverside, on both the east and west banks. Views are both static and kinetic, point to point and panoramic."
	38 p.67/72			Greater clarity over the use of paths/choice at Town End is needed to stop conflict of uses along Ports Road.	Clarify wording	Resident	Add; "W4. Confusion for pedestrians heading south and access to lower paths to avoid conflict with dedicated cycle lane"
	39 p.46			Image(s) within the SPD contain apparent mooring violation, without this being referenced.	Update image	Resident	Update image Fig.41
	40 p.29		_	SPD fails to mention the competitiveness and strengthen KTC offer and independent traders	Clarify wording	Portal	The public realm SPD seeks to support the operation of the town centre, including "the diverse retail offer of the town."
	41 p.30			Promote additional slipways along the length of the thames	NO CHANGE	Portal	The SPD does not seek to promote additional slipways, but support use and access to existing slipways.
							Identifying sites for housing is not within the scope of the Public Realm SPD.
	42 p.32			Opportunity for more housing in the riverside area	NO CHANGE	Portal	4.4.1 "() biodiversity along the length of the riverside, including
	43 p.34, 3		4.4.1 & Principle 4	Take opportunity to increase "native" biodiversity along the length of the riverside.	Clarify wording	Portal	within the green spaces of()" & Principle 4 (bullet 2) "Create habitats for native species, and"
	45 p.54, 5	33		Making Space for water must include; planned active water	Clarity Wording	1 Ortal	
	44 p.35			management, and support the use of permeable paving/materials to reduce surface runoff	Clarify wording	Portal	Add: "Principle 5: Support measures to manage excess water including the use of attenuation and permeable paving."
	45 p.71-2		Fig.90 & 5.9	Support for accessible access between the two banks (east and west) from Queens Promenade to Home Park (and/or Ravens ait)	Clarify wording	Portal	Strengthen text with regard to accessibility of any proposed connection between Ravens Ait and adjoining banks. Fig.90 Add "accessible" & 5.9 add "accessible"
	46 p.32		4.3.3	The SPD must consider how the riverside area operates outside of summer season.	Clarify wording	Portal	Strengthen text with regard to the use of the riverside at different times of day/week/year. Add 4.3.3 "() exploited. However, the to fulfil its potential the riverside must function all year round and at different times of the day/week."
	47		General	The SPD privileges pedestrians and cycles over cars	NO CHANGE	Portal	One of the primary aims of the SPD is to reclaim the riverside for pedestrians and other cyclists for movement and enjoyment.
			Connectivity and movement				This principle is already identified within the SPD (pp.37).
	48 p.37, 5		Connectivity	Cycle links north South important (inc. beside JLP)	NO CHANGE	Portal	Strengthen wording of proposals (pp.61)
	49 p.37		and movement network 5.1.8	Provide a minimum width along the riverside (2.4m) inc. for pushchairs/wheelchairs Cycling in Canbury Gardens should be limited to those paths	NO CHANGE	Portal	The detailed design of spaces and projects should be designed to meet the most appropriate design standards at that time. Remove reference to "all paths" to "selected paths". Para. 5.1.8 &
	50 p.40, 4	18-49		where cycle connections are most useful. Differing opinions on the location of the bandstand within	Clarify wording	Portal	5.3 Noted. To be reviewed as part of any masterplan or detailed plan
	51 p.48-49	.9	5.3	Canbury Gardens Differing opinions on the value of increasing tree cover in	NO CHANGE	Portal	for the gardens
	52 p.48-49	.9		Canbury Gardens	NO CHANGE	Portal	Noted. To be reviewed as part of any masterplan or detailed plan for the gardens
	53 p.37			Differentiating between classes of cyclist is complex, and impossible to define. Therefore the use of terms such as "leisure cyclist" is confusing.	Clarify wording	Portal	Leisure" cyclist is not a useful definition, therefore remove the word leisure to ensure clarity. Principle 3 "Leisure Cyclists will only be encouraged to make use of the riverside walk where its is wide enough ()"
	F4 .=		Fig.35 &	Address Politically 2011 Control 2011	NO OLLUCE	Postal	The intrusive lighting from the tennis club is already address as both a weakness and addressed in the proposals for Canbury
	54 p.43, 4		Fig.35	Address light pollution in Canbury Gardens (tennis club)	NO CHANGE	Portal	Gardens.
	55 p.43&4	49	5.3	Consider the needs of dog owners/walkers and the role of Canbury Gardens	NO CHANGE	Portal	Noted. To be reviewed as part of any masterplan or detailed plan for the gardens
			&	Test reality of allowing areas of Canbury Gardens to flood, and investigate using space on the other side of the river to	NO OZITITE	Post de la constant d	Noted. To be reviewed as part of any masterplan or detailed plan
	56 p.43&4		5.3 Fig.27	accommodate flood waters too.	NO CHANGE	Portal	for the gardens Noted. Text in support of the Community Garden and food growing to be included in relevant sections of the SPD, as supported by draft London Plan Policy 8.8.1. Add: "Fig.27 update:, "S6; Community Garden and growing space",
				Incorporate Community Garden and the opportunity for			& O7 "Intensify planning for pollinating specie, at appropriate
	57 p.41, 4	43&49		productive growing in the landscape into commentary on Canbury Gardens	Clarify wording	Portal/Consultee	locations and work with Community Garden to increase productive use of gardens for growing"
	58 p.43&4		&	Consider detail on how biodiversity will be increased and the feasibility of proposals	NO CHANGE	Portal	Noted. To be reviewed as part of any masterplan or detailed plan for the gardens
	FO - 100			Differing opinions on the value of the formal/informal character	NO OLIVICE	Destal	Noted. To be reviewed as part of any masterplan or detailed plan
	59 p.43&4	49	5.3	of the Gardens	NO CHANGE	Portal	for the gardens

					Reason for		
Ref. no		Page number of Draft SPD	Paragraph/ Location	Commentary	changes (if any)	Identified by	RBK response
		5. 5. 4.10 5. 5	Fig.58	The frontage and lift/stair/underpass at John Lewis (including former nightclub) are unattractive and block movement from the		asimilea sy	pp.55 W2 "Poor connection north and to the south of Kingston Bridge ()", "W4 Current lack of activity on embankment river edge outside John Lewis and the former nightclub" & "W8 Poor connection east and west from Clarence Street to the Riverside". Pp.61 "Expand food and drink, cultual, leisure and heritage uses. Reactivate John Lewis riverside terrace, Turk"s landing building
	60	p.55&61	5.6	riverside up to Clarence Street.	Clarify wording	Portal	and the former nightclub under Kingston Bridge with active ()"
			Fig.68	Potential conflict between residents of the town centre and			Strengthened wording. Add: 5.5.9 "() public events. Additional activities should acknowledge and be responsive to the needs of town centre residents". Pp. 59 Threat "Potential conflict between commercial activity, leisure use and residents as well as residential/visitor moorings." Pp.61 "Intensify activity () permitted.
	61	p.56, 59, 61	5.6	events/activities which could lead to disturbance.	Clarify wording	Portal	Activity should acknowledge the needs of town centre residents."
			Fig.68				
	62	p.59	& 5.6	Vehicle access from High Street to Eagle Brewery Wharf is private property.	NO CHANGE	Portal	Noted.
		p.cc	0.0	Thames Side has a particular character that should not be			Add: O9 "Reinstate the historic industrial character of Thames
	63	p.55	Fig.58	ignored or lost.	Clarify wording	Portal	Side".
	64	p.48	5.3	Dock use at the Barge Dock must be retained (in line with requirements of K+20)	Clarify wording	Portal	Add: "Any building at the Barge Dock should reflect the scale and character of local boat house architecture. The building must support the leisure use of the Gardens (including potentially a cafe) associated with increased public access to and boat use of the adjacent inlet and the continued use of the dock, in line with the requirements of Policy P17."
	65	p.23, 32-3, 61,	Fig.79 & Fig.89 & 5.9	Differing opinions on the provision and control of moorings (charges and duration of stay). The primary concerns being (1) the impact of poorly managed moorings on the appearance of the riverside or (2) supporting the success of mooring by addressing the lack of provision of adequate facilities for mooring and leisure craft.	NO CHANGE	Portal/Consultee (Kingston Soc.)/LBRuT	Moorings add to the character and vibrancy on the riverside and town centre. Issues affecting the use of moorings can best be addressed through a dedicated moorings strategy, to address use and management issues. Para. 3.6.1 states that the London Plan, Core Strategy and K+20 AAO support the increased use of the river for recreational uses. The SPD is in line with these documents in supporting these activities.
	00	· -	3.0		OFFAIRGE	500. j. EDI (U I	It is the role of local communities to identify these assets and make
	00	n 60 74 70	Eig 90 9 5 0	Consider Ravens Ait and the scout/community use as a	NO CHANCE	Dron in	a formal application through the Council to have the asset
	66	p.69, 71, 73	Fig.89 & 5.9 4.2 &	Community Asset.	NO CHANGE	Drop-in	designated. 4.2 add " () localised character. With consideration given to the long term management and maintenance of public space to ensure its durability."
			Fig.79 &	Consider the management and maintenance of landscape			& Fig.79 Add "T2: The potential for lack on ongoing maintenance to
	67	p.31, 67	5.9	along Queen Prom (inc. benches/flower beds/railings)	Clarify wording	Portal	affect the quality of the riverside". 4.2 add "Public realm enhancements will improve the quality and safety of the environment ()".
			& Fig.79 &				& Fig.79 "W 4: Levels of lighting affect feelings of safety".
	68	p.31, 67, 72	5.9	Consider safety at night (inc. the use of low level lighting)	Clarify wording	Portal	5.9 NO CHANGE
	69	p.34,68-71, 73 and Appendix C	Exec. Summary	Differing opinions on the value of Seething Wells as a wildlife habitat. More info needed.	NO CHANGE	Portal	Noted. Further investigations into the exact nature and value of this habitat to be considered alongside any detailed proposals for the area, or adjoining sites. Noted. Reference in Appendix B to be made at the start of the
			&	Lack of clarity over the use of the term "Arcadian" in the			document. P.3 "Appendix B describes and explains Kingston"
	70	p.3, 27	4.0.3	Kingston context.	Clarify wording	Portal	position and role in the Arcadian landscape in greater detail."
	71		General	Ensure adequate provision of clean and accessible public toilets.	NO CHANGE	Portal	Noted. Addressed in Equalities Impact Assessment.
				Remove cars/parking from all riveredge spaces; Thames Side car park is a negative presence, cars in north Canbury Gardens and servicing on Thames Street are disruptive to the quality of			Support noted. This suggestion is already accommodated by the proposals for Canbury Gardens and Town Centre area proposals.
	72	p.48, 49, 55, 60	5.3	the space and all discourages cycling on these routes.	Clarify wording	Portal	pp.49 Northern Entrance Proposal: "on" - "of"
	72	p.72,74	5.9 & 5.9.1	Queens Promenade has a peaceful and relaxing character, which is distinct to the riverside in the town centre. Ensure this quality is not lost through promoting incompatible activity and	Clarify wording	Portal/Consultee (Kingston	Clarify wording of Para. 5.9.1 with regard to preserving the quality of Queens Promenade. "Queens Promenade offers a distinct environment from the activity of the town centre." "A series of new activities will provide interest along the route, <i>while complimenting the more restive character of this portion of the riverside</i> ".
	73	p.72,74	5.9	Concern about potential direct or indirect impacts on active river use, due to changes in landscape or riverbank, including	Clarify wording	Soc.)	Fig.89: "O1: Replant reed beds on island where conflict with river uses is minimised".
	74	p.71, 73	8. 5.9.1	the location of osier beds at Ravens Ait and the potential impact on width and safety of river use.	Clarify wording	Portal	5.9 "Replant traditional osier beds where conflict with river users is minimised"
	75	p.71, 73	Fig.89	A destination a already exists at the Southern end of Queens Promenade.	Clarify wording	Portal	O4 "Support the success and growth of a destination at the end of Queens Promenade"
			_	Concern over appropriate access and appreciation of Seething	, ,		O2: "Provide sensitive public interface with filter beds." Proposal: "Potential <i>hide or</i> viewpoint over Seething Wells habitat with visitor
	70	p.71, 73	Fig.89 Fig.79	Wells while not disrupting the habitat. Concern that planting of trees in the riverside area will impact	Clarify wording	Portal	interpretation" Noted. 5.9: add "Implement arboretum planting () with
	77	p.67, 71, 72	8 5.9	on wind (thereby negatively impacting on sailing), sunlight and views.	Clarify wording	Portal	consideration on impact on sailing" Clarify location "to be located between Portsmouth Road and the Promenade"
	78		General	Concern about misuse of proposed spaces, including use by skateboarders.	NO CHANGE	Portal	Noted. However, consideration needs to be given to ensure public areas can be enjoyed by everyone, including people who enjoy skateboarding.
			Character			Portal/Consultee (Kingston	Noted. Pp.4 (para2.) "Additional space will be created by the removal of non essential activities; relocation of activities which do not support or in other way have a direct connection with the
	79	p.3	Areas	Clarify the meaning of "nonessential activity"	Clarify wording	Soc.)	riverside"
	80	p.8	1.3.4	Commentary that the SPD lacks clarity on how proposals will be achieved.	NO CHANGE	Portal	1.3.4 sets out the the role of the SPD in supporting the delivery of projects. Fig.89 " Reveal the historic interest of the substation at Westfield
	_			Identify the historic interest of the electric substation at	0		Landing". The historic and architectural interest of the substation can be considered in a review of the Riverside South Conservation
	81	p.71	Fig.89 General	Westfield Landing. Concern the SPD will open the door to inappropriate development.	NO CHANGE	Portal	Area. Chapter one sets out how the SPD will sit alongside other planning documents, as part of a wider consideration for dealing with proposed developments. The Public Realm SPD does not identify development sites.
	-	. 0.1		Concerns about considerate construction in carrying out works in the public realm and their impact on residents and wider	Additional	D. d.l	Add: "4.4.7 Ecosystems are often susceptible to changes and disruption. Any works carried out in the riverside area need to ensure they are considerate to both local resident populations and
	83	p.34	4.4.7	riverside.	wording	Portal	wildlife." SPDs cannot be used to allocate sites for particular uses, this can only be done through the Local Plan. SPDs can however provide guidages on bow development on both public and private land.
	84		General	Commentary that the SPD makes proposals for private land, outside the ownership of the Council.	NO CHANGE	Portal	guidance on how development on both public and private land could be brought forward, and the principles by which such proposals would be assessed.

Ref. no	Page number of Draft SPD	Paragraph/ Location	Commentary	Reason for changes (if any)	Identified by	RBK response
	35 p.43, 48, 51	Fig.47	Potential conflict between fishing and riveruse should be acknowledged and avoided.	Clarify wording	Consultee	Noted. To be reviewed as part of any masterplan or detailed plan for the gardens. And add, Fig.47 "T1: Relationship between fishing, and vegetated edge and river users"; & 5.3 "Provision of fishing platforms at appropriate points along the riverbank, while avoiding conflict with river users"
	B6 p.32-33	4.3	SPD fails to identify the opportunities presented to work with a existing cultural institutions to support this ambition.	Clarify wording	Consultee	pp.33 Principle 2 Add: "riverside walk as a stage, working with existing institutions to encourage more cultural events on the river."
	37	General	Concern about the provision of water and wastewater infrastructure to support new development.	NO CHANGE	Consultee	Noted, however, the focus of the Kingston Riverside Public Realm SPD falls upon public realm and open space. While it is acknowledged that the success of open spaces and other forms of (built) development are interrelated, and cannot be considered separately