

Gambling Act 2005

Local Area Profile

This document accompanies the Statement of Policy and Principles 2022 - 2025

This document was published on: 21 December 2021

This document was updated on: 27 June 2022 - updated maps following changes to

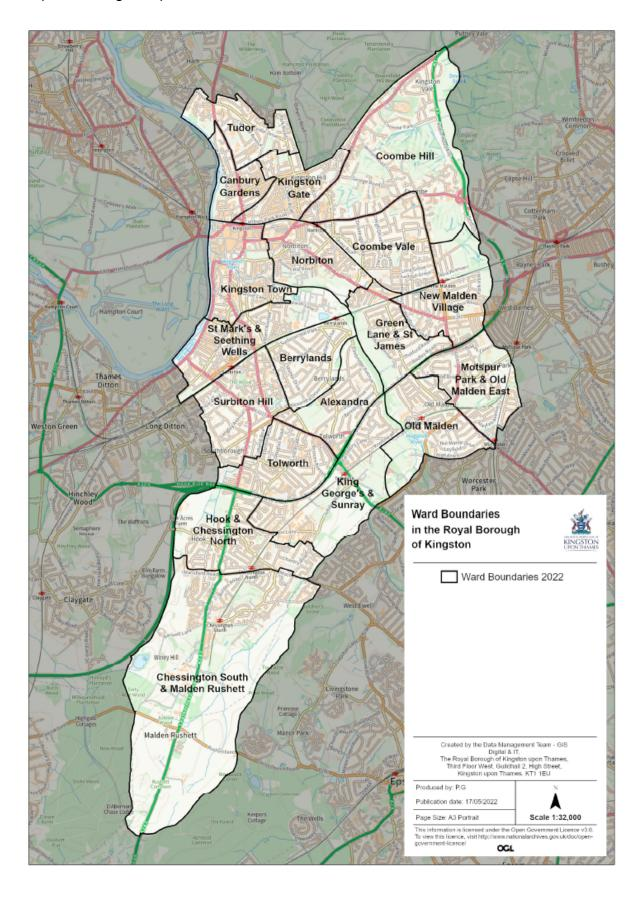
council Ward boundaries

This page has been intentionally left blank

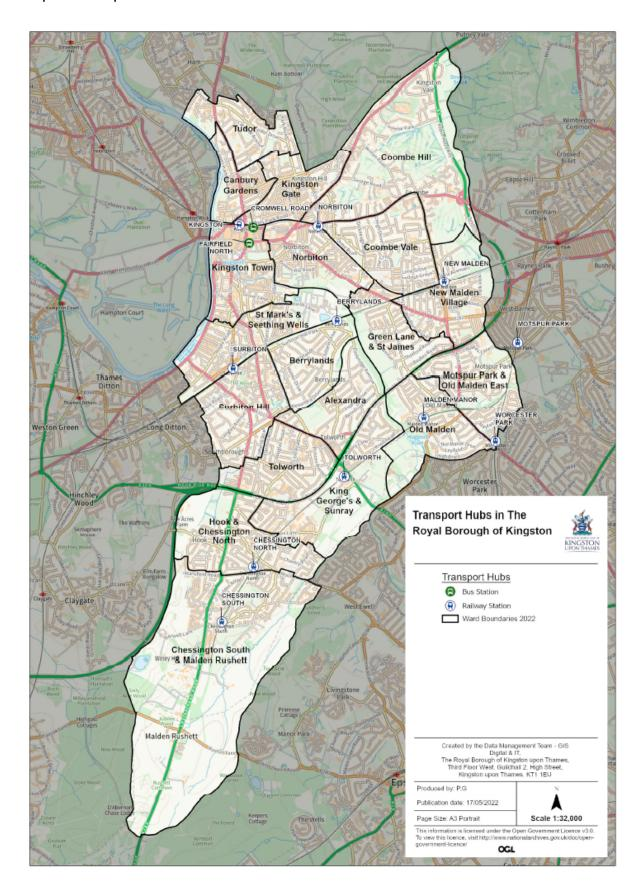
Contents

Map 1: Borough map	Page 4
Map 2: Transportation hubs and main roads	5
Map 3: Location of licensed venues	6
Map 4: Location of drug and alcohol services	7
Map 5: Education facilities and children's centres	8
Map 6: Income domain with gambling premises	9
Map 7: Employment domain with gambling premises	10

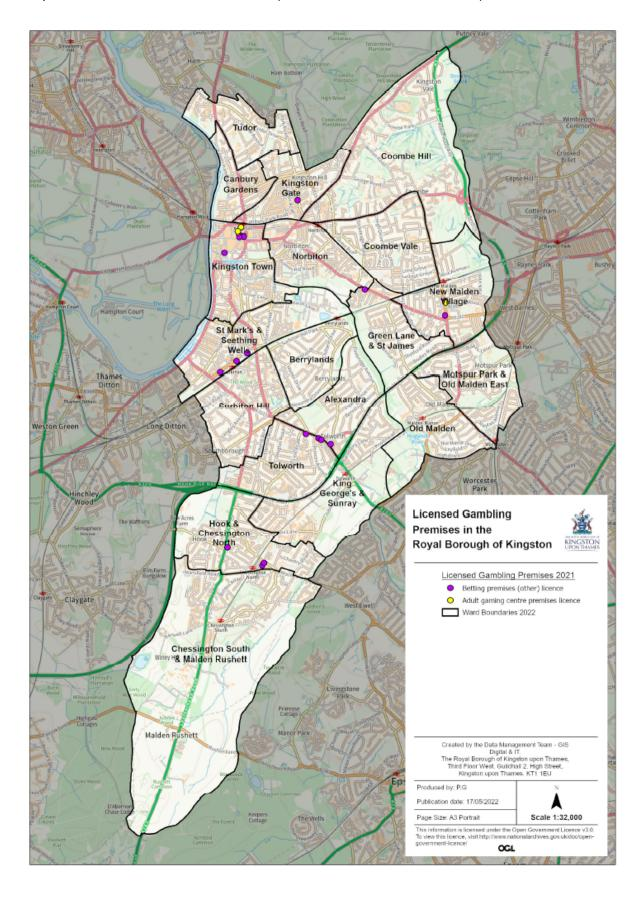
Map 1: Borough map



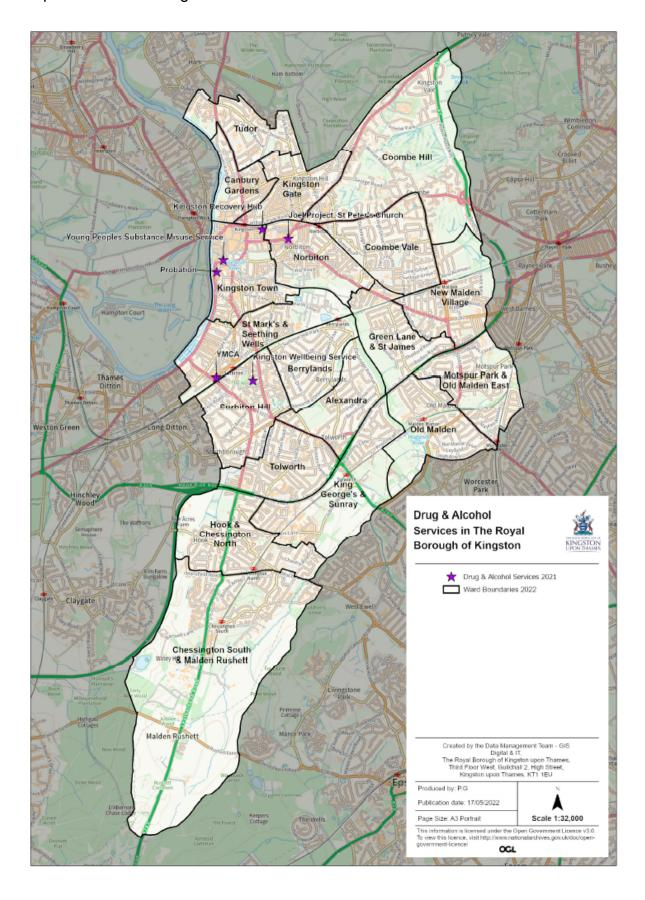
Map 2: Transportation Hubs and main roads



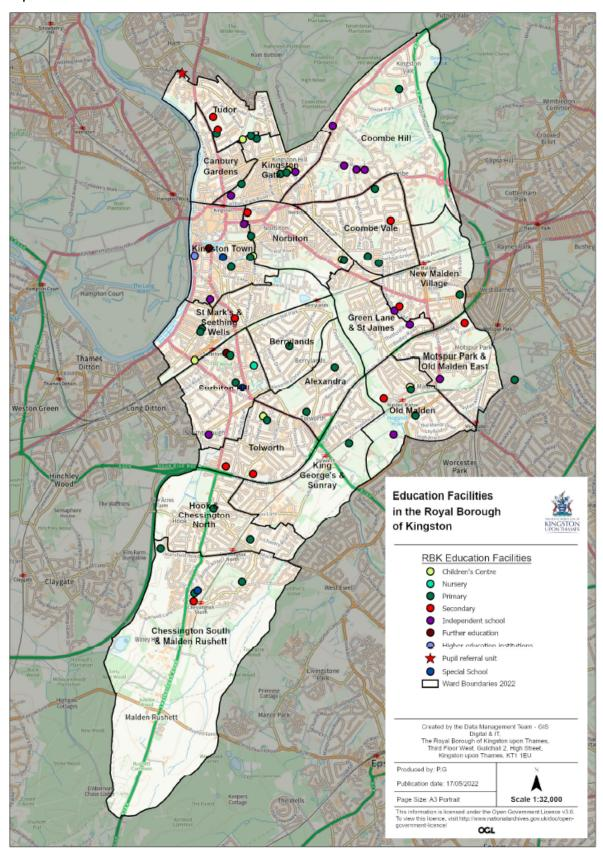
Map 3: Location of licensed venues (Correct on 06 October 2021)



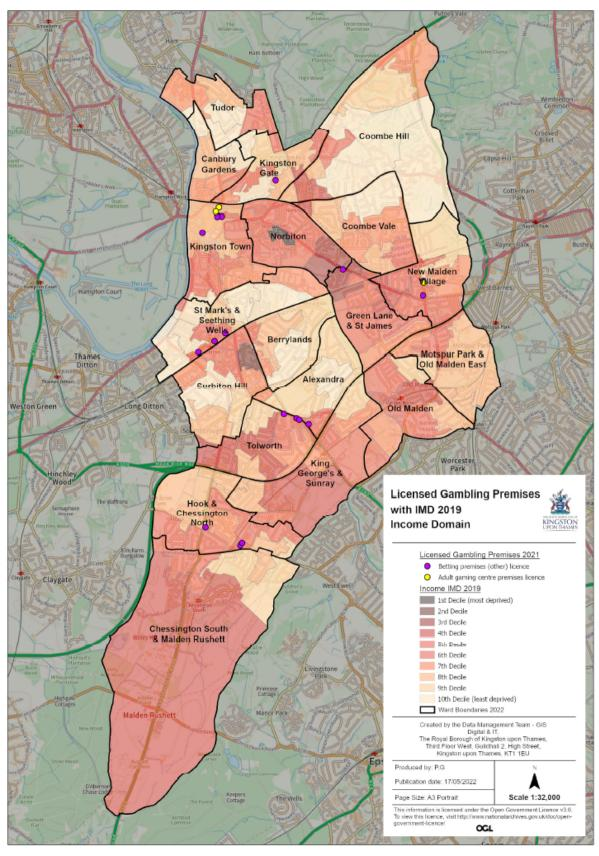
Map 4: Location of drug and alcohol services



Map 5: Education facilities and children's centres



Map 6: Income domain with gambling premises



Map 7: Employment domain with gambling premises

