

Static Order Guide

Map page indicator

Shows current map number against total and indicates if the legend is split over multiple pages eg. 2a, 2b, 2c

Change type

Indicates whether restrictions have been Added, Modified or Removed

Coloured spots

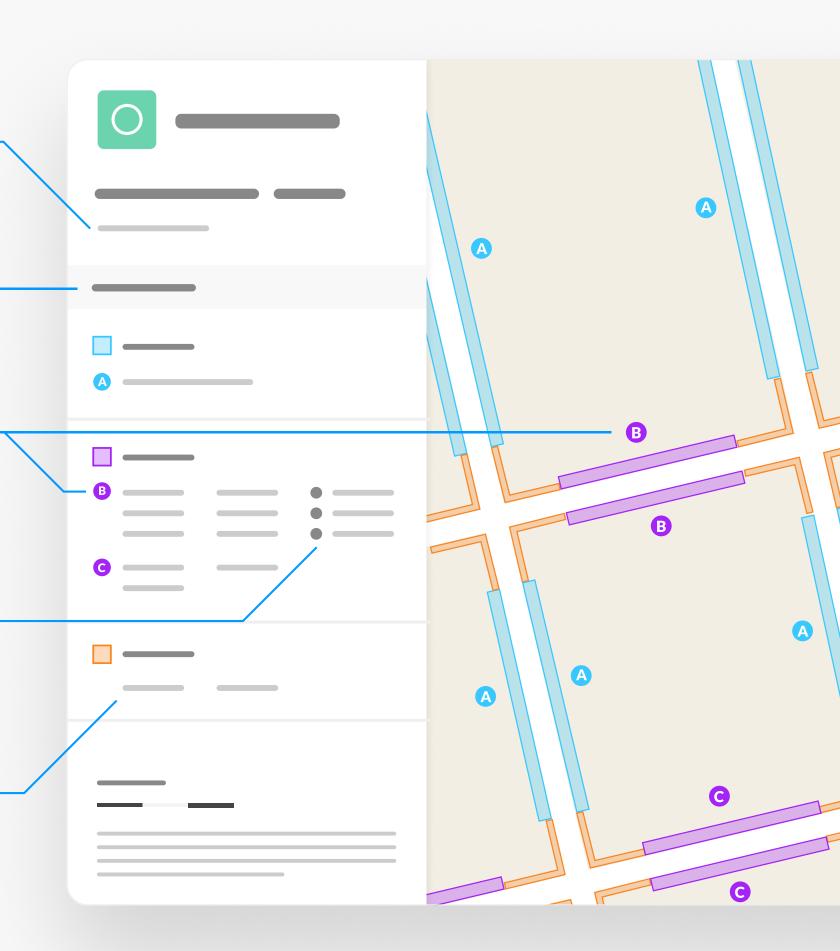
Restrictions with the same attributes are marked with a lettered spot

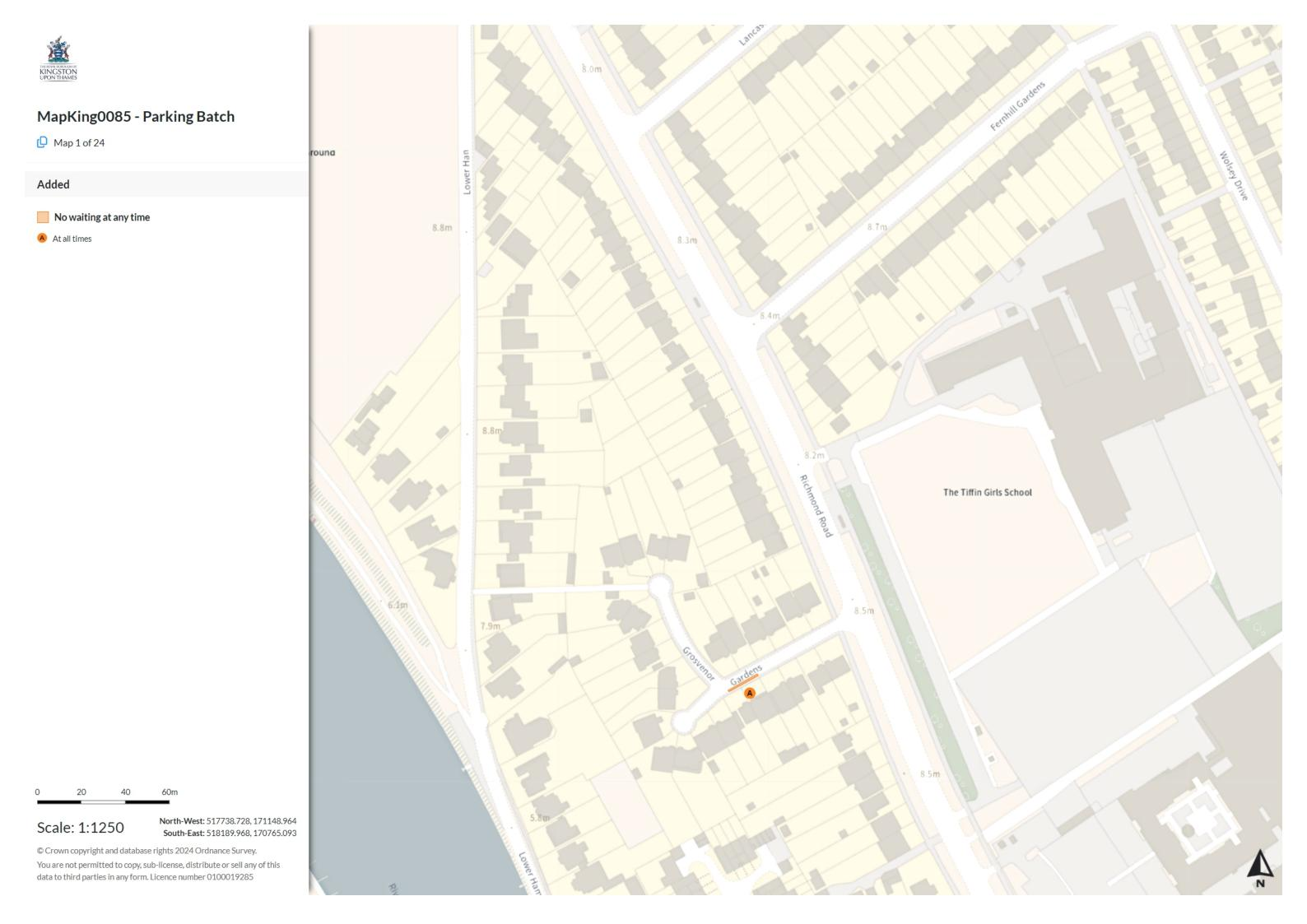
Restriction icons

- ▶ Up to 🛱 Fuel surcharge 🕛 Event day 🕠 Emissions pricing

Restriction durations

Where no months or days are specified, restrictions apply all year and all week







Map 2 of 24

Added

No waiting at any time

At all times

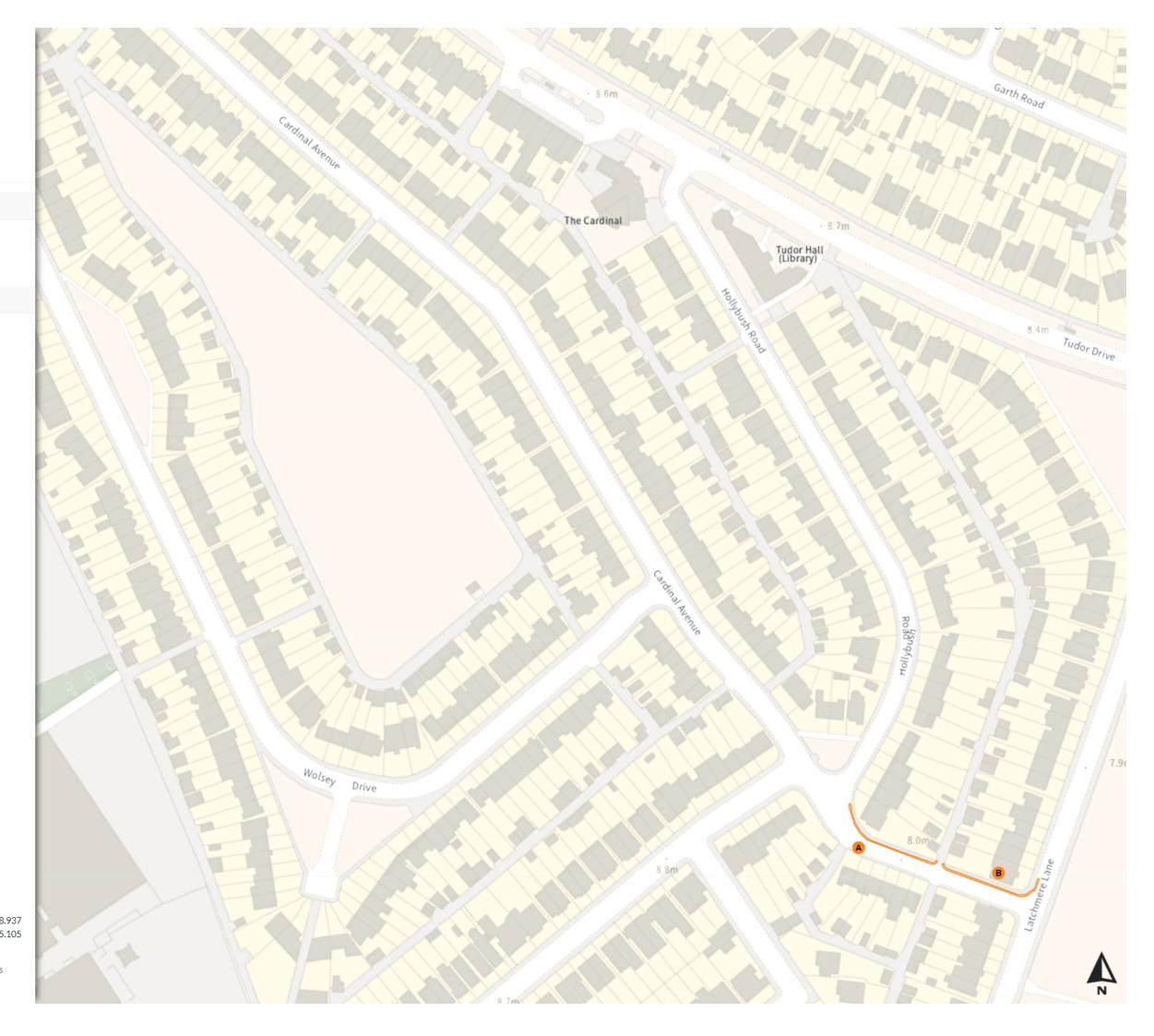
Modified

No waiting at any time

B At all times



Scale: 1:1250 North-West: 518169.832, 171158.937 South-East: 518621.105, 170775.105





Map 3 of 24

Added

No waiting at any time

At all times

Modified

Free parking place

B At all times

No waiting at any time

At all times



Scale: 1:1250 North-West: 518600.749, 171168.943 South-East: 519052.055, 170785.148





Map 4 of 24

Added

No waiting at any time

At all times

Shared

B No waiting

07:00-19:00

B No loading

Mon-Sat 07:00-10:00 16:00-19:00

Removed

.... No waiting

C 07:00-19:00

Shared

No waiting

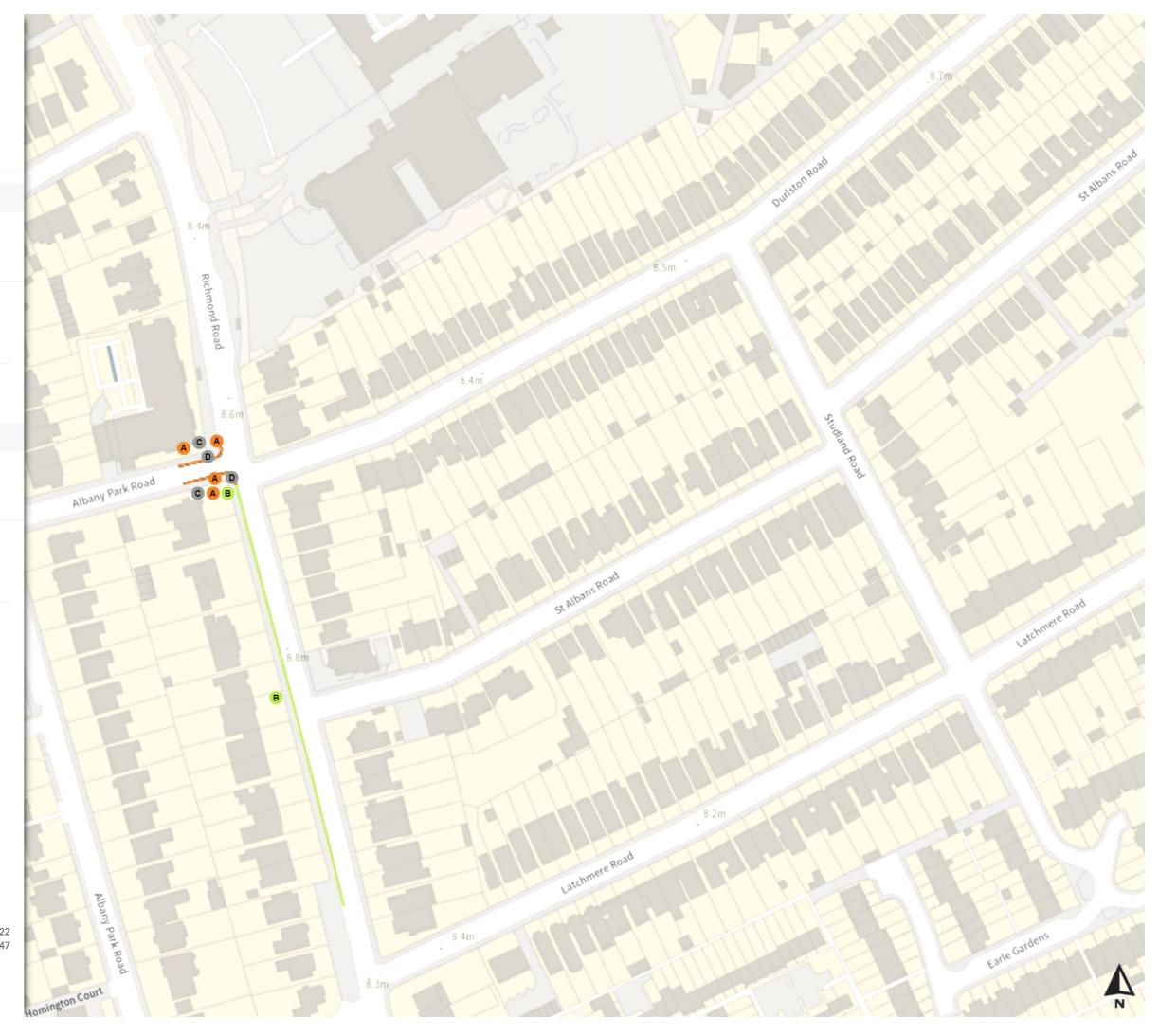
07:00-19:00

No loading

Mon-Sat 07:00-10:00 16:00-19:00

0 20 40 60m

Scale: 1:1250 North-West: 518008.321, 170785.822 South-East: 518459.613, 170401.947





Map 5 of 24

Added

No waiting at any time

At all times

Removed

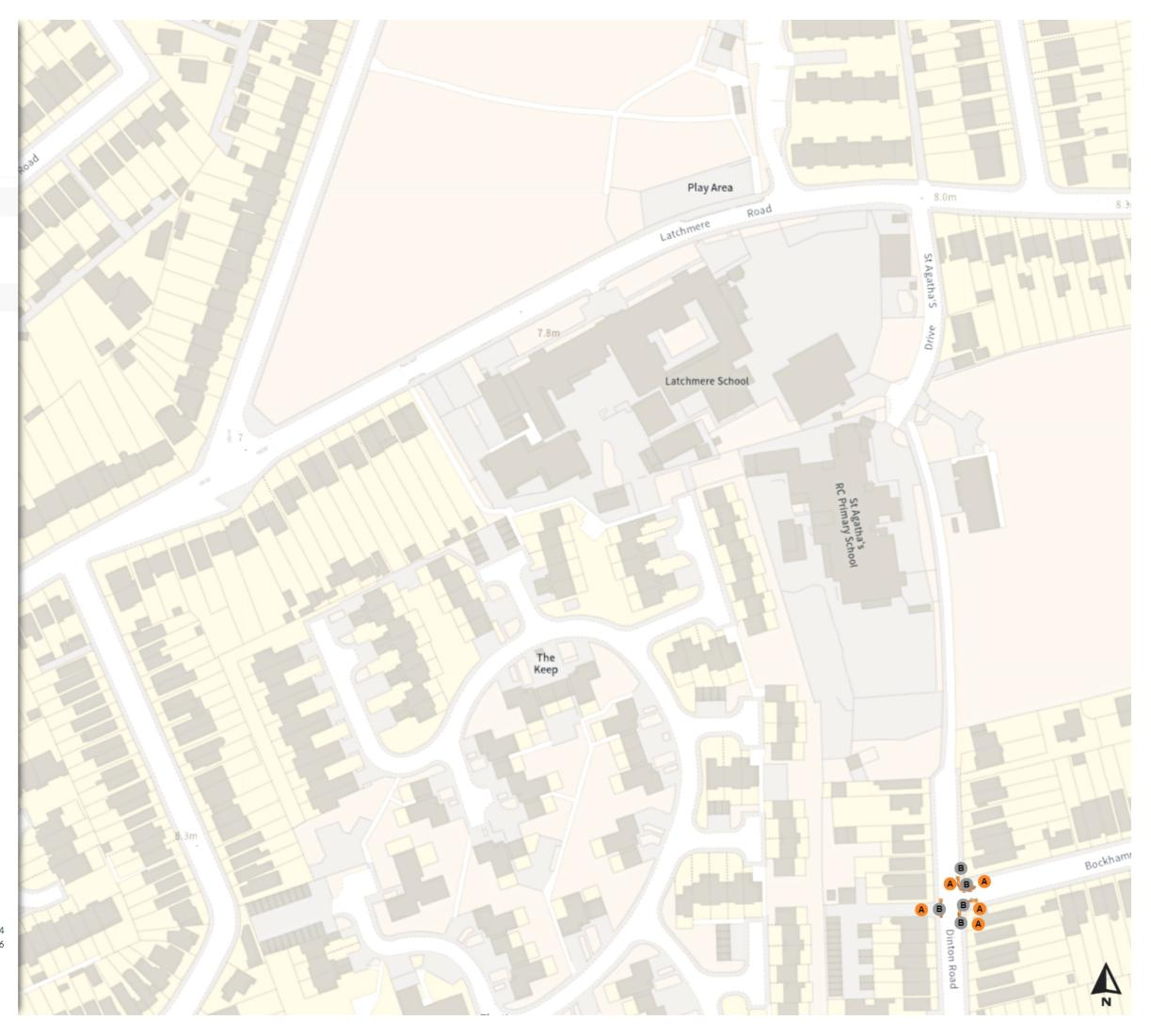
.... No waiting

B Mon-Fri 10:00-15:00



Scale: 1:1250

North-West: 518439.27, 170795.814 South-East: 518890.595, 170411.976





Map 6 of 24

Added

No waiting at any time

At all times

Modified

No waiting at any time

B At all times

0 20 40 60n

Scale: 1:1250 North-West: 520832.726, 171559.262 South-East: 521284.174, 171175.689





Map 7 of 24

Added

Bus parking place

 A Mon-Sat
 08:30-22:30
 ● 10h

 Sun
 11:30-22:30
 ● 10h

() £1.80/1h

Loading place

B At all times
⊕ 1h
♦ 2h

No waiting at any time

C At all times

Modified

No waiting at any time

At all times

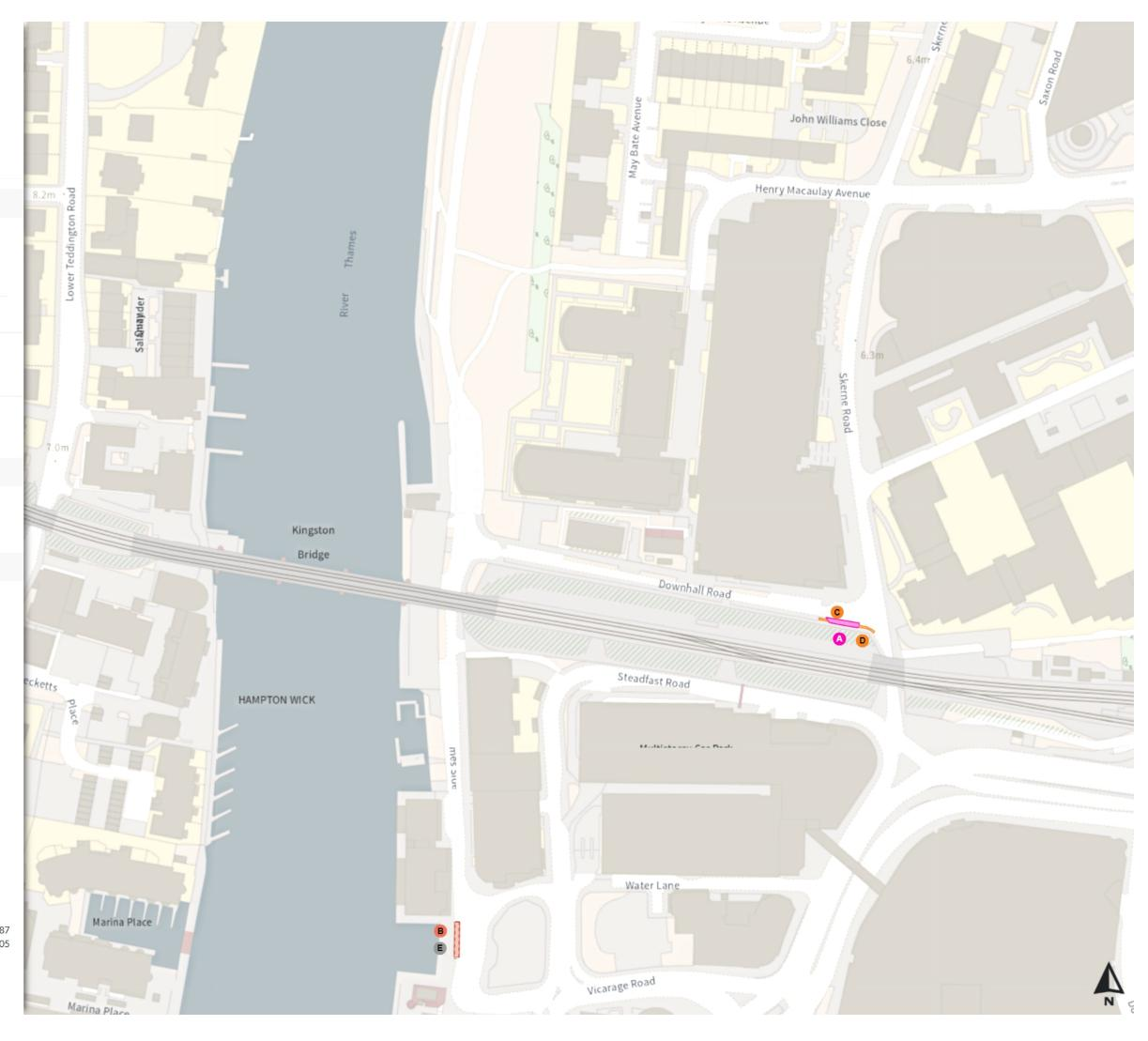
Removed

Bus parking place

■ At all times ③ 30m ◇ 1h

0 20 40 60m

Scale: 1:1250 North-West: 517614.142, 169852.887 south-East: 518065.483, 169468.905





Map 8 of 24

Modified

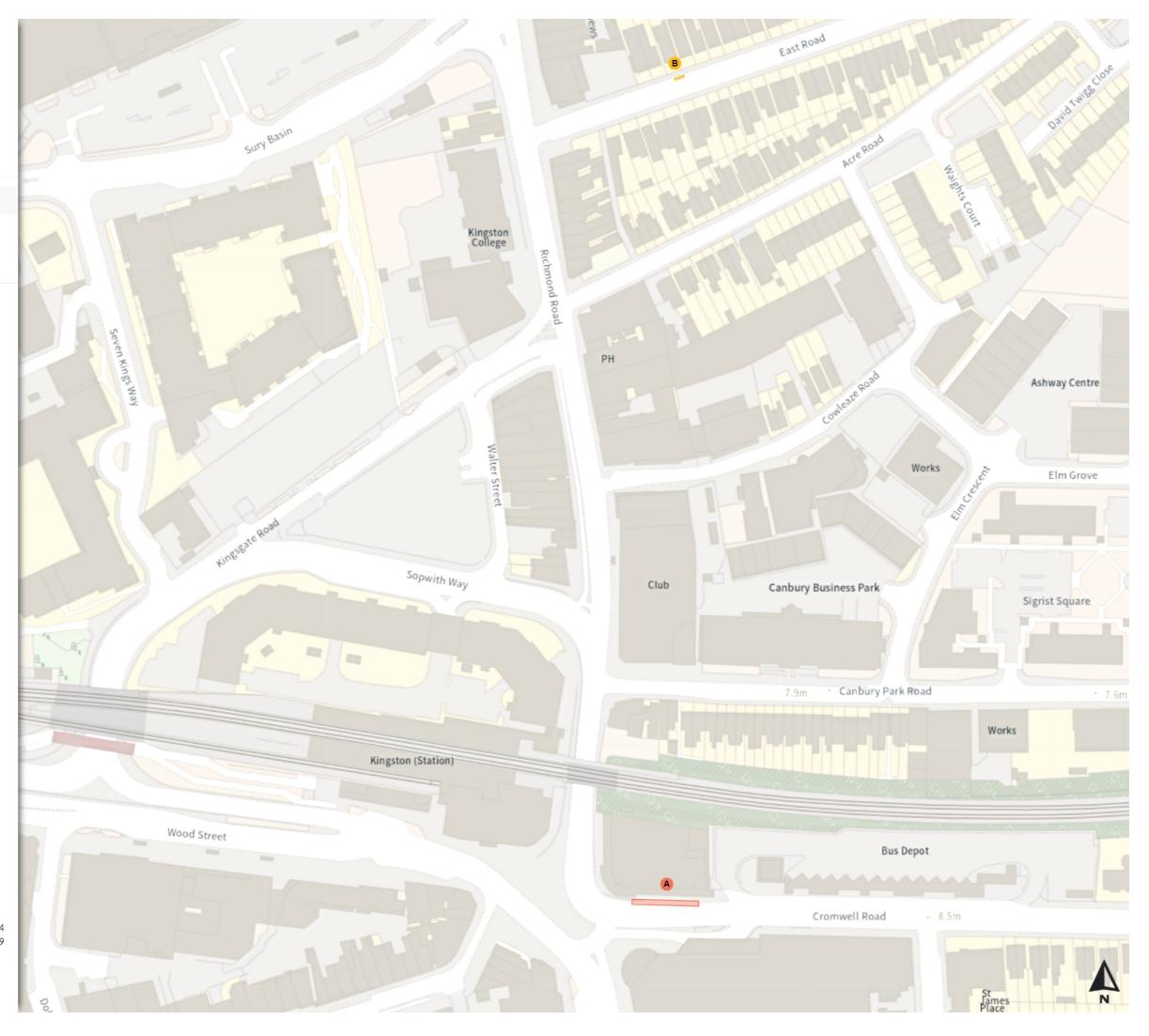
Goods vehicles loading place

No waiting

B Mon-Sat 08:00-18:30

Scale: 1:1250

North-West: 518045.169, 169862.844 South-East: 518496.543, 169478.899





Map 9a of 24

Added

Disabled persons' badge holders parking place

Shared

Goods vehicles loading place

© Paid-for parking place

Pay And Display, Pay By Phone

() £0.90/1h

© Resident permit holders parking place (N)

Mon-Sat 08:30-18:30

Modified

Goods vehicles loading place

● 07:00-19:00 ● 30m ◇ 1h

Paid-for parking place

(E Mon-Sat 08:30-18:30 **(•**) 4h **(0** 2h **(0** 1) 2h **(0** 1) 3 (**0** 1) 3 (**0** 1) 4 (**0** 1) 4 (**0** 1) 4 (**0** 1) 4 (**0** 1) 5 (

Pay And Display, Pay By Phone

() £0.60/30m

North-West: 518933.611, 169743.516 Scale: 1:1250 South-East: 519385.065, 169359.638





Map 9b of 24

Modified

Shared

Paid-for parking place

Pay And Display, Pay By Phone

() £0.90/1h

Resident permit holders parking place (N)

Mon-Sat 08:30-18:30

Removed

No waiting

G Mon-Sat 08:30-18:30

Paid-for parking place

Pay And Display, Pay By Phone

0 20 40 60m

Scale: 1:1250 North-West: 518933.611, 169743.516 South-East: 519385.065, 169359.638





Map 10 of 24

Added

No waiting at any time

At all times

Modified

Free parking place

Removed

No waiting at any time

C At all times

0 20 40 60m

Scale: 1:1250 North-West: 519970.004, 169144.024 South-East: 520421.591, 168760.188

