ROYAL BOROUGH OF KINGSTON UPON THAMES

MapKing0092 – St Andrew's Square. Amend the CPZ hours of operation and installation of a cycle hangar St Andrew's Square

The Kingston upon Thames (Parking, Waiting, Loading and Stopping Restrictions) (Amendment No. *) Order 202*

DOCUMENTS FOR INSPECTION

- 1. Corrigendum Notice published 21 March 2024
- 2. A copy of the notice to appear in the Surrey Comet and the London Gazette on 14 March 2024
- 3. The Council's statement of reasons for proposing the Traffic Management Order
- 4. The Draft Traffic Management Order including a plans and draft map schedules.

ROAD TRAFFIC REGULATION ACT 1984 Royal Borough of Kingston upon Thames CORRIGENDUM TO PUBLIC NOTICE PUBLISHED ON 14 March 2024 REF: MapKing0092

On 14th March 2024 a public notice of proposal was published under sections 6, 45, 46, 49 and 124 of, and Part IV of Schedule 9 to the Road Traffic Regulation Act 1984, as amended. This Notice corrects the following:-

The public notice referenced. 'There would be an annual rental charge of £50 for storage space for one bicycle in the cycle hangar'.

whereas it should have referenced 'There would be an annual rental charge of £75 for storage space for one bicycle in the cycle hangar'.

This correction does not affect the proposed Orders or plans and copies of these can be inspected as stated in the original notice.

Dated: 21 March 2024

Jayne Dando Head of Corporate Service - Highways and Transport

ROYAL BOROUGH OF KINGSTON UPON THAMES ROAD TRAFFIC REGULATION ACT 1984

1. **NOTICE IS HEREBY GIVEN** that the Council of the Royal Borough of Kingston upon Thames propose to make under sections 6, 45, 46, 49, 84 and 124 of and Part IV of Schedule 9 to the Road Traffic Regulation Act 1984¹, as amended the following Orders-

The Kinston upon Thames (Parking, Waiting, Loading and Stopping Restrictions) (Amendment No. *) Order 202*; and

- 2. The general effect of the Order would be to amend the existing Controlled Parking Zone hours and dates of operation in **St Andrew's Square**, **Surbiton** as follows:-
 - (a) change the hours during which permit holders and pay and display parking operates in shared-use parking places so that both types of parking would operate between 8am and 6.30pm Mondays to Saturdays;
 - (b) change the hours of single yellow line waiting restrictions to operate between 8am and 6.30pm Mondays to Saturdays; and
 - (c) in place of part of an existing Permit Bay provide a secure bicycle parking facility (cycle hangar) opposite No 6
 - the cycle hangar (2.55 metres long) would store up to 6 bicycles. There would be an annual rental charge of £50 for storage space for one bicycle in the cycle hangar.
- 3. Copies of the proposed Order, of the Council's Statement of Reasons for proposing to make the Order and plans showing the location and the effect of the Order may be inspected as follows:-
 - (a) online at https://www.kingston.gov.uk/tmos-open-statutory-consultation; selecting reference MapKing0092 St Andrew's Square
 - (b) The Information and Advice Centre, Guildhall 2, Kingston upon Thames, KT1 1EU between 9am and 5pm Mondays to Fridays inclusive
 - (c) Council libraries; and
 - (d) copies of the made Order and plan can also be obtained by calling 020 8547 5000 (between 9am and 5pm Monday to Friday); or
 - (e) by emailing tmo@kingston.gov.uk (please quote ref MapKing0092)
- 4. If you would like to make comments to the Orders and road hump you and can do so by emailing tmo@kingston.gov.uk. Alternatively, please send to The Traffic Order Team, Highways and Transport, Kingston and Sutton Shared Service, Guildhall 2, Kingston upon Thames KT1 1EU please quote the following reference MapKing0092 –by 4 April 2024.

Dated 14 March 2024
Jayne Dando
Head of Corporate Service - Highways and Transport

Note: Persons responding to the proposed Orders should be aware that the council may be legally obliged to disclose the information provided to third parties.

-

¹ 1984 c.27

ROYAL BOROUGH OF KINGSTON UPON THAMES

MapKing0092 – Amend CPZ hours of operation and installation of a cycle hangar St Andrew's Square

The Kingston upon Thames (Parking, Waiting, Loading and Stopping Restrictions) (Amendment No. *) Order 202*

STATEMENT OF REASONS

To address the parking situation in the area and residents request to install a Cycle hangar facility to promote active and alternative modes of travel.



TRAFFIC MANAGEMENT ORDER

20** No. ****

The Kingston upon Thames (Parking, Waiting, Loading and Stopping Restrictions) (Amendment No. **) Order 20**

Made: 202*

Coming into force: 202*

The Council of the Royal Borough of Kingston upon Thames, after consulting the Commissioner of Police of the Metropolis, in exercise of the powers conferred by sections 6, 45, 46, 49 and 124 of and Part IV of Schedule 9 to the Road Traffic Regulation Act 1984¹, as amended, and all other powers thereunto enabling, hereby makes the following Order:-

Citation and commencement

1. This Order may be cited as **The Kingston upon Thames (Parking, Waiting, Loading and Stopping Restrictions) (Amendment No.** **) Order 20** and shall come into force on ** ******** 20**.

Interpretation

2. (1) In this Order:-

"Council" means the Council of the Royal Borough of Kingston upon Thames;

"map-based schedule" means the map attached to and to be read in conjunction with this Order, which depicts the parking places designated by this Order, and in conjunction with the map schedule legend, identifies the type of each particular parking place and, if appropriate, certain of its governing provisions:

_

¹ 1984 c.27

Provided that the Council does not accept responsibility for any inaccuracies contained in the Ordnance Survey data relied upon to create the map based schedule and where a parking place, loading place or length of waiting restrictions is depicted in the map based schedule, that parking place, loading place or length of waiting or loading restrictions will continue to apply irrespective of any subsequent changes that have been made to the underlying Ordnance Survey data; and

"map schedule legend" means the map schedule legend presented with the map based schedule which, when used in conjunction with the map based schedule, the Articles of this Order,

"the Order of 2023" means The Kingston upon Thames (Parking, Waiting, Loading and Stopping Restrictions) Order 2023².

- (2) Any reference in this Order to any enactment shall be construed as a reference to that enactment as amended, applied, consolidated, re-enacted by or as having effect by virtue of any subsequent enactment; and
- (3) Unless the context otherwise requires, any expression used in this Order which is also used in the Order of 2023 shall have the same meaning as in that Order.

Designation of parking places and application of the Order of 2023 thereto

- 3. (1) Each area on a street identified in the map based schedule by way of the map schedule legend as a parking place or a loading place and, where applicable, by way of the map schedule legend, as an area marked out and signed for the use therein of specified classes of vehicles following the conditions specified in the Order of 2023 in relation to that type of parking place, is designated as a parking place.
 - (2) Unless otherwise so identified, a parking place shall be bounded on one side of its length by the edge of the carriageway and be an area marked either by a traffic sign or by another method of indicating the extent of a parking place as specified in the Traffic Signs Regulations and General Directions 2016³.
 - (3) The provisions of the Order of 2023 (other than Articles 4 and 16) shall apply to an area designated as a parking place or loading place by this Order as if in those provisions any reference to a parking place or a loading place included a reference to an area designated as a parking place or a loading place by this Order.

Waiting restrictions applicable to restricted streets

4. Without prejudice to the validity of anything done or to any liability incurred in respect of any act or omission before the coming into operation of this Order, the Order of 2023 shall have effect as though any waiting restriction identified in a map based schedule and, where applicable, by way of the map schedule legend, and marked out and signed as a waiting restriction shall be construed as through it were a restricted street referred to in the Order of 2023.

Placing of traffic signs, etc

5. The Council shall:

³ SI 2016/362

² 2023/11

- (a) place and maintain traffic signs or other appropriate markings on the surface of the street indicating the limits of each parking place and each loading place designated by this Order; and
- (b) carry out such other work as is reasonably required for the purpose of the satisfactory operation of a parking place or a loading place.

Amendments to the Order of 2023

6. Without prejudice to the validity of anything done or to any liability incurred in respect of any act or omission before the coming into force of this Order, the Order of 2023 is hereby varied as identified in the map-based schedule to this Order.

Dated this ******* day of Month 20**

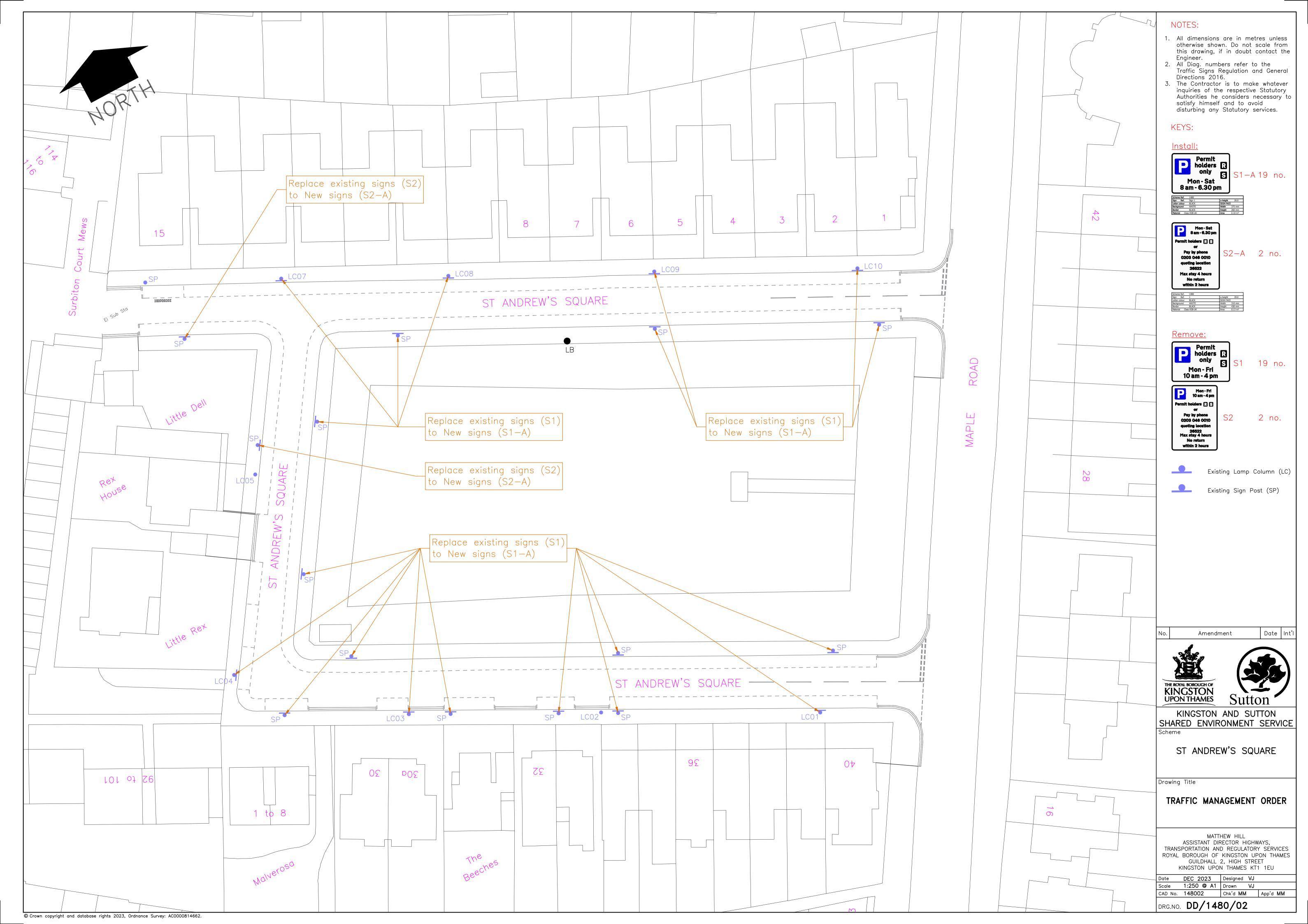
Jayne Dando Corporate Head of Highways & Transport

EXPLANATORY NOTE

(This note is not part of the Order)

The purpose of the Order is to.

- (a) change the hours during which permit holders and pay and display parking operates in shared-use parking places so that both types of parking would operate between 8am and 6.30pm Mondays to Saturdays;
- (b) change the hours of single yellow line waiting restrictions to operate between 8am and 6.30pm Mondays to Saturdays; and
- (c) in place of part of an existing Permit Bay provide a secure bicycle parking facility (cycle hangar) opposite No 6



NOTES:

- 1. All dimensions are in metres unless otherwise shown. Do not scale from this drawing, if in doubt contact the Engineer.
- 2. All Diag. numbers refer to the Traffic Signs Regulation and General Directions 2016.
- 3. The Contractor is to make whatever inquiries of the respective Statutory Authorities he considers necessary to satisfy himself and to avoid disturbing any Statutory services.

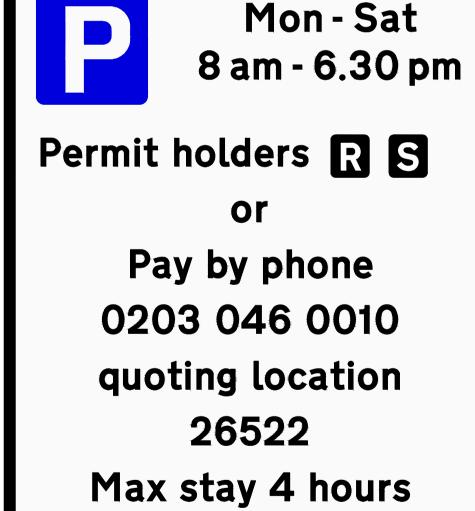
Install:



8 am - 6.30 pm

S1-A19 no.

Scheme Re	f. 1480			
Sign Re	f. Sign 1	x-height	20.0	
Letter color	ır BLACK	SIGN FACE	SIGN FACE	
Background	d WHITE	Width	375 mm	
Border	BLACK	Height	260 mm	
Material	Class R3B-UK	Area	0.10 m ²	



No return

within 2 hours

S2-A 2 no.

Scheme Re	f. 1480			
Sign Re	f. 1	x-height	20.0	
Letter color	ır BLACK	SIGN FACE	SIGN FACE	
Background	d WHITE	Width	310 mm	
Border	BLACK	Height	430 mm	
Material	Class R3B-UK	Area	0.13 m ²	

Remove:



S1 19 no.



S2 2 no.

No. Amendment Date Int'I

THE ROYAL BOROUGH OF
KINGSTON
UPON THAMES

KINGSTON AND SUTTON
SHARED ENVIRONMENT SERVICE
Scheme

ST ANDREW'S SQUARE

Drawing Tit

SIGNS SCHEDULE

MATTHEW HILL
ASSISTANT DIRECTOR HIGHWAYS,
TRANSPORTATION AND REGULATORY SERVICES
ROYAL BOROUGH OF KINGSTON UPON THAMES
GUILDHALL 2, HIGH STREET
KINGSTON UPON THAMES KT1 1EU

 Date
 DEC 2023
 Designed VJ

 Scale
 NTS @ A1
 Drawn VJ

 CAD No.
 148003
 Chk'd MM
 App'd MM

DRG.NO. DD/1480/03

© Crown copyright and database rights 2023, Ordnance Survey: AC0000814662.

Static Order Guide

Map page indicator

Shows current map number against total and indicates if the legend is split over multiple pages eg. 2a, 2b, 2c

Change type

Indicates whether restrictions have been Added, Modified or Removed

Coloured spots

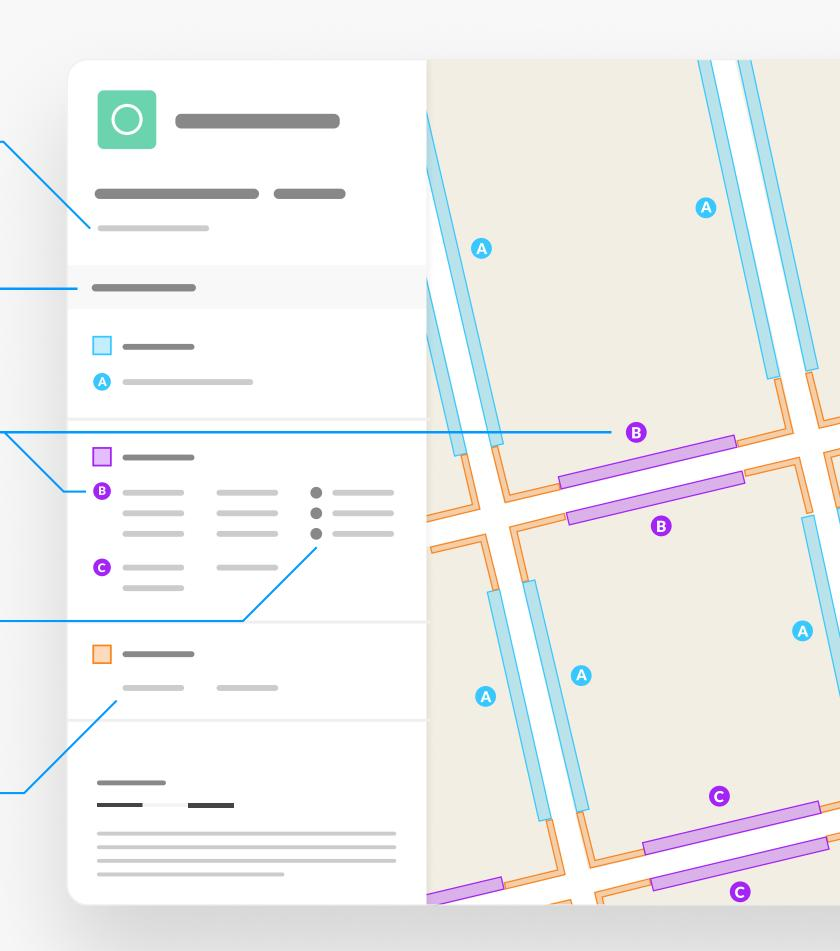
Restrictions with the same attributes are marked with a lettered spot

Restriction icons

- ▶ Up to 🛱 Fuel surcharge 🕛 Event day 🕠 Emissions pricing

Restriction durations

Where no months or days are specified, restrictions apply all year and all week





MapKing0092 - St Andrew's Square

Map 1 of 1

Added

Bicycle hangar parking place

At all times

Resident permit holders parking place (R)

B Mon-Sat 08:00-18:30

Modified

No waiting

C Mon-Sat 08:00-18:30

Resident permit holders parking place (R)

D Mon-Sat 08:00-18:30

Shared

Paid-for parking place

Pay And Display, Pay By Phone

() £0.90/1h

E Resident permit holders parking place (R)

Mon-Sat 08:00-18:30

0 20 40 601

Scale: 1:1250 North-West: 517416.227, 167562.053 South-East: 517859.945, 167192.406

© Crown copyright and database rights 2024 Ordnance Survey.

You are not permitted to copy, sub-license, distribute or sell any of this data to third parties in any form. Licence number 0100019285

