ROYAL BOROUGH OF KINGSTON UPON THAMES

WAITNG RESTRICTIONS – VARIOUS LOCATIONS (REF. KINGMAP0075)

THE KINGSTON UPON THAMES (CHARGED-FOR PARKING PLACES) (AMENDMENT NO. 78) ORDER 2023

THE KINGSTON UPON THAMES (FREE PARKING PLACES, LOADING PLACES AND WAITING, LOADING AND STOPPING RESTRICTIONS)
(AMENDMENT NO. 78) ORDER 2023

DOCUMENTS FOR INSPECTION

- 1. A copy of the notice to appear in the Surrey Comet and the London Gazette Thursday 3 February 2023.
- 2. The Council's statement of reasons to make the Orders.
- 3. The above titled Orders and Map Tiles
- 4. Legend

ROYAL BOROUGH OF KINGSTON UPON THAMES

PROPOSED DISABLED BAYS and PROPOSED REVOCATION OF DISABLED BAYS – VARIOUS LOCATIONS (TMO – KingMap0075)

- 1. **NOTICE IS HEREBY GIVEN** that the Council of the Royal Borough of Kingston upon Thames made the following Orders on 30 January 2023 under sections 6, 45, 46, 49 and 124 of and Part IV of Schedule 9 to the Road Traffic Regulation Act 1984¹, as amended
 - (a) The Kingston upon Thames (Charged-For Parking Places) (Amendment No. 78)
 Order 2023: and
 - (b) The Kingston upon Thames (Free Parking Places, Loading Places and Waiting, Loading and Stopping Restrictions) (Amendment No. 78) Order 2023
- 2. The principal objectives of the Orders are; (a) to introduce disabled bays to provide a parking facility for disabled persons where a high level of parking makes reasonable means of access difficult, and (b) revoke those parking bays that are no longer required;
- 3. The general effect of the Orders will:-
 - (a) provide new disabled person's parking places, 6.6 metres in length, in which vehicles displaying a disabled person's badge may park at any time, at the following locations:-
 - (i) outside No. 131 **Chantry Road**, Chessington;
 - (ii) outside Nos. 88 and 90 **Clifton Road**, Kingston (in place of the existing permit holder only parking bay);
 - (iii) outside No. 172 Ellerton Road, Surbiton;
 - (iv) adjacent No. 61a **Kingshill Avenue**, Worcester Park (in place of the existing uncontrolled footway parking bay, 2 wheels on the footway);
 - (v) outside Nos. 30 and 32 **Knollmead**, Surbiton;
 - (vi) outside No. 7 Melrose Gardens, New Malden;
 - (vii) outside Park House No. 17 **Surbiton Hill Park**, Surbiton;
 - (viii) outside Nos. 55a and 57 Westbury Road, New Malden; and
 - (ix) outside Nos. 79 and 81 **Woodgate Avenue**, Chessington

Please note that the disabled persons' parking place proposed on 3 November 2022 outside Bidmead Court opposite Nos. 57 and 59 and 67 and 69 **Kent Way**, Surbiton (two locations) are subject to further consideration.

- (b) revoke existing disabled person's parking places at the following locations
 - (i) outside No. 122 **Chantry Road**, Chessington;
 - (ii) outside Nos. 69 and 112 **Chestnut Grove**, New Malden (two locations);
 - (iii) adjacent No. 311 Malden Road, New Malden; and
 - (iv) outside No. 16 **St Leonards Road**, Surbiton,
- 4. Copies of the Orders, which will come into effect 20 February 2023, the Council's Statement of Reasons for making the Orders and map tiles showing the locations and the effects of the Orders may be inspected as follows:-
 - (a) online at https://www.kingston.gov.uk/unmade-traffic-management-orders under reference KingMap0075 Disabled Persons Parking Places Borough Wide
 - (b) The Information and Advice Centre, Guildhall 2, Kingston upon Thames, KT1 1EU between 9am and 5pm Mondays to Fridays inclusive
 - (c) Council libraries; and
 - (d) copies of the made Orders and map tiles can also be obtained by calling 020 8547 5000 (between 9am and 5pm Mondays to Fridays); or

¹ 1984 c.2

- (e) by emailing TMO@kingston.gov.uk) (please quote ref KingMap 0075).
- 5. If any person wishes to question the validity of these Order or of any of their provisions on the grounds that they are not within the powers conferred by the Road Traffic Regulation Act 1984, or that any requirement of the said Act of 1984 or of any instrument made under the said Act of 1984 has not been complied with, that person may, within 6 weeks from the date on which the Orders were made, apply for the purpose to the High Court.

Dated 3 February 2023

Jayne Dando Corporate Head of Service – Highways & Transport

ROYAL BOROUGH OF KINGSTON UPON THAMES

DISABLED PERSONS' PARKING PLACES - VARIOUS LOCATIONS (REF. KINGMAP0075)

THE KINGSTON UPON THAMES (CHARGED-FOR PARKING PLACES) (AMENDMENT NO. 78) ORDER 2023

THE KINGSTON UPON THAMES (FREE PARKING PLACES, LOADING PLACES AND WAITING, LOADING AND STOPPING RESTRICTIONS)
(AMENDMENT NO. 78) ORDER 2023

STATEMENT OF REASONS

The introduction of disabled persons' parking places is intended to provide on-street parking facilities for mobility-impaired residents to enable them to park close to their homes.

Existing disabled persons' parking places are now redundant and would be removed.



TRAFFIC MANAGEMENT ORDER

2023 No. 7

The Kingston upon Thames (Charged-For Parking Places) (Amendment No. 78) Order 2023.

Made: 30 January 2023

Coming into force: 20 February 2023

The Council of the Royal Borough of Kingston upon Thames, after consulting the Commissioner of Police of the Metropolis, in exercise of the powers conferred by sections 6, 45, 46, 49 and 124 of and Part IV of Schedule 9 to the Road Traffic Regulation Act 1984(a), as amended, and all other powers thereunto enabling, hereby makes the following Order:-

- 1. This Order shall come into force on 20 February 2023 and may be cited as **The Kingston upon Thames (Charged-For Parking Places) (Amendment No. 78) Order 2023**.
- 2. In this Order:-
 - (1) "the Order of 2018" means the Kingston upon Thames (Charged-For Parking Places) (No. 2) Consolidation Order 2018(b);
 - (2) the expression "enactment" means any enactment, whether public general or local, and includes any order, byelaw, rule, regulation, scheme or other instrument having effect by virtue of an enactment; and
 - (3) any reference in this Order to any enactment shall be construed as a reference to that enactment as amended, applied, consolidated, re-enacted by or as having effect by virtue of any subsequent enactment.
- 3. (1) Without prejudice to the validity of anything done or to any liability incurred in respect of any act or omission before the coming into operation of this Order, the Order of 2018 shall have effect as though for the map tile attached to that Order and specified in column 1 of the Schedule to this Order, there were substituted the map tile attached to this Order and specified in relation thereto in column 2 of the Schedule to this Order.
 - (2) The substitution of any map tile referred to in Article 3.1 of this Order will have the effect of revoking any provision provided or designated by a previous version of that map tile and not incorporated into the latest version.

Kingston upon Thames (Charged-For Parking Places) (Amendment No. 78) Order 2023.

Dated this thirtieth day of January 2023

Jayne Dando Corporate Head of Service – Highways & Transport

Schedule (see Article 3)

Map tile attached to the Order of 2018 1	Map tile attached to this Order 2
AC16 Rev 2	AC16 Rev 1
AD16 Rev 4	AD16 Rev 5
AL23 Rev 6	AL23 Rev 7
AL24 Rev 1	AL24 Rev 2
AN24 Rev 2	AN24 Rev 3
AQ24 Rev 0	AQ24 Rev 1
AR24 Rev 1	AR24 Rev 2
AS11 Rev 7	AS11 Rev 8
AS16 Rev 1	AS16 Rev 2
AX27 Rev 0	AX27 Rev 1
AX31 Rev 0	AX31 Rev 1
BC23 Rev 0	BC23 Rev 1
BE15 Rev 0	BE15 Rev 1
BO17 Rev 2	BO17 Rev 3
BO18 Rev 0	BO18 Rev 1
BP11 Rev 1	BP11 Rev 2

EXPLANATORY NOTE

(This Note is not part of the Order but is intended to indicate its general purport.)

This Order further amends the Kingston upon Thames (Charged-For Parking Places) (No. 2) Consolidation Order 2018, so as to introduce a disabled persons' parking place in the following locations:-

- (a) provide new disabled person's parking places, 6.6 metres in length, in which vehicles displaying a disabled person's badge may park at any time, at the following locations:-
 - (i) outside No. 131 **Chantry Road**, Chessington;
 - (ii) outside Nos. 88 and 90 **Clifton Road**, Kingston (in place of the existing permit holder only parking bay);
 - (iii) outside No. 172 Ellerton Road, Surbiton;
 - (iv) adjacent No. 61a **Kingshill Avenue**, Worcester Park (in place of the existing uncontrolled footway parking bay, 2 wheels on the footway);
 - (v) outside Nos. 30 and 32 **Knollmead**, Surbiton;
 - (vi) outside No. 7 **Melrose Gardens**, New Malden;
 - (vii) outside Park House No. 17 **Surbiton Hill Park**, Surbiton;
 - (viii) outside Nos. 55a and 57 Westbury Road, New Malden; and
 - (ix) outside Nos. 79 and 81 **Woodgate Avenue**, Chessington

Please note that the disabled persons' parking place proposed on 3 November 2022 outside Bidmead Court opposite Nos. 57 and 59 and 67 and 69 **Kent Way**, Surbiton (two locations) are subject to further consideration.

- (b) revoke existing disabled person's parking places at the following locations
 - (i) outside No. 122 **Chantry Road**, Chessington;
 - (ii) outside Nos. 69 and 112 **Chestnut Grove**, New Malden (two locations);
 - (iii) adjacent No. 311 Malden Road, New Malden; and
 - (iv) outside No. 16 **St Leonards Road**, Surbiton,



TRAFFIC MANAGEMENT ORDER

2023 No. 8

The Kingston upon Thames (Free Parking Places, Loading Places and Waiting, Loading and Stopping Restrictions) (Amendment No. 78) Order 2023.

Made: 30 January 2023

Coming into force: 20 February 2023

The Council of the Royal Borough of Kingston upon Thames, after consulting the Commissioner of Police of the Metropolis, in exercise of the powers conferred by sections 6 and 124 of and Part IV of Schedule 9 to the Road Traffic Regulation Act 1984(a) as amended, and all other powers thereunto enabling, hereby makes the following Order:-

- 1. This Order shall come into force on 20 February 2023 and may be cited as **The Kingston** upon Thames (Free Parking Places, Loading Places and Waiting, Loading and Stopping Restrictions) (Amendment No. 78) Order 2023.
- 2. In this Order:-
 - (1) "the Order of 2018" means the Kingston upon Thames (Free Parking Places, Loading Places and Waiting, Loading and Stopping Restrictions) (No. 2) Consolidation Order 2018(b);
 - (2) the expression "enactment" means any enactment, whether public general or local, and includes any order, byelaw, rule, regulation, scheme or other instrument having effect by virtue of an enactment; and
 - (3) any reference in this Order to any enactment shall be construed as a reference to that enactment as amended, applied, consolidated, re-enacted by or as having effect by virtue of any subsequent enactment.
- 3. (1) Without prejudice to the validity of anything done or to any liability incurred in respect of any act or omission before the coming into operation of this Order, the Order of 2018 shall have effect as though for the map tile attached to that Order and specified in column 1 of the Schedule to this Order, there were substituted the map tile attached to this Order and specified in relation thereto in column 2 of the Schedule to this Order.

(2) The substitution of any map tile referred to in Article 3.1 of this Order will have the effect of revoking any provision provided or designated by a previous version of that map tile and not incorporated into the latest version.

Dated this thirtieth day of January 2023

Jayne Dando Corporate Head of Service – Highways & Transport (The officer appointed for this purpose)

Schedule (see Article 3)

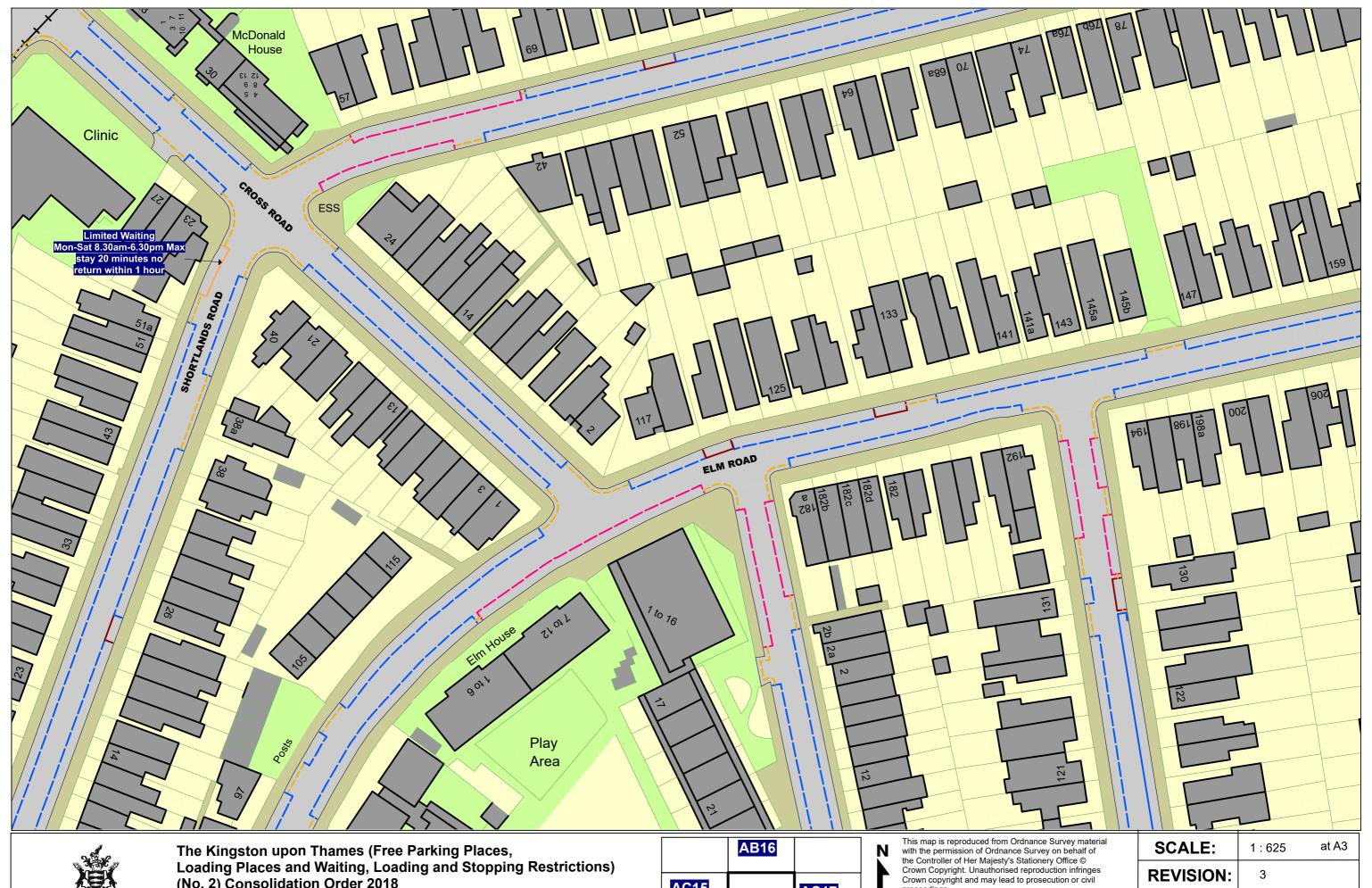
Map tile attached to the Order of 2018	Map tile attached to this Order 2
AC16 Rev 2	AC16 Rev 1
AD16 Rev 4	AD16 Rev 5
AL23 Rev 6	AL23 Rev 7
AL24 Rev 1	AL24 Rev 2
AN24 Rev 2	AN24 Rev 3
AQ24 Rev 0	AQ24 Rev 1
AR24 Rev 1	AR24 Rev 2
AS11 Rev 7	AS11 Rev 8
AS16 Rev 1	AS16 Rev 2
AX27 Rev 0	AX27 Rev 1
AX31 Rev 0	AX31 Rev 1
BC23 Rev 0	BC23 Rev 1
BE15 Rev 0	BE15 Rev 1
BO17 Rev 2	BO17 Rev 3
BO18 Rev 0	BO18 Rev 1
BP11 Rev 1	BP11 Rev 2

EXPLANATORY NOTE

(This Note is not part of the Order but is intended to indicate its general purport.)

This Order further amends the Kingston upon Thames (Charged-For Parking Places) (No. 2) Consolidation Order 2018, so as to introduce a disabled persons' parking place in the following locations:-

- (a) provide new disabled person's parking places, 6.6 metres in length, in which vehicles displaying a disabled person's badge may park at any time, at the following locations:-
 - (i) outside No. 131 **Chantry Road**, Chessington;
 - (ii) outside Nos. 88 and 90 **Clifton Road**, Kingston (in place of the existing permit holder only parking bay);
 - (iii) outside No. 172 Ellerton Road, Surbiton;
 - (iv) adjacent No. 61a **Kingshill Avenue**, Worcester Park (in place of the existing uncontrolled footway parking bay, 2 wheels on the footway);
 - (v) outside Nos. 30 and 32 **Knollmead**, Surbiton;
 - (vi) outside No. 7 **Melrose Gardens**, New Malden;
 - (vii) outside Park House No. 17 **Surbiton Hill Park**, Surbiton;
 - (viii) outside Nos. 55a and 57 Westbury Road, New Malden; and
 - (ix) outside Nos. 79 and 81 Woodgate Avenue, Chessington
- (b) revoke existing disabled person's parking places at the following locations
 - (i) outside No. 122 **Chantry Road**, Chessington;
 - (ii) outside Nos. 69 and 112 **Chestnut Grove**, New Malden (two locations);
 - (iii) adjacent No. 311 Malden Road, New Malden; and
 - (iv) outside No. 16 **St Leonards Road**, Surbiton,



KINGSTON UPON THAMES

(No. 2) Consolidation Order 2018

The Kingston upon Thames (Charged-For Parking Places) (No. 2) Consolidation Order 2018

STATUS: CONFIRMED

	AB16	
AC15		AC17
	AD16	

20/02/2023

Royal Borough of Kingston Upon Thames Licence No: 0100019285 2023

EFFECTIVE DATE:

SHEET: Tile Ref: AC16





(No. 2) Consolidation Order 2018

The Kingston upon Thames (Charged-For Parking Places) (No. 2) Consolidation Order 2018

STATUS: CONFIRMED

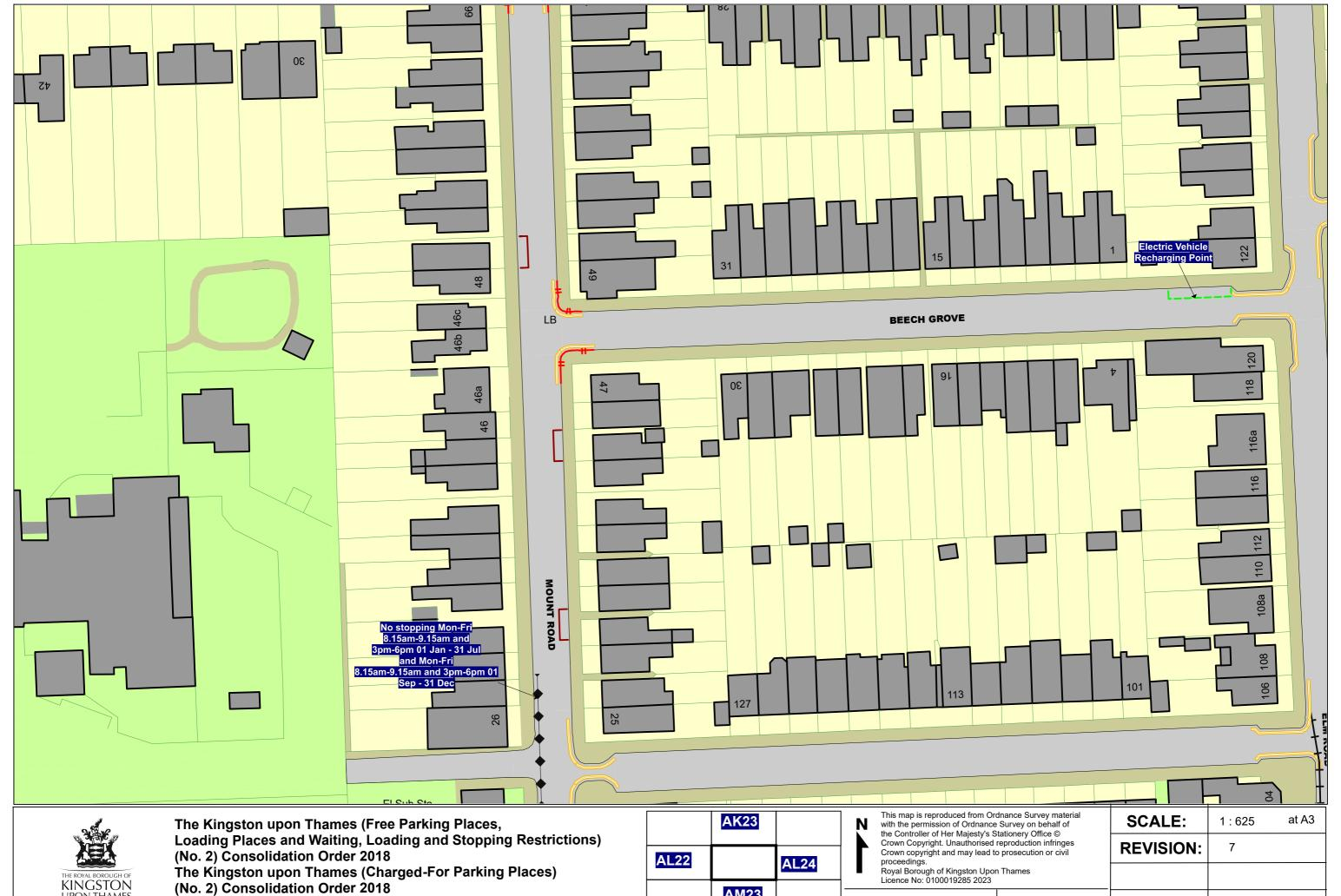
	AC16	
AD15		AD17
	AE16	

20/02/2023

Royal Borough of Kingston Upon Thames Licence No: 0100019285 2023

EFFECTIVE DATE:

SHEET: Tile Ref: AD16





STATUS: CONFIRMED

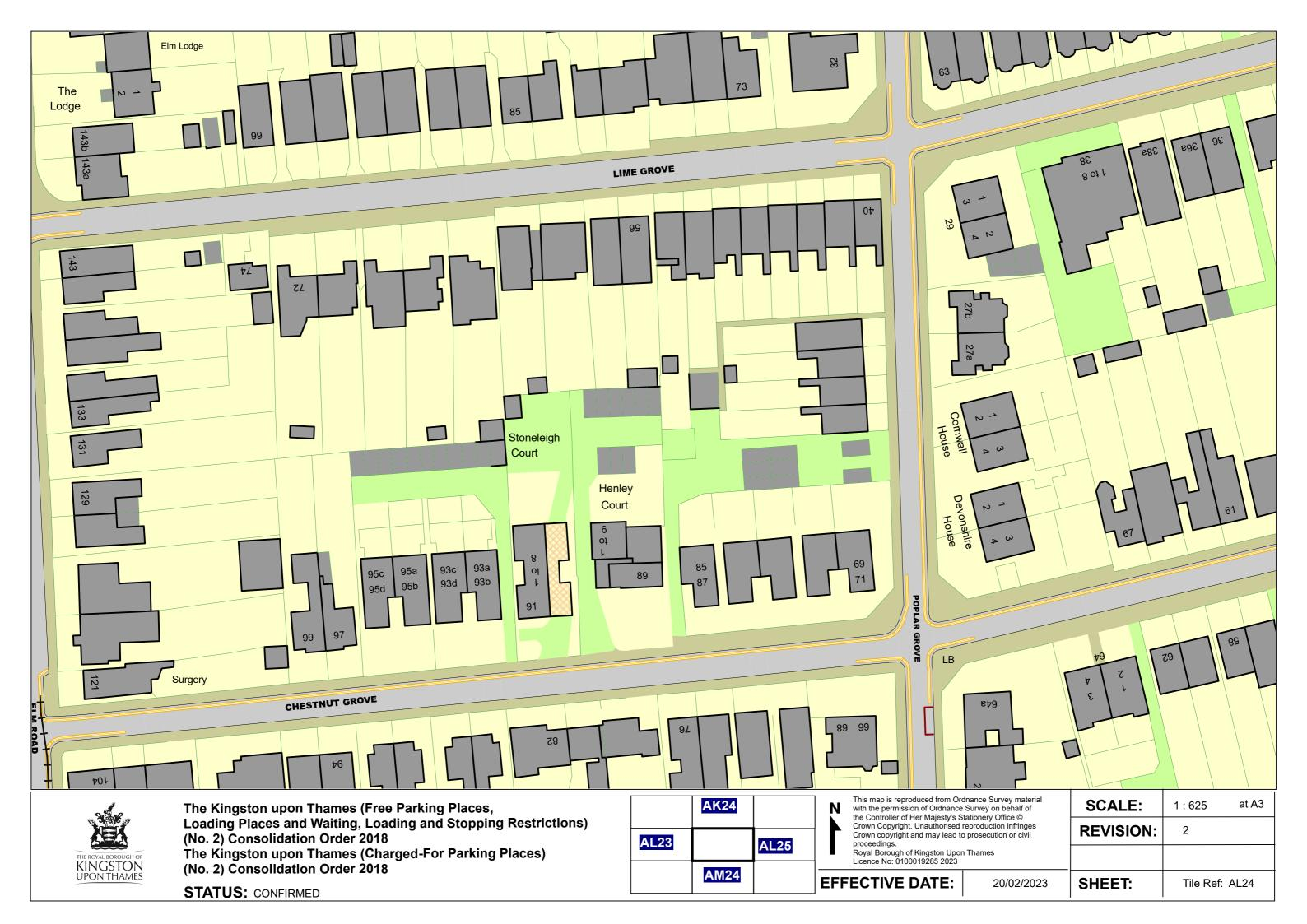
	AK23	
AL22		AL24
	AM23	

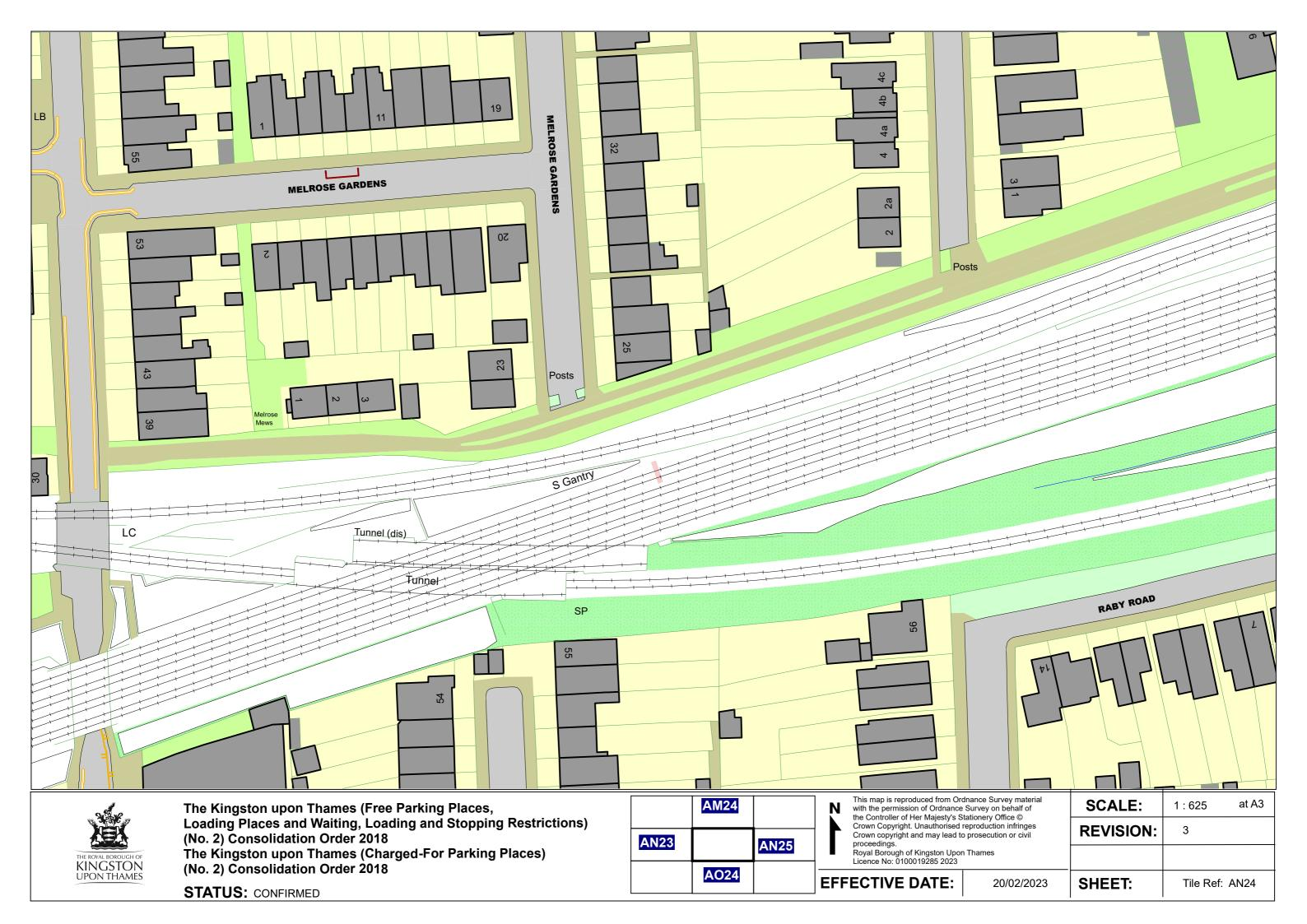
SHEET:

EFFECTIVE DATE:

20/02/2023

Tile Ref: AL23









The Kingston upon Thames (Free Parking Places, Loading Places and Waiting, Loading and Stopping Restrictions) (No. 2) Consolidation Order 2018 The Kingston upon Thames (Charged-For Parking Places) (No. 2) Consolidation Order 2018

STATUS: CONFIRMED

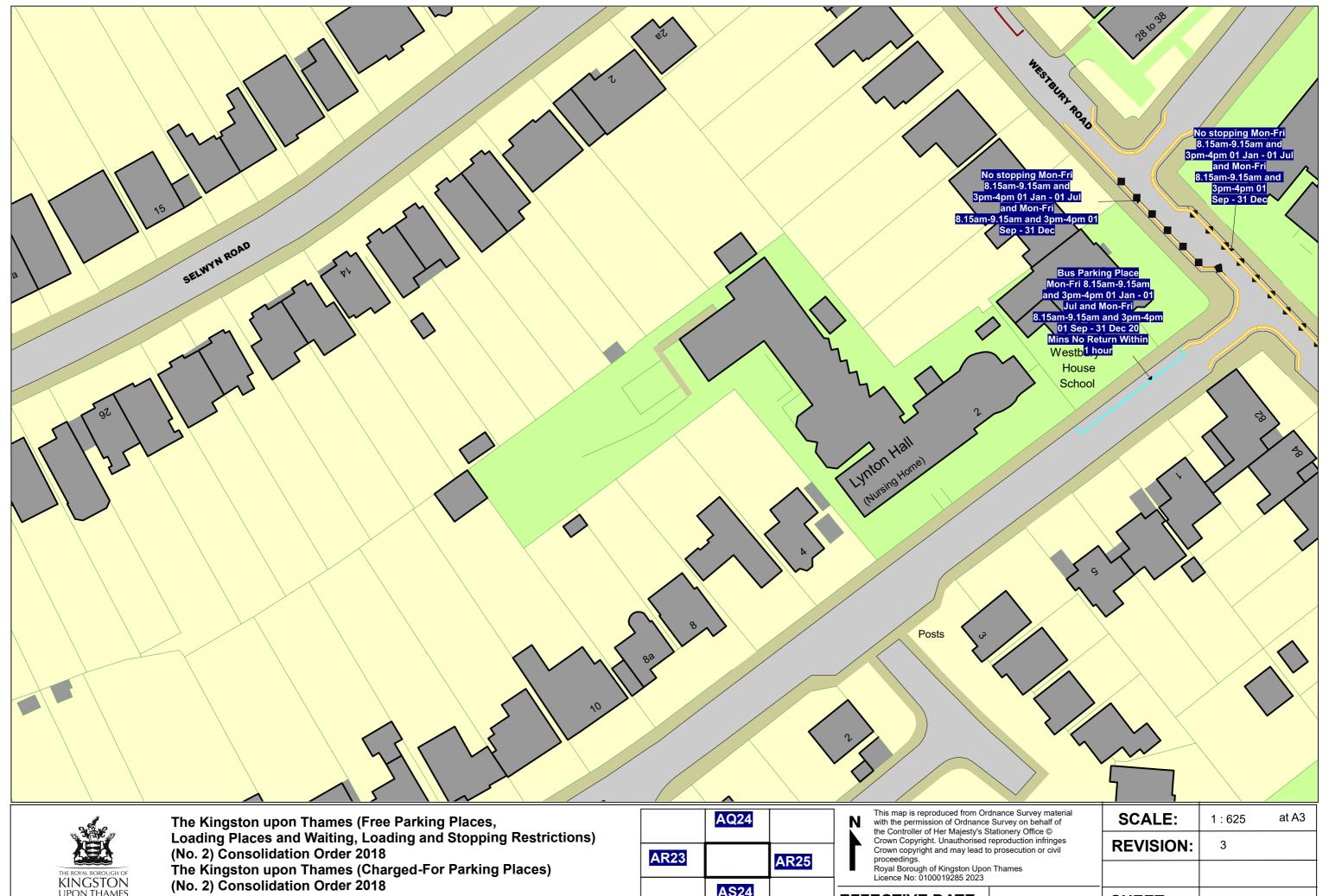
	AP24	
AQ23		AQ25
	AR24	

This map is reproduced from Ordnance Survey material with the permission of Ordnance Survey on behalf of the Controller of Her Majesty's Stationery Office © Crown Copyright. Unauthorised reproduction infringes Crown copyright and may lead to prosecution or civil

Royal Borough of Kingston Upon Thames Licence No: 0100019285 2023

REVISION:

EFFECTIVE DATE: 20/02/2023 SHEET: Tile Ref: AQ24





STATUS: CONFIRMED

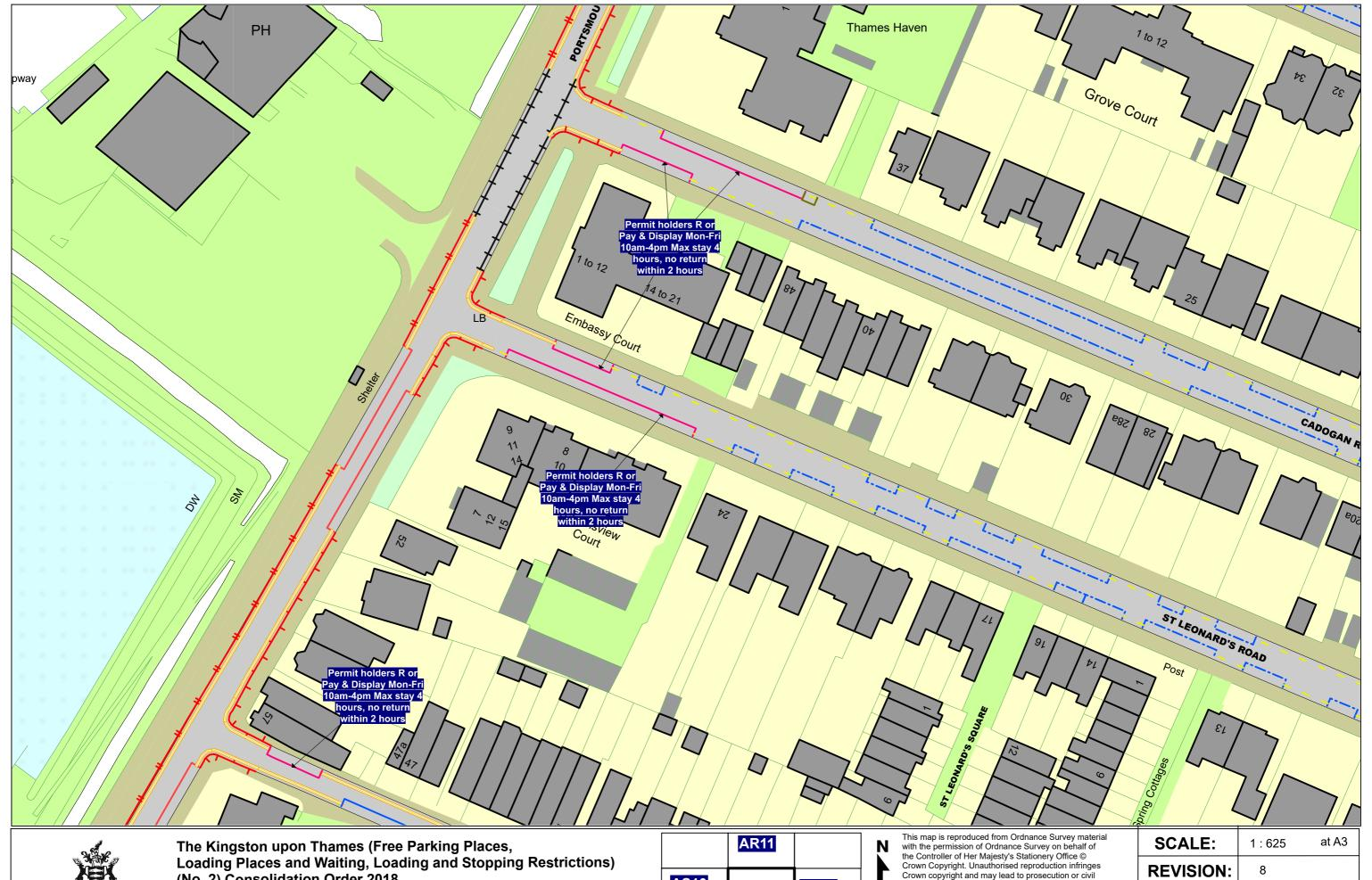
	AQ24	
AR23		AR25
	AS24	

Royal Borough of Kingston Upon Thames Licence No: 0100019285 2023

REVISION:	3
SHEET:	Tile Ref: AR24

EFFECTIVE DATE:

20/02/2023





(No. 2) Consolidation Order 2018

The Kingston upon Thames (Charged-For Parking Places) (No. 2) Consolidation Order 2018

STATUS: CONFIRMED

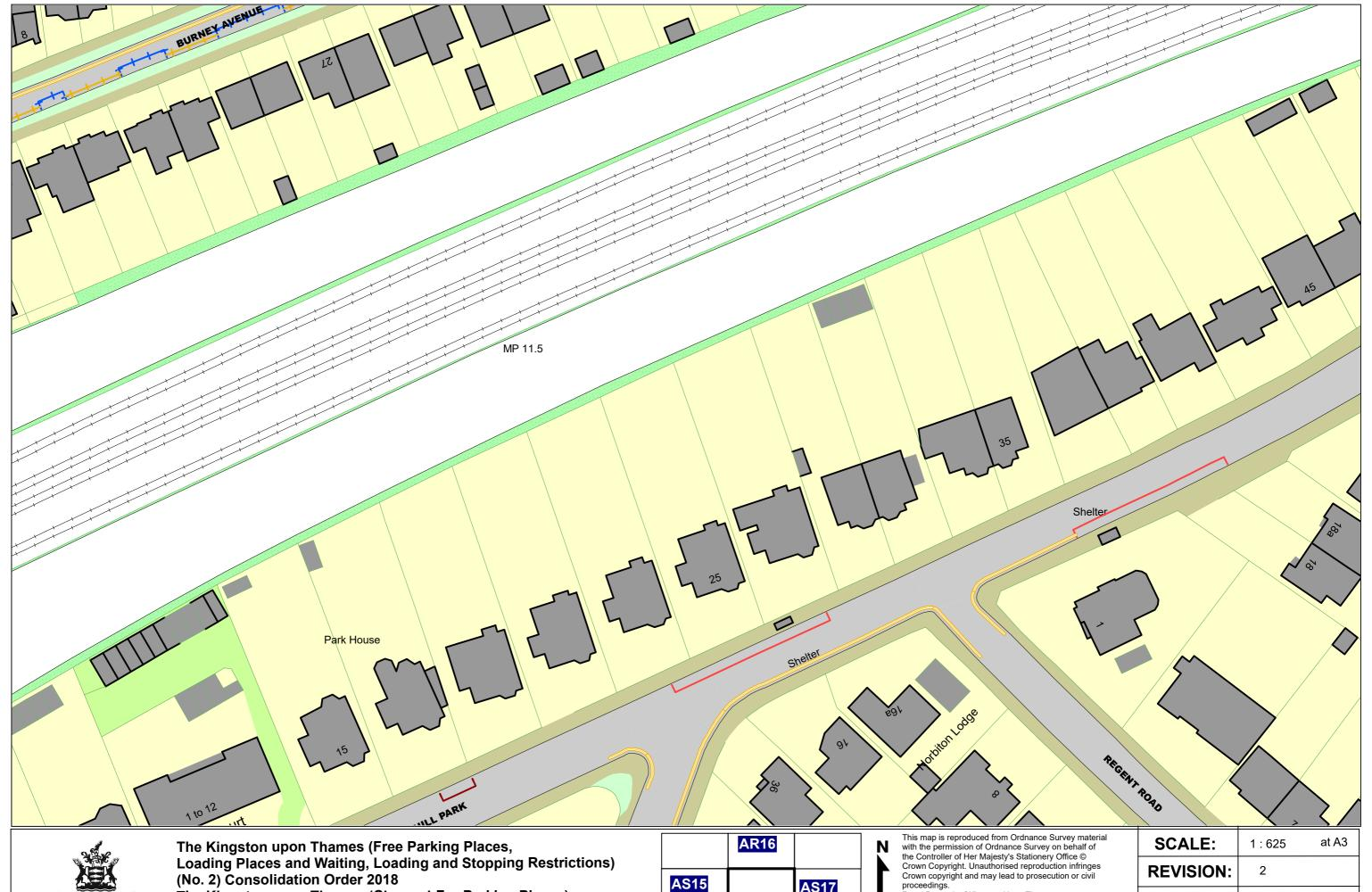
	AR11		
AS10		AS12	
	AT11		-

Crown Copyright. Unauthorised reproduction infringes Crown copyright and may lead to prosecution or civil

Royal Borough of Kingston Upon Thames Licence No: 0100019285 2023

EFFECTIVE DATE:

20/02/2023 SHEET: Tile Ref: AS11





The Kingston upon Thames (Charged-For Parking Places) (No. 2) Consolidation Order 2018

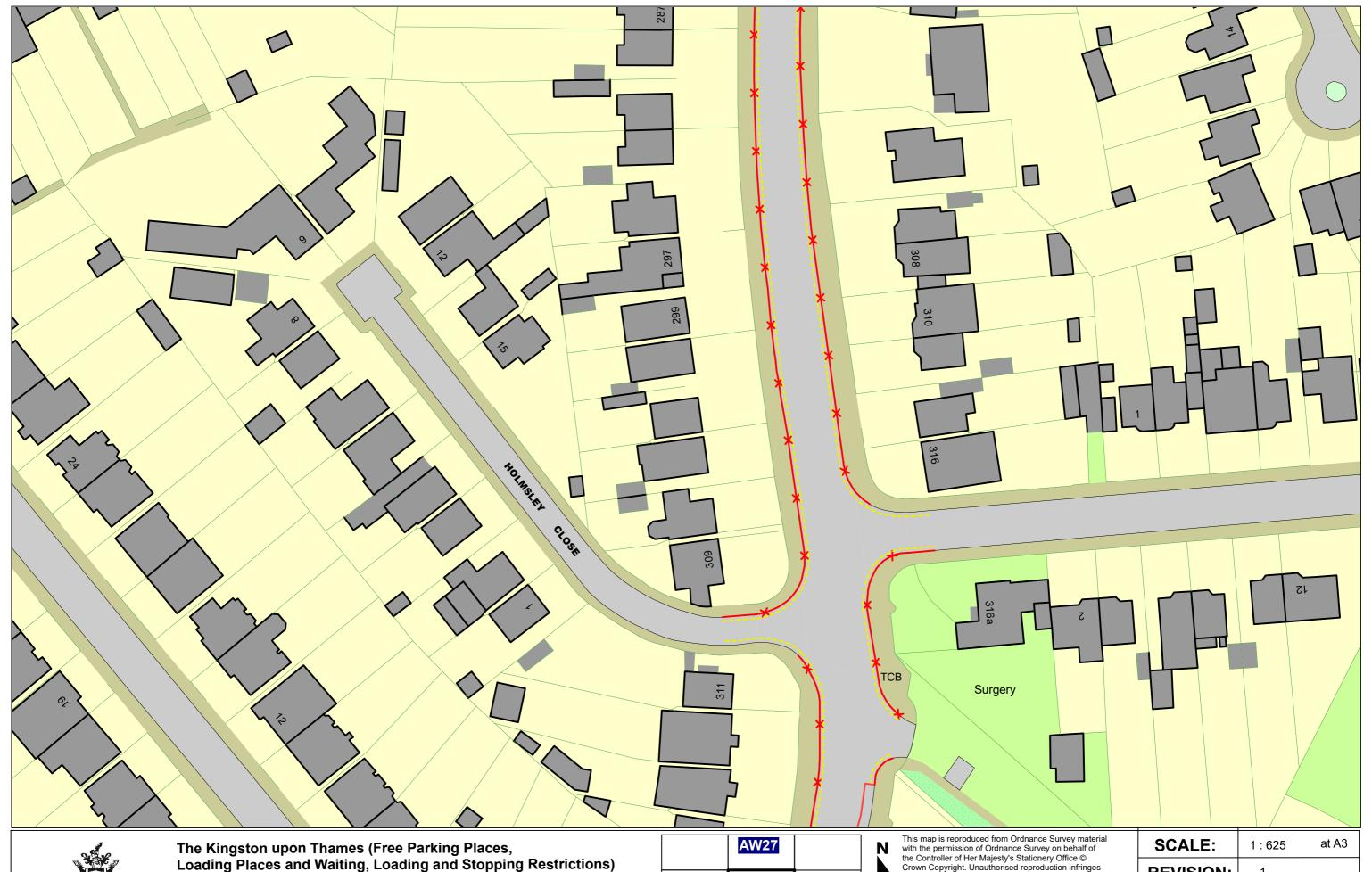
STATUS: CONFIRMED

		AR16	
A	S15		AS17
		AT16	

Royal Borough of Kingston Upon Thames Licence No: 0100019285 2023

EFFECTIVE DATE:

20/02/2023 SHEET: Tile Ref: AS16





The Kingston upon Thames (Free Parking Places, Loading Places and Waiting, Loading and Stopping Restrictions) (No. 2) Consolidation Order 2018 The Kingston upon Thames (Charged-For Parking Places) (No. 2) Consolidation Order 2018

STATUS: CONFIRMED

	AW27		
AX26		AX28	
	AY27		

This map is reproduced from Ordnance Survey material with the permission of Ordnance Survey on behalf of the Controller of Her Majesty's Stationery Office © Crown Copyright. Unauthorised reproduction infringes Crown copyright and may lead to prosecution or civil

Royal Borough of Kingston Upon Thames Licence No: 0100019285 2023

REVISION:

EFFECTIVE DATE:

20/02/2023 SHEET: Tile Ref: AX27





The Kingston upon Thames (Free Parking Places, Loading Places and Waiting, Loading and Stopping Restrictions) (No. 2) Consolidation Order 2018

The Kingston upon Thames (Charged-For Parking Places) (No. 2) Consolidation Order 2018

STATUS: CONFIRMED

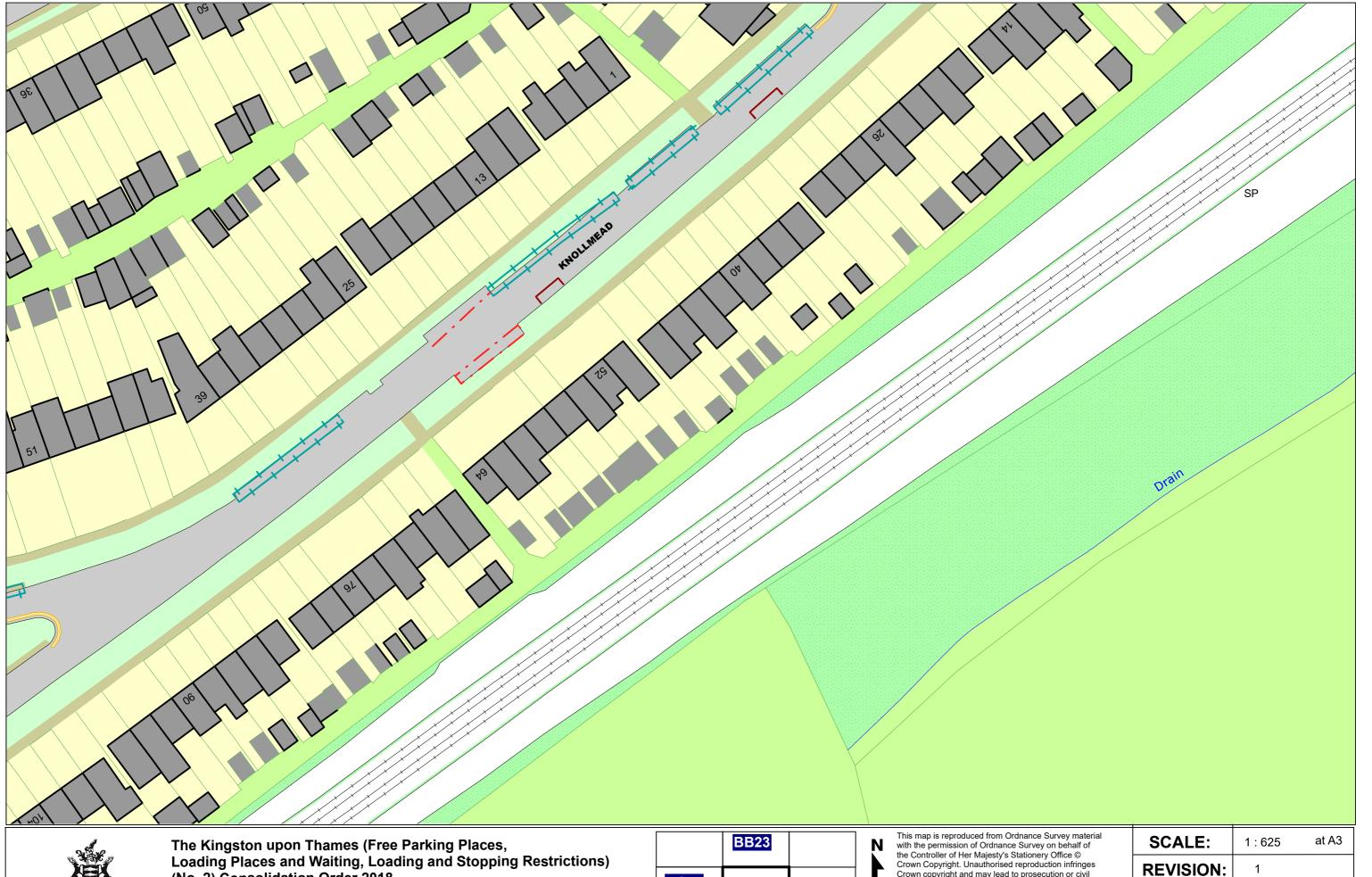
	AW31	
AX30		AX32
	AY31	

This map is reproduced from Ordnance Survey material with the permission of Ordnance Survey on behalf of the Controller of Her Majesty's Stationery Office © Crown Copyright. Unauthorised reproduction infringes Crown copyright and may lead to prosecution or civil
proceedings.
Royal Borough of Kingston Upon Thames Licence No: 0100019285 2023
LICCHOC 140. 0 1000 13200 2020

20/02/2023

EFFECTIVE DATE:

• • • • • • • • • • • • • • • • • • • •	
REVISION:	1
SHEET:	Tile Ref: AX31





(No. 2) Consolidation Order 2018

The Kingston upon Thames (Charged-For Parking Places) (No. 2) Consolidation Order 2018

STATUS: CONFIRMED

	BB23	
BC22		BC24
	BD23	

This map is reproduced from Ordnance Survey material with the permission of Ordnance Survey on behalf of the Controller of Her Majesty's Stationery Office © Crown Copyright. Unauthorised reproduction infringes Crown copyright and may lead to prosecution or civil

Royal Borough of Kingston Upon Thames Licence No: 0100019285 2023

SCALE:	1 : 625	at A3
REVISION:	1	
енеет.	Tilo Dof:	DC22

EFFECTIVE DATE: 20/02/2023 SHEET: Tile Ref: BC23





The Kingston upon Thames (Free Parking Places, Loading Places and Waiting, Loading and Stopping Restrictions) (No. 2) Consolidation Order 2018 The Kingston upon Thames (Charged-For Parking Places) (No. 2) Consolidation Order 2018

STATUS: CONFIRMED

	BD15	
BE14		BE16
	BF15	

This map is reproduced from Ordnance Survey material
with the permission of Ordnance Survey on behalf of
the Controller of Her Majesty's Stationery Office ©
Crown Copyright. Unauthorised reproduction infringes
Crown copyright and may lead to prosecution or civil
proceedings.
Povel Percusah of Kinggton Unon Thomas
Royal Borough of Kingston Upon Thames
Licence No: 0100019285 2023
2.0000 110. 01000 10200 2020

SCALE:	1 : 625	at A3
REVISION:	2	
SHEET:	Tile Ref:	BE15

EFFECTIVE DATE:

20/02/2023

Tile Ref: BE15





(No. 2) Consolidation Order 2018 The Kingston upon Thames (Charged-For Parking Places) (No. 2) Consolidation Order 2018

STATUS: CONFIRMED

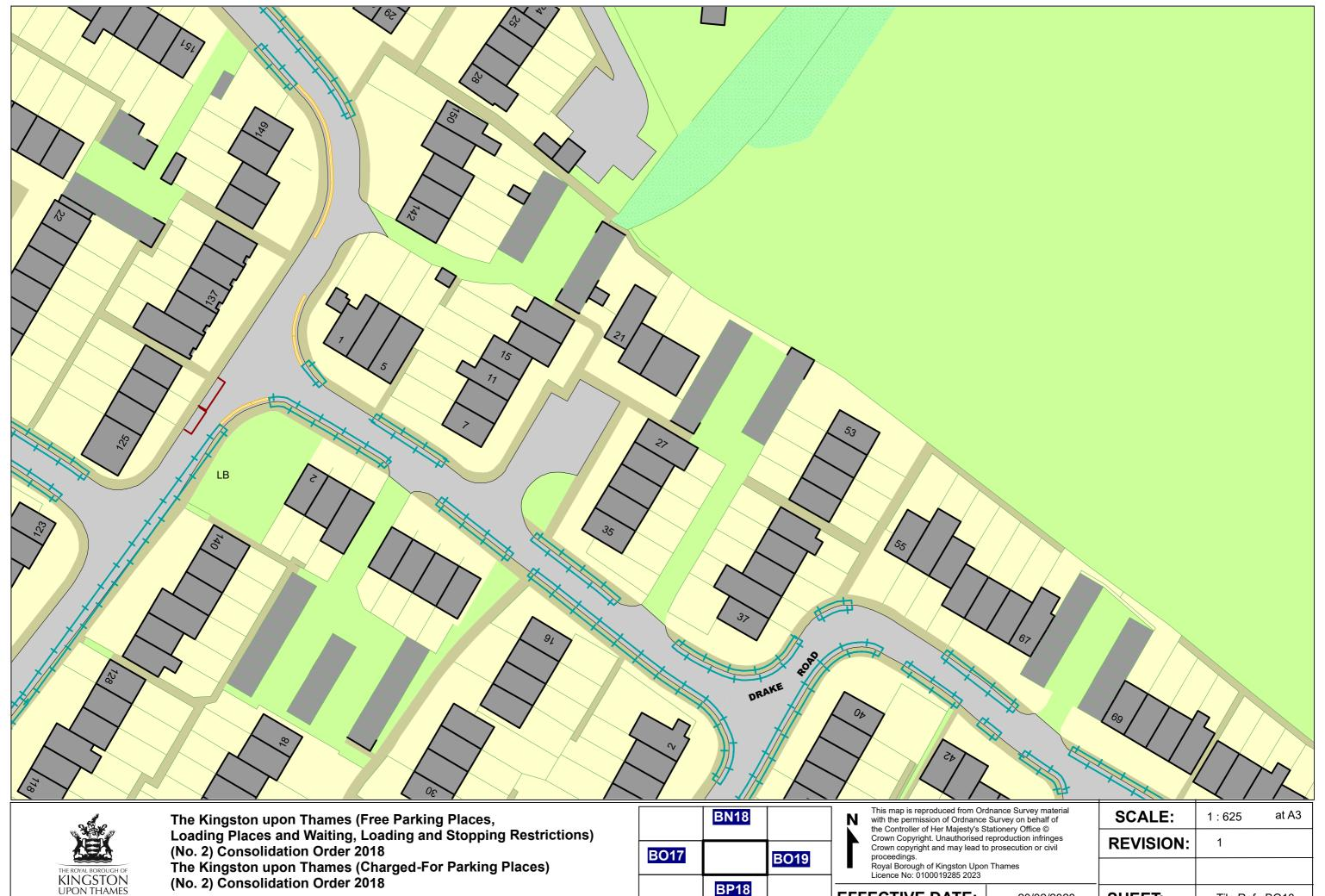
	BITT	
BO16		BO18
	BP17	

This map is reproduced from Ordnance Survey material with the permission of Ordnance Survey on behalf of the Controller of Her Majesty's Stationery Office © Crown Copyright. Unauthorised reproduction infringes Crown copyright and may lead to prosecution or civil

Royal Borough of Kingston Upon Thames Licence No: 0100019285 2023

REVISION:

EFFECTIVE DATE: 20/02/2023 SHEET: Tile Ref: BO17





STATUS: CONFIRMED

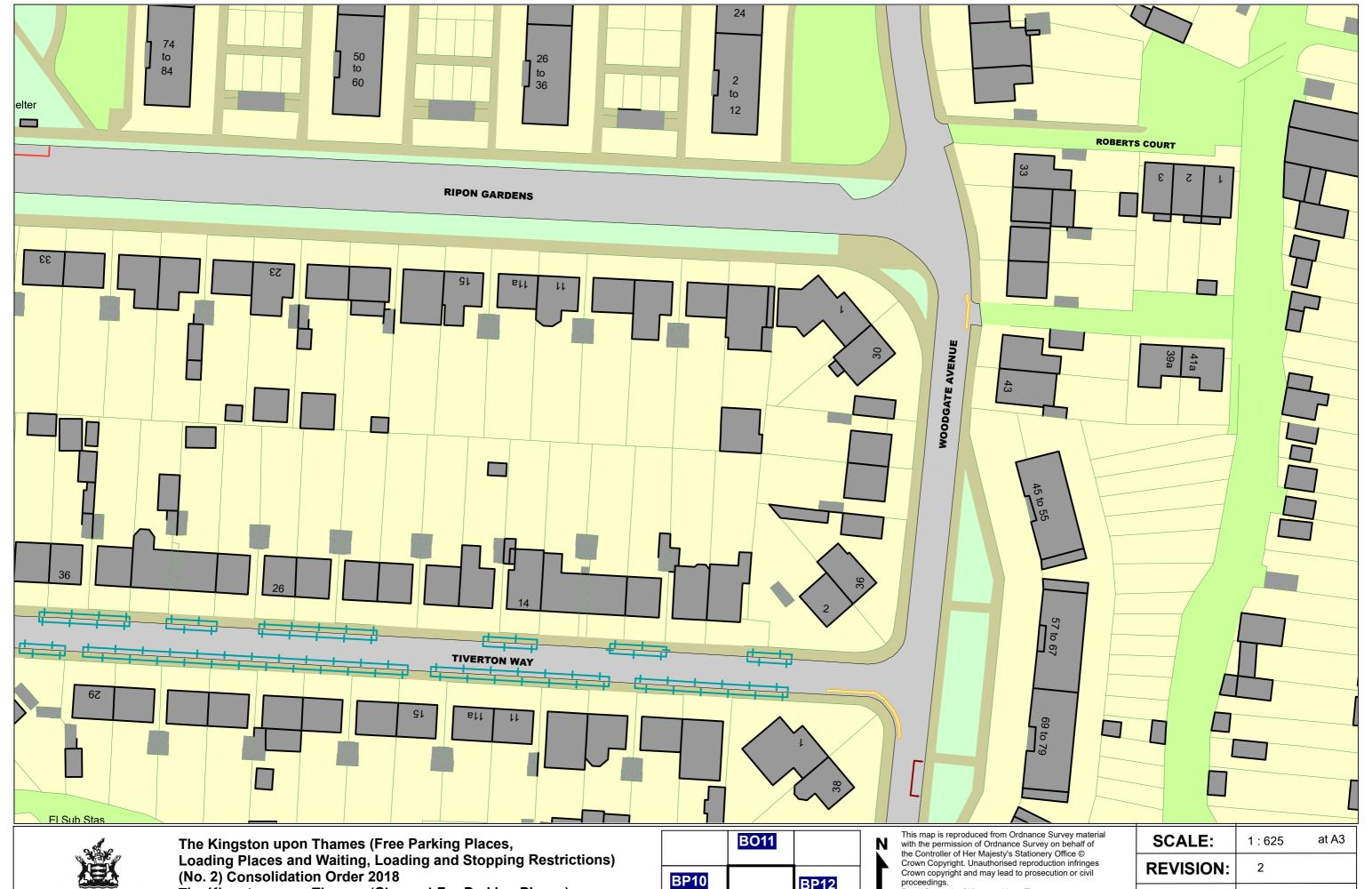
	BN18	
BO17		BO19
	BP18	

Royal Borough of Kingston Upon Thames Licence No: 0100019285 2023

EFFECTIVE DATE:

20/02/2023 SHEET:

Tile Ref: BO18



KINGSTON UPON THAMES

The Kingston upon Thames (Charged-For Parking Places) (No. 2) Consolidation Order 2018

STATUS: CONFIRMED

	BO11	
BP10		BP12
	BQ11	

Royal Borough of Kingston Upon Thames Licence No: 0100019285 2023

20/02/2023

EFFECTIVE DATE:

SHEET: Tile Ref: BP11

Map Legend

Order Items			No Loading		
	Doctors Bay		No Loading Mon-Sat 7am-10am and 4pm-7pm	— × — × —	Permit Holders Only Mon-Sat 8:30am-6:30pm and Sun 11am-5pm Zone B
	Ambulance Bay		No Loading 7am-midnight	•	Permit Holders Only Mon-Sat 8am-6:30pm Zone S
	Bus Parking Place	нининин	No Loading 7am-7pm		Permit Holders Only Mon-Fri 10am-3pm Zone N
	Car Club Bay Only Disabled Badge Holders Only		No Loading Mon-Sat 8:30am-6:30pm		Permit Holders Only Mon-Sat 8:30am-6:30pm Zone N
	Limited Waiting Bay		No Loading Morr-Sat 6.30am-6.30pm		remit noiders Only Mon-Sat 6.30am-6.30pm Zone N
	No Waiting		No Loading Mon-Fri 8am-9:30am and 4:30pm-6:30pm	•••••	Permit Holders Only Mon-Fri 8am-6:30pm Zone S
	No Waiting Mon-Sat 8:30am-6:30pm		No Loading Mon-Sat 8am-6:30pm		Permit Holders Only Mon-Fri 10am-3:30pm Zone B
++++++	No Waiting Mon-Fri 8:30am-6:30pm		· ·		Shared Use Bays
		-11 11 	No Loading At Any Time		Taxi Rank
	No Waiting Mon-Sat 8am-6:30pm		Loading Bay		Permit Holders B or Pay & Display Mon-Sat 8:30am-6:30pm max stay 4 hours, no return within 2 hours
	No Waiting 7am-7pm		Electric Vehicle Recharching Point		Permit Holders C or Pay & Display Mon-Sat 11am-2pm max stay 2 hours, no return within 2 hours
	No Waiting Mon-Sat 8:30am-10:30pm and Sun 11am-10:30pm		Motorcycle Parking Only Parking Bay		Permit Parking Areas
	No Waiting Mon-Fri 10am-3pm		Payment Parking		Pedestrian Zone No Waiting At Any Time
	No Waiting Mon-Sat 8:30am-6:30pm and Sun 11am-5pm		Permit Parking Bay		Experimental Orders (see label)
	No Waiting Mon-Sat 7am-7pm		Permit Holders Only Mon-Sat 8:30am-6:30pm Zone B	Inventory Items	
	No Waiting Mon-Fri 10am-4pm		Permit Holders Unly Mon-Fri 8:30am-6:30pm Zone V	+++++	No Stopping Mon-Fri 8am-4:30pm 01 Jan-31 Jul and 8am-4:30pm 01 Sept 31 Dec on School Entrance Markings
	No Waiting Mon-Fri 8am-6:30pm		Permit Holders Only Mon-Fri 8:30am-6:30pm Zone G	******	No Stopping on School Entrance Markings
	No Waiting Mon-Fri 8am-9:30am and 4:30pm-6:30pm		Permit Holders Only Mon-Sat 8am-6:30pm Zone T		Crossing
	No Waiting Mon-Fri 10am-3:30pm				Zebra Crossing 2 Wheel Footway Parking
	No Waiting Man Sat 11 am 20m		Permit Holders Only Mon-Fri 10am-4pm Zone R		Bus Stop/Stand
	No Waiting Mon-Sat 11am-2pm		Permit Holders Only Mon-Sat 8:30am-6:30pm Zone G1		Box Junction
	No Waiting At Any Time		·		Cycle Stand

The Royal Borough of Kingston upon Thames (Free Parking Places, Loading Places and Waiting, Loading and Stopping Restrictions) Consolidation Order 2018



ORDER TITLES:

Certain restrictions have been individually labelled on map schedules

Updated version comes into effect on 25 October 2021

The Royal Borough of Kingston upon Thames (Charged-for Parking Places) Consolidation Order 2018