

SITE ASSESSMENT - Burlington Retail Park (St. James)

Address: Burlington Road, New Malden, KT3 4PA

Area: 1.24 Ha

Site Reference: SA 089

Current Use Proposed Use

Retail Park, Car Park

Mixed Use including Commercial, Residential (162 units if 100% residential)

Current Vulnerability Classification	Proposed Vulnerability Classification		
Less Vulnerable	More Vulnerable		

Current Risk Summary						
Fluvial / Tidal		Groundwater				
FZ2	25.87	% of Site	<25	2.65	% of Site	
FZ3a	0.19	% of Site	25-50	39.6	% of Site	
FZ3b	0.19	% of Site	50-75	57.75	% of Site	
Surface Water		>75	0	% of Site		
1 in 30	0.09	% of Site	Artificial			
1 in 100	2.13	% of Site	Reservoir	N	At risk?	
1 in 1000	35.2	% of Site	Canal	N	At risk?	
Sewer Flooding		Town Centre				
No. Inc	cidents	105	Y/N N		١	

Flood Defences
The site is not in an area benefitting from flood defences.

Flood Warning Area

The EA Flood Warning Service is available in the north-east corner and southern part of the site.

FLUVIAL / TIDAL

Risk Assessment (Defended)					
Parameter	FZ3b	FZ3a	*FZ3a+CC	Units	
Speed of inundation	N/A	N/A	N/A	Hrs	
Min. Depth	N/A	N/A	N/A	m	
Max. Depth	N/A	N/A	N/A	m	
Max. Velocity	N/A	N/A	N/A	m/s	
Max Flood Level	N/A	N/A	N/A	m AOD	
Max Ground Level	N/A	N/A	N/A	m AOD	
Min Ground Level	N/A	N/A	N/A	m AOD	
Max Flood Hazard	N/A	N/A	N/A	N/A	
Duration of Flood	N/A	N/A	N/A	Hrs	

* The +20% Climate Change Allowance event is reviewed

The +20% Chillate Change Allowance event is reviewed						
Risk Assessment (Undefended)						
Parameter	FZ3b	FZ3a	*FZ3a+CC	Units		
Speed of inundation	N/A	N/A	N/A	Hrs		
Min. Depth	N/A	N/A	N/A	m		
Max. Depth	N/A	N/A	N/A	m		
Max. Velocity	N/A	N/A	N/A	m/s		
Max. Hazard	N/A	N/A	N/A	N/A		
Duration of Flood	N/A	N/A	N/A	Hrs		

Risk Assessment Parameter 1 in 30 1 in 100 1 in 1000* Units Min. Depth 0.00-0.15 | 0.00-0.15 m N/A 0.30-0.60 | 0.60-0.90 Max. Depth m Max. Velocity N/A 0.25-0.50 0.50-1.00 m/s N/A 1.25-2.00 | 1.25-2.00 Max. Hazard N/A

*The 1 in 1000 annual probability extent represents the potential climate change adjusted impact of current risk

Description of Flood Mechanism

- A small extent of flooding is predicted along the southern section of Albert Road, which forms the western border of the site.
- Climate change is predicted to increase the extent of flooding within the site. Surface water is predicted to pool in the northern section of the site in the 1 in 1000 year flood event.
- Climate change is predicted to increase the max flood depth / hazard.

Description of Flood Mechanism

- The Beverley Brook flows directly along the eastern border of the site. It is culverted along the south-east border.
- Although the eastern border of the site is at risk of flooding in the 1 in 100 year event, only a very small amount extends within the site boundary. This is the same for the climate change scenario. However, only the 1 in 100 + 20% scenario was available so is likely an underestimation of the fluvial flood risk to the site with climate change.
- The eastern border and the north east section of the site are located within Flood Zone 2.

Figure 1 - Fluvial Flood Depth Map

Site Access / Egress

Safe access / egress routes should be directed away from the eastern border to areas where there is no risk of flooding.

Mitigation / FRA Requirements

- Development should be directed away from the eastern border of the site.
- Self-contained residential basements and bedrooms at basement level will not permitted (SFRA Level 2 Report mitigation requirement numbers 4.10).
- See SFRA Level 2 Report mitigation requirement numbers 4.2, 4.4 and 4.5 for further development stipulations.
- Applicant must consult with the EA to confirm that the lifetime of the culvert surpasses the lifetime of the development.
- See Level 2 Report mitigation requirement number 4.8 for Main River stipulations.
- Develop a Flood Emergency and Evacuation Plan for the site.

Figure 2 - Fluvial Flood Hazard Map

SURFACE WATER

Site Access / Egress

Site access / egress routes should be directed toward the north-west corner of the site where there is a lower risk of flooding.

Figure 3 - RoFSW Flood Depth Map

Mitigation - Flood Risk Requirements

- Developments should be directed to areas of lower flood risk and directed away from the south-eastern corner of the site.
- See SFRA Level 2 Report mitigation requirement numbers 4.2, 4.3, 4.5, 4.6 for further development stipulations.

Figure 4 - RoFSW Flood Hazard Map

Mitigation - Surface Water Drainage

- A Kingston SuDS Proforma must be submitted with the planning application.
- Developments should apply the Sustainable Drainage Hierarchy set out in Policy SI13 of the London Plan.
- Ground investigations are required to confirm whether infiltration based SuDS are suitable.

July 2022 v1.1 Page 1 of 4



Page 2 of 4

SITE ASSESSMENT - Burlington Retail Park (St. James)

SEWER

Risk Assessment

- The majority of the site falls within a postcode area where there are 105 reported flood incidents from sewer flooding.
- A very small area in the south section of the site is within a postcode that has 65 sewer flood incident reports.
- The site is likely served by surface water sewers located along

Albert Road and Burlington Road.

Figure 5 - Thames Water Sewer Flood Map

Mitigation Requirements

- Applicant must consult with TWUL to confirm if the site has historically flooded.
- If historic flooding has occurred, the applicant must show how this risk will be managed for the lifetime of the development.

GROUNDWATER

Risk Assessment

- The eastern half of the site is classified as having 50-75% susceptibility to groundwater flooding, while the western half of the site is classified as having 25-50% susceptibility to groundwater flooding.
- The site is underlain by London Clay bedrock geology. The site is underlain by the Kempton Park Gravel member superficial deposits, except for the northwest corner of the site.

Figure 6 - Areas Susceptible to Groundwater Flooding Map

Mitigation Requirements

- Applicant should carry out a screening study (as a minimum) to establish if there are any subterranean flood risk issues that may require further investigation.
- If there is a potential level of impact, mitigation actions must be proposed.
- Must be prepared by a chartered professional or specialist.

ARTIFICIAL Risk Assessment

This site is not risk of flooding from reservoirs.

Figure 7 - Outline Reservoir Flood Map

Mitigation Requirements

No mitigation required.

PLANNING CONSIDERATIONS

A. Can the development be future proofed for climate change considerations?

- Yes. By directing development away from the eastern border and the north-east corner to areas of lower flood risk.
- See SFRA Level 2 Report mitigation requirement numbers 4.3 and 4.4 for the required finished floor levels and flood resistant / resilient building stipulations.

B. Can the development be designed safe throughout its lifetime without increasing flood risk elsewhere?

- Yes. The development must use surface water drainage techniques to manage surface water runoff onsite through above ground attenuation. Green drainage infrastructure should be prioritised to provide wider ecological / biodiversity benefits as per London Plan Policy SI 13.
- See SFRA Level 2 Report mitigation requirement number 4.5 for compensatory flood storage stipulations.
- By ensuring that the lifetime of the Beverley Brook culvert surpasses the lifetime of the development.

C. What is the cumulative impact of the development land use change and will flood risk increase?

- The development land use is changing from 'Less Vulnerable' to 'More Vulnerable'. Residential uses are being proposed.
- The site is currently a brownfield site with hardstanding areas and little green space. This offers an opportunity to improve flood attenuation through new development.
- Development must mitigate any increase in impermeable area to the site with flood plain compensation and runoff storage to prevent any increase in impermeable area coverage on site will increase surface water runoff and flood risk if not managed properly.

D. How can the development reduce risk overall?

- Directing development away from the south-eastern corner and centre of the site.
- Include SuDS to manage surface water runoff and reduce runoff rates to comply with Policy DM 4 in Kingston's Core Strategy.
- By complying with SFRA Level 2 Report mitigation requirement numbers 4.3, 4.4 and 4.5.

E. Will development require a flood risk permit/watercourse consent?

• Yes. See Level 2 Report mitigation requirement number 4.8 for Main River stipulations.

F. Is the Exception Test required?

- The Exception Test may be required for 'More Vulnerable' development along the eastern border of the site (Flood Zone 3a).
- It can be passed if the development can be made safe throughout its lifetime across the site without increasing flood risk overall with appropriate SuDS and flood storage compensation measures implemented (see Mitigation - Surface Water Drainage and Mitigation - Flood Risk Requirements boxes).

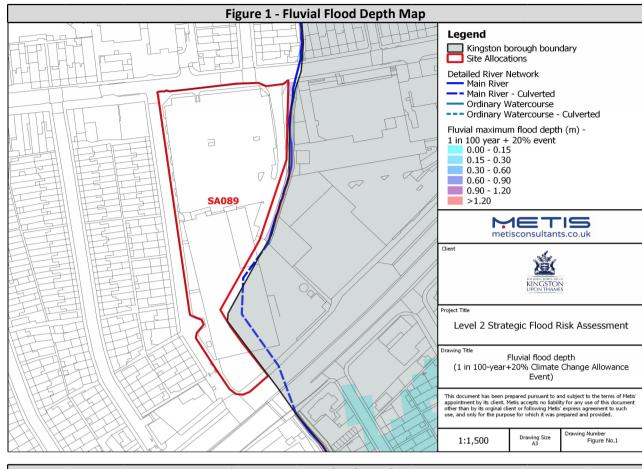
G. What are the delivery challenges in developing at this site in terms of passing the Exception Test?

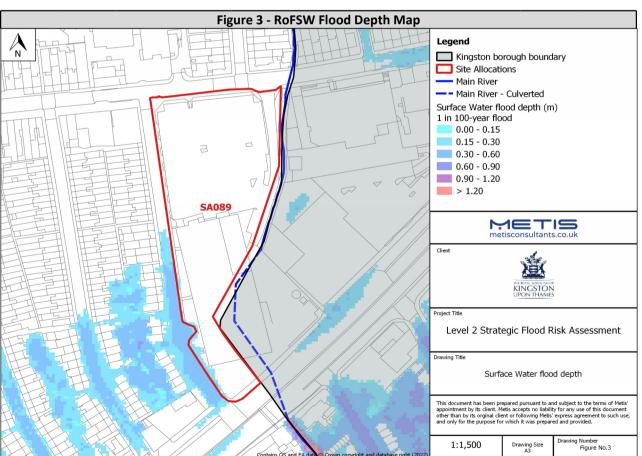
- Any new development must be set back by 8m from the bank of the Beverley Brook (see mitigation requirement number 4.8)
- Additional flood modelling may be required to assess the flood depths in the 1 in 100 year + 35% climate change scenario.

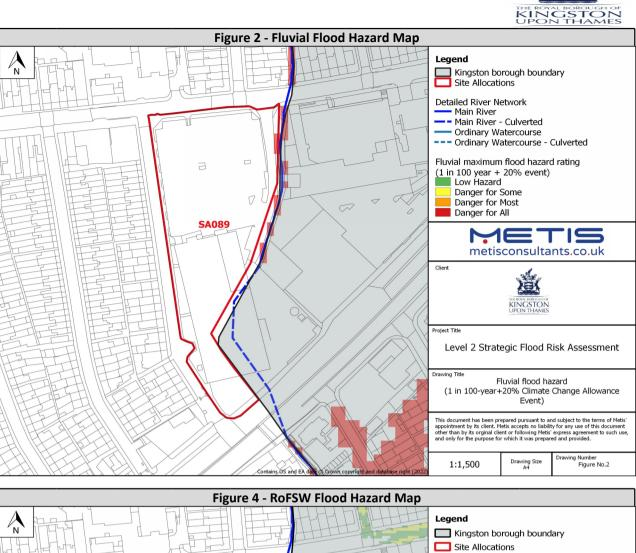
Safety of Development

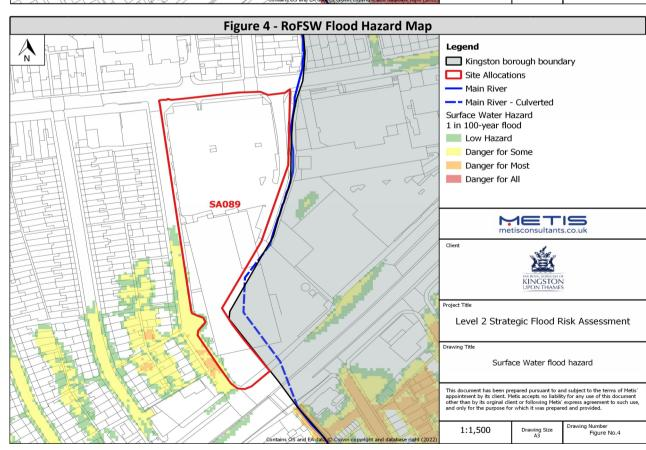
July 2022 v1.1





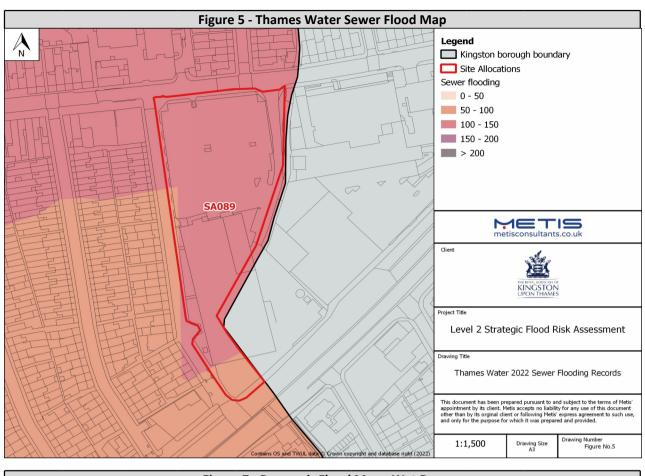


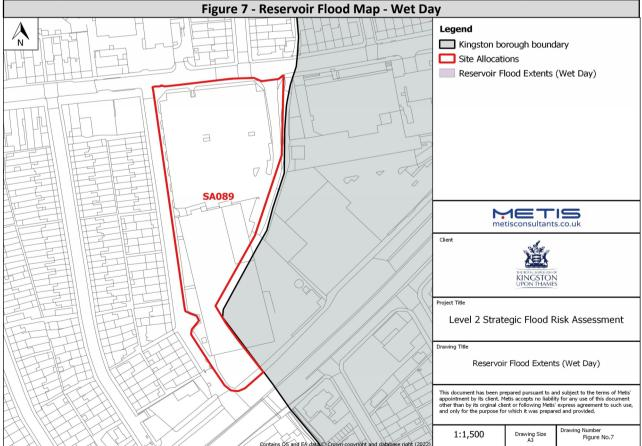


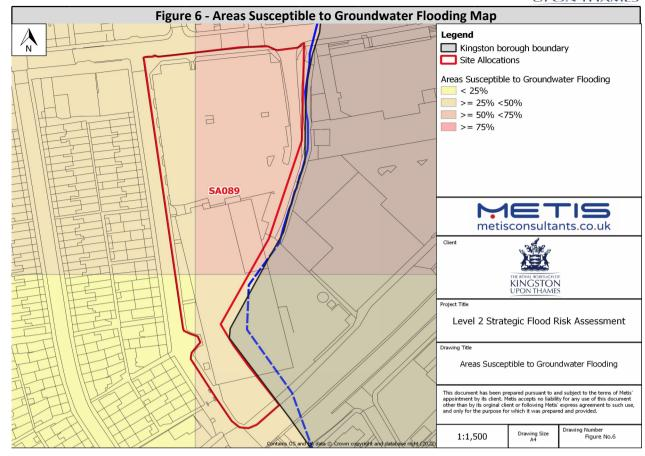


July 2022 v1.1 Page 3 of 4









July 2022 v1.1 Page 4 of 4