

SITE ASSESSMENT - Guildhall

Address: High Street, Kingston, KT1 1EU
Area: 1.26 Ha
Site Reference: SA 019

Current Use Proposed Use

Council Offices, Civic Residential (177 units assuming 100% residential). Guildhall Building 1 must be conserved.

| Current Vulnerability Classification | Proposed Vulnerability Classification |
|--------------------------------------|---------------------------------------|
| Less Vulnerable | More Vulnerable |

| Current Risk Summary | | | | | |
|----------------------|--------|-------------|------------|-----------|-----------|
| Fluvial / Tidal | | Groundwater | | | |
| FZ2 | 100 | % of Site | <25 | 1.1 | % of Site |
| FZ3a | 81.5 | % of Site | 25-50 | 22.1 | % of Site |
| FZ3b | 4.4 | % of Site | 50-75 | 76.8 | % of Site |
| Surface Water | | >75 | 0 | % of Site | |
| 1 in 30* | 1.4 | % of Site | Artificial | | |
| 1 in 100* | 20.2 | % of Site | Reservoir | Υ | At risk? |
| 1in 1000* | 43.1 | % of Site | Canal | N | At risk? |
| Sewer Flooding | | Town Centre | | | |
| No. Inc | idents | 65-84 | Y/N Y | | 1 |

| Flood Defences | | | | |
|----------------------------|--|--|--|--|
| The site is not in an area | | | | |
| benefitting from flood | | | | |
| defences. | | | | |

Flood Warning Area

The EA Flood Warning Service is available at this site.

FLUVIAL / TIDAL

| Risk Assessment (Defended) - River Thames | | | | |
|---|------|------|----------|-------|
| Parameter | FZ3b | FZ3a | *FZ3a+CC | Units |
| Speed of inundation | N/A | N/A | N/D | Hrs |
| Min. Depth | N/A | N/A | 0.154 | m |
| Max. Depth | N/A | N/A | 1.97 | m |
| Max. Velocity | N/A | N/A | 0.36 | m/s |
| Max Flood Level | N/A | N/A | 8.51 | m AOD |
| Max Ground Level | N/A | N/A | 8.57 | m AOD |
| Min Ground Level | N/A | N/A | 5.76 | m AOD |
| Max Flood Hazard | N/A | N/A | 2.17 | N/A |
| Duration of Flood | N/A | N/A | N/D | Hrs |

* The +35% Climate Change Allowance event (upper end allowance extreme case) is reviewed

| The 19970 chinate change 7 mowance event (apper tha anovance extreme case) is reviewed | | | | | |
|--|------|-------|----------|-------|--|
| Risk Assessment (Undefended) - Hogsmill | | | | | |
| Parameter | FZ3b | FZ3a | *FZ3a+CC | Units | |
| Speed of inundation | N/D | 10.25 | 5 | Hrs | |
| Min. Depth | 0 | 0 | 0 | m | |
| Max. Depth | 3.22 | 3.6 | 4.26 | m | |
| Max. Velocity | 1.80 | 1.88 | 1.71 | m/s | |
| Max. Hazard | 8.31 | 9.29 | 10.07 | N/A | |
| Duration of Flood | N/D | >23 | >23 | Hrs | |

Risk Assessment 1 in 30 1 in 100 1 in 1000* Units Parameter Min. Depth 0 0 m 0.60-0.90 >1.20 >1.20 Max. Depth m Max. Velocity 1.00-2.00 >2.00 >2.00 m/s >2.00 >2.00 Max. Hazard 1.25-2.00 N/A

*1 in 1000 year flood extent represents the potential climate change adjusted impact of current risk

Description of Flood Mechanism

- The south east of the site is at risk of surface water flooding.
- Surface water flows along the Hogsmill River channel and enters the site from the south east corner.
- Climate change is predicted to increase the extent of flood risk within the site, with surface water surrounding the site.

Description of Flood Mechanism

- The site is at risk of flooding from the River Thames and the Hogsmill River.
- The Hogsmill River presents the highest risk to the site as it flows directly through the site.
- The River Thames, which is located 0.2 km from the western boundary of the site also presents a risk to the site.
- Flooding originating from the Hogsmill inundates the site from the south east, covering most of the site.
- The flood extent for the climate change scenario covers the entire site. The flood hazard and depth is also expected to increase.
- Figures 1 and 2 show the fluvial flood risk from the Hogsmill River.

Note: EA are due to update River Thames model

Figure 1 - Fluvial Flood Depth Map

Site Access / Egress

Safe refuge areas should be provided on site to account for the predicted impact of climate change on flooding at the site.

Mitigation / FRA Requirements

- Only water compatible or essential uses (subject to the Exception Test) are permitted in FZ3b i.e. along the banks of the Hogsmill River in the centre of the site. Development in this area which is located above the design flood level is still designated as fucntional floodplain.
- Self-contained basement dwellings and bedrooms are not permitted in FZ2 (the entire site). See SFRA Level 2 Report mitigation
- requirement number 4.10 for additional basement stipulations.
- See SFRA Level 2 Report mitigation requirement number 4.8 for Main River stipulations.
- See SFRA Level 2 Report mitigation requirement numbers 4.3, 4.4, 4.5 and 4.6 for further development stipulations.
- Develop a Flood Emergency and Evacuation Plan for the site.
- Site users should be signed up to the EA's Flood Warning Service.

Figure 2 - Fluvial Flood Hazard Map

SURFACE WATER

Site Access / Egress

Safe refuge areas should be provided on site to account for the predicted impact of climate change on flooding at the site.

Figure 3 - RoFSW Flood Depth Map

Mitigation - Flood Risk Requirements

- Developments should be restricted to areas of lower flood risk and directed away from the south-eastern corner of the site.
- See SFRA Level 2 Report mitigation requirement numbers 4.2, 4.3, 4.5, 4.6 for further development stipulations.

Figure 4 - RoFSW Flood Hazard Map

Mitigation - Surface Water Drainage

- A Kingston SuDS Proforma must be submitted with the planning application.
- Developments should apply the
 Sustainable Drainage Hierarchy set out in
 Policy SI13 of the London Plan.
- Ground investigations are required to confirm whether infiltration based SuDS are suitable.

July 2022 v1.1 Page 1 of 4



SITE ASSESSMENT - Guildhall

SEWER

Risk Assessment

• This site is located between two 4 digit postcodes, KT1 1 which has 65 recorded sewer flood incidents and KT1 2 which has 84.

Figure 5 - Thames Water Sewer Flood Map

Mitigation Requirements

- Applicant must consult with TWUL to confirm if the development site has historically flooded.
- Where historic flooding has occurred, the applicant must show how this risk will be managed for the lifetime of the development.

GROUNDWATER Risk Assessment

• The majority of the site is located within an area classified as having 50-75%

• The southern section of the site also has area classified as having 25-50% groundwater susceptibility.

Figure 6 - Areas Susceptible to Groundwater Flooding Map

susceptibility to groundwater flooding.

Mitigation Requirements

- Applicant should carry out a screening study (as a minimum) to establish if there are any subterranean flood risk issues that may require further investigation.
- If there is a potential impact, mitigation actions must be proposed.
- Must be prepared by a chartered professional or specialist.

ARTIFICIAL

Risk Assessment

- The site is at risk from a number of reservoirs including the Hampton (Grand Junction, Stain Hill, Sunnyside), Island Barn, Queen Elizabeth II, Queen Mother, Staines (North & South), Walton (Bessborough & Knight), and Wraysbury reservoirs.
- If any of these reservoirs breach on a wet day i.e. when the local rivers are at capacity, the site will be at risk of flooding.

Figure 7 - Outline Reservoir Flood Map

Mitigation Requirements

- Propose appropriate and proportionate risk management measures.
- A suitable emergency response plan should be put in place, including an emergency warning system in the event of a reservoir flooding incident.
- Local Authority Emergency Planning Officers must be consulted to create a reservoir failure emergency and evacuation plan.

PLANNING CONSIDERATIONS

Safety of Development

A. Can the development be future proofed for climate change considerations?

- Restrict development from FZ3b in the centre of the site.
- Yes. See SFRA Level 2 Report mitigation requirement numbers 4.2 and 4.4 for the required finished floor levels and flood resistant / resilient building stipulations.

B. Can the development be designed safe throughout its lifetime without increasing flood risk elsewhere?

- Yes. The development must use surface water drainage techniques to manage surface water runoff onsite through above ground SuDS and / or below ground attenuation. Green drainage infrastructure should be prioritised to provide wider ecological / biodiversity benefits as per London Plan Policy SI 13.
- See SFRA Level 2 Report mitigation requirement numbers 4.5 and 4.6 for compensatory flood storage and void stipulations.

C. What is the cumulative impact of the development land use change and will flood risk increase?

- The development land use is changing from the 'Less Vulnerable' to 'More Vulnerable' classification. The site is proposed to be used for residential purposes.
- The site is currently a brownfield site with hardstanding areas and little green space. This offers an opportunity to improve flood attenuation through the new development.
- Development must mitigate any increase in impermeable area to the site with flood plain compensation and runoff storage to prevent any increase in flood risk. An increase in impermeable area coverage on site will increase surface water runoff and flood risk if not managed properly.

D. How can the development reduce risk overall?

- Directing development away from the south-eastern corner and centre of the site.
- Include SuDS to manage surface water runoff and reduce runoff rates to comply with Policy DM 4 in Kingston's Core Strategy.
- By complying with SFRA Level 2 Report mitigation requirement numbers 4.2, 4.4 and 4.5.

E. Will development require a flood risk permit/watercourse consent?

• Yes. The site is within 8m of a Main River (Hogsmill River) so requires a flood risk activity permit in addition to planning permission.

F. Is the Exception Test required?

• Yes. The Exception Test is required for the site area located in Flood Zone 3a (most of the site). It can be passed by making the site safe throughout its lifetime without increasing flood risk elsewhere (see questions A, B, and C).

G. What are delivery challenges in developing at this site in terms of passing the Exception Test?

- Any new development must be set back by 8m from the bank of the Hogsmill River.
- Due to the high flood levels predicted for the 1 in 100 year + CC event, achieving the required finished floor levels may not be feasible (see SFRA requirement 4.3).
- A large proportion of the site requires flood compensation storage which may not be feasible given the volume-for-volume /level- for- level stipulation. (See SFRA Level 2 Report mitigation requirement number 4.5).

July 2022 v1.1 Page 2 of 4

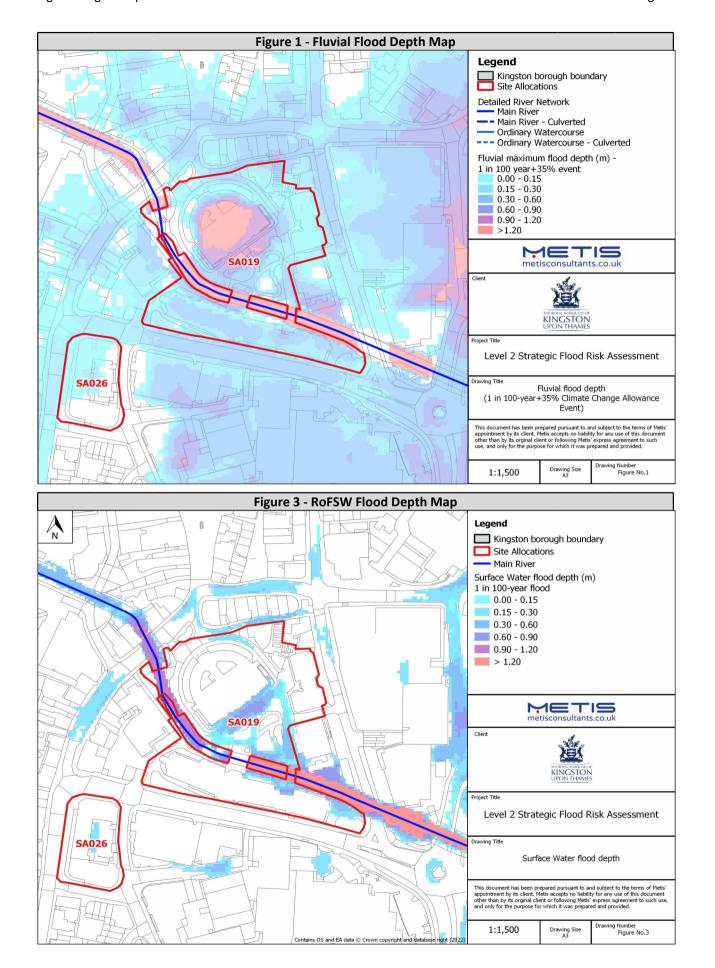


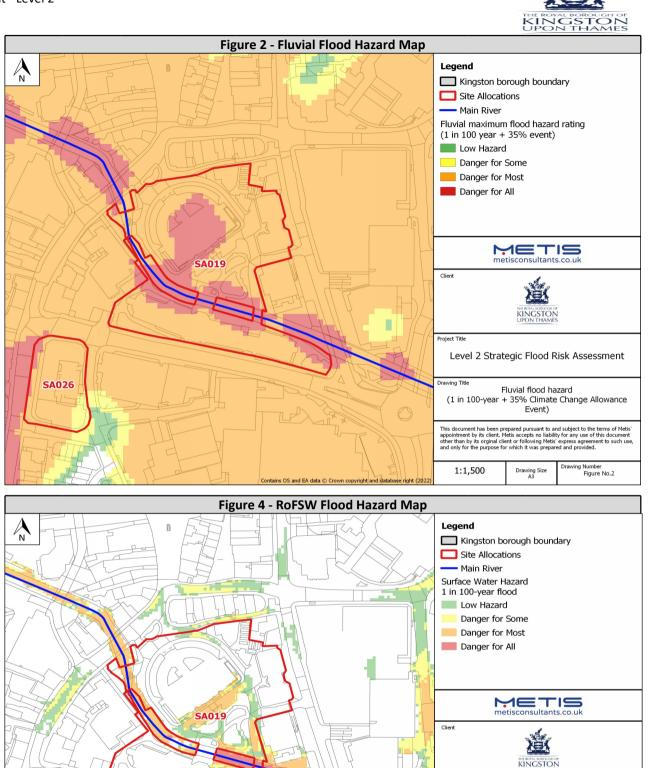
Level 2 Strategic Flood Risk Assessment

Surface Water flood hazard

This document has been prepared pursuant to and subject to the terms of Metis' appointment by its client. Metis accepts no liability for any use of this document other than by its original client or following Metis' express agreement to such use, and only for the purpose for which it was prepared and provided.

Drawing Size

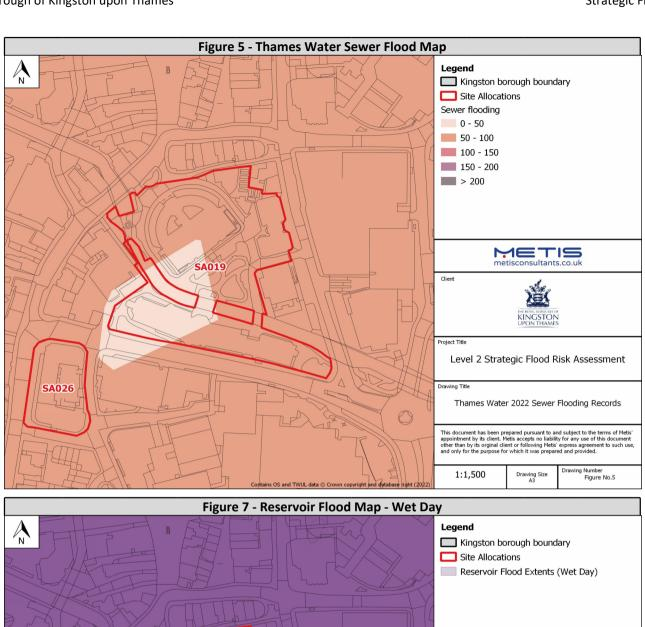


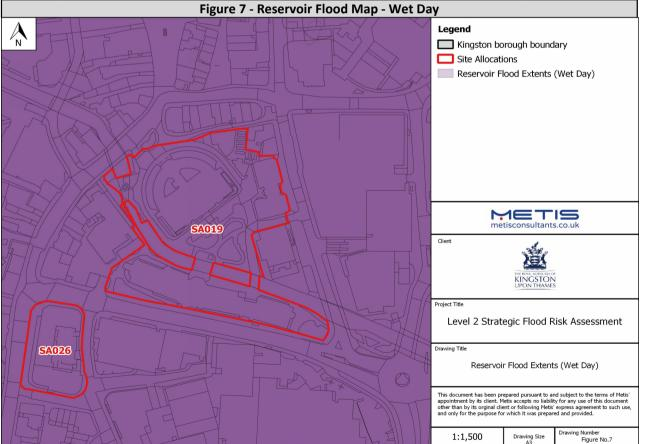


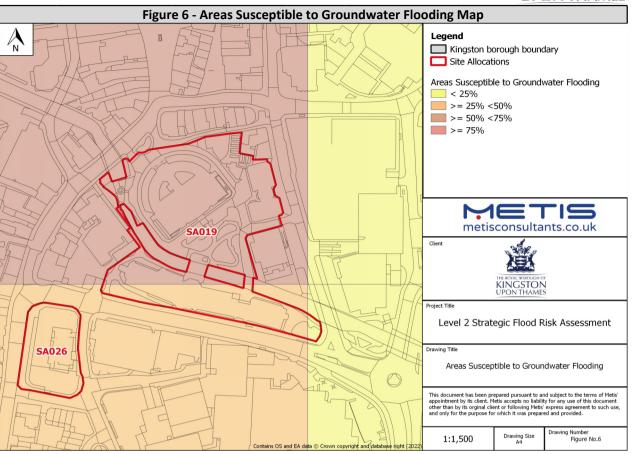
Page 3 of 4

SA026









July 2022 v1.1 Page 4 of 4