TOWN AND COUNTRY PLANNING (GENERAL PERMITTED DEVELOPMENT) ORDER 2015 AS AMENDED ("the GPDO")

DIRECTION MADE UNDER ARTICLE 4(1)

WHEREAS the Royal Borough of Kingston upon Thames being the appropriate local planning authority within the meaning of Article 4(4) of the GPDO is satisfied that it is expedient that development of the description set out in the Schedule below should not be carried out on the land ("the said land") shown outlined in red on the attached maps being:

- 1. Kingston Town Centre;
- 2. Surbiton District Centre;
- 3. New Malden District Centre;
- 4. Tolworth District Centre;
- 5. Barwell Business Park SIL;
- 6. Chessington Industrial Area SIL;
- 7. St Johns Industrial Area LSIS;
- 8. Cambridge Road and Hampden Road LSIS;
- 9. Silverglade Business Park LSIS;
- 10. Red Lion Road LSIS;
- 11. Fairfield Trade Park LSIS;
- 12. Canbury Park LSIS;
- 13. London Road LSIS;
- 14. St George Industrial Estate LSIS;
- 15. Tudor Drive Local Centre;
- 16. Richmond Road Local Centre;
- 17. Kings Road Local Centre;
- 18. Kingston Vale Local Centre;
- 19. Crescent Road Local Centre;
- 20. Ewell Road Local Centre;
- 21. Kingston Hill and Park Road Local Centre;
- 22. Coombe Road Local Centre;
- 23. Cambridge Road Local Centre;
- 24. The Triangle Local Centre;
- 25. Kingston Road W Local Centre;
- 26. Kingston Road E Local Centre;
- 27. Burlington Road Local Centre;
- 28. South Lane Local Centre;
- 29. Chiltern Drive Local Centre:
- 30. Malden Manor Local Centre;
- 31. Plough Green Local Centre;
- 32. Ewell Road N Local Centre;
- 33. Berrylands Road Local Centre;
- 34. Villiers Avenue Local Centre;

- 35. Surbiton Road Local Centre;
- 36. Alexandra Drive Local Centre;
- 37. Ace of Spades Local Centre;
- 38. Hook Parade and Elm Road Local Centre; and
- 39. Chessington North Parade Local Centre

unless planning permission is granted therefor on an application made under Part 3 of the Town and Country Planning Act 1990

NOW THEREFORE the Council of the Royal Borough of Kingston upon Thames in pursuance of the power of the power conferred on it by Article 4(1) of the GPDO hereby directs that the permission granted by Article 3 of the GPDO shall not apply to development on the said land of the descriptions set out in the Schedule below

SCHEDULE

Development consisting of the change of use of a building and any land within its curtilage to a use falling within Class C3 (dwellings) of the Schedule to the Town and Country Planning (Use Classes Order) 1995 (as amended) from a use falling within Class E (commercial business and service uses) of that Schedule being development comprised within Class MA of Part 3 of Schedule 2 to the GPDO and not being development comprised within any other Class

THIS DIRECTION is made under Article 4(1) of the GPDO and shall come into force on the 1st day of August 2022

Made under the Common Seal of the Royal Borough of Kingston upon Thames this 30th day of July 2021

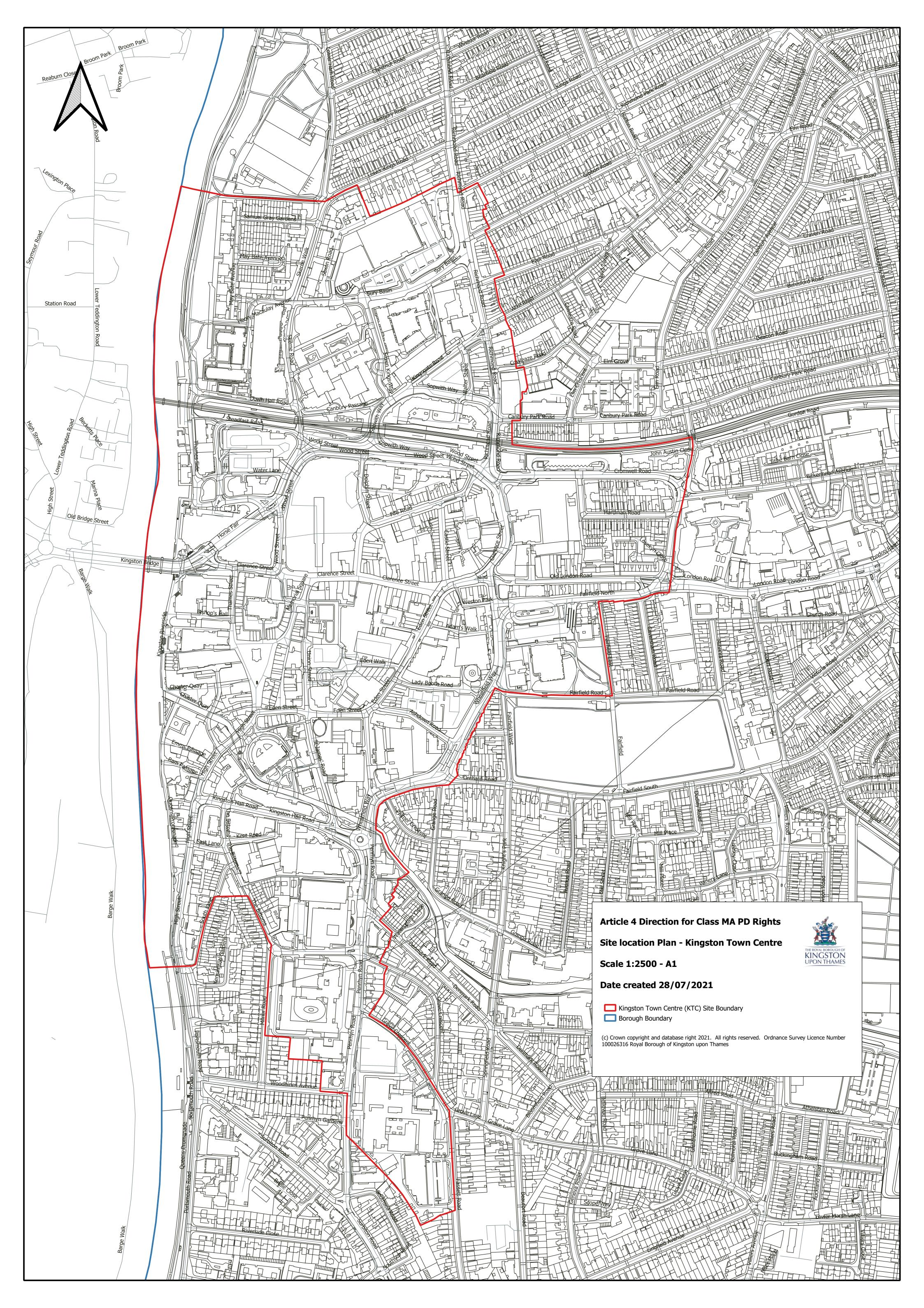
The Common Seal of the Royal Borough of Kingston upon Thames Was hereunto affixed in the presence of:

L.S.

Authorized signatory: G Bishop

Seal Register Number: L392

This Direction was confirmed by the Royal Borough of Kingston upon Thames on 18th July 2022





Article 4 Direction for Class MA PD Rights

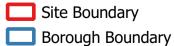
 \sim

S

Site location Plan - Surbiton District Centre

Scale 1:2500 - A2

Date created 28/07/2021



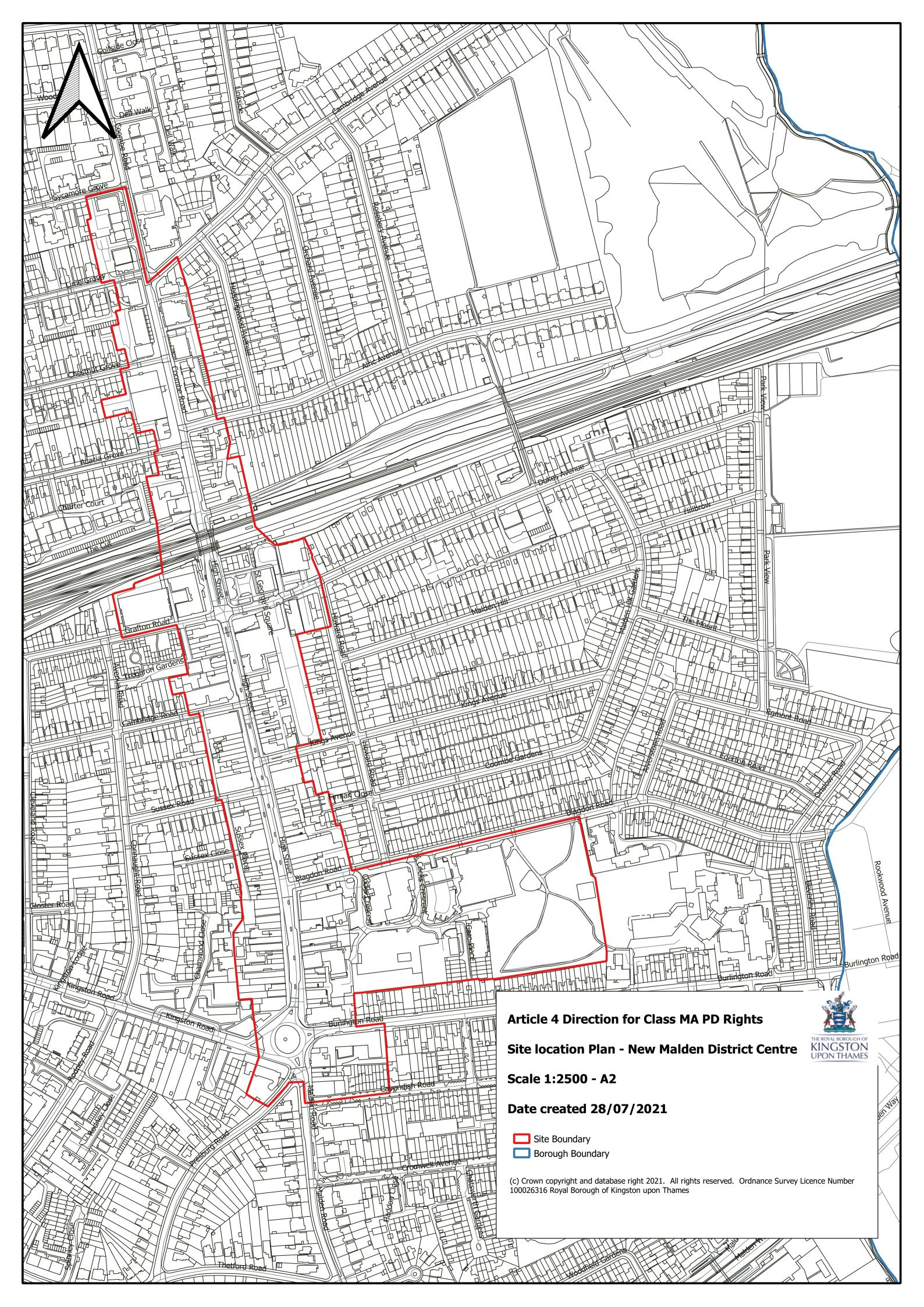
Lower Sand Hills

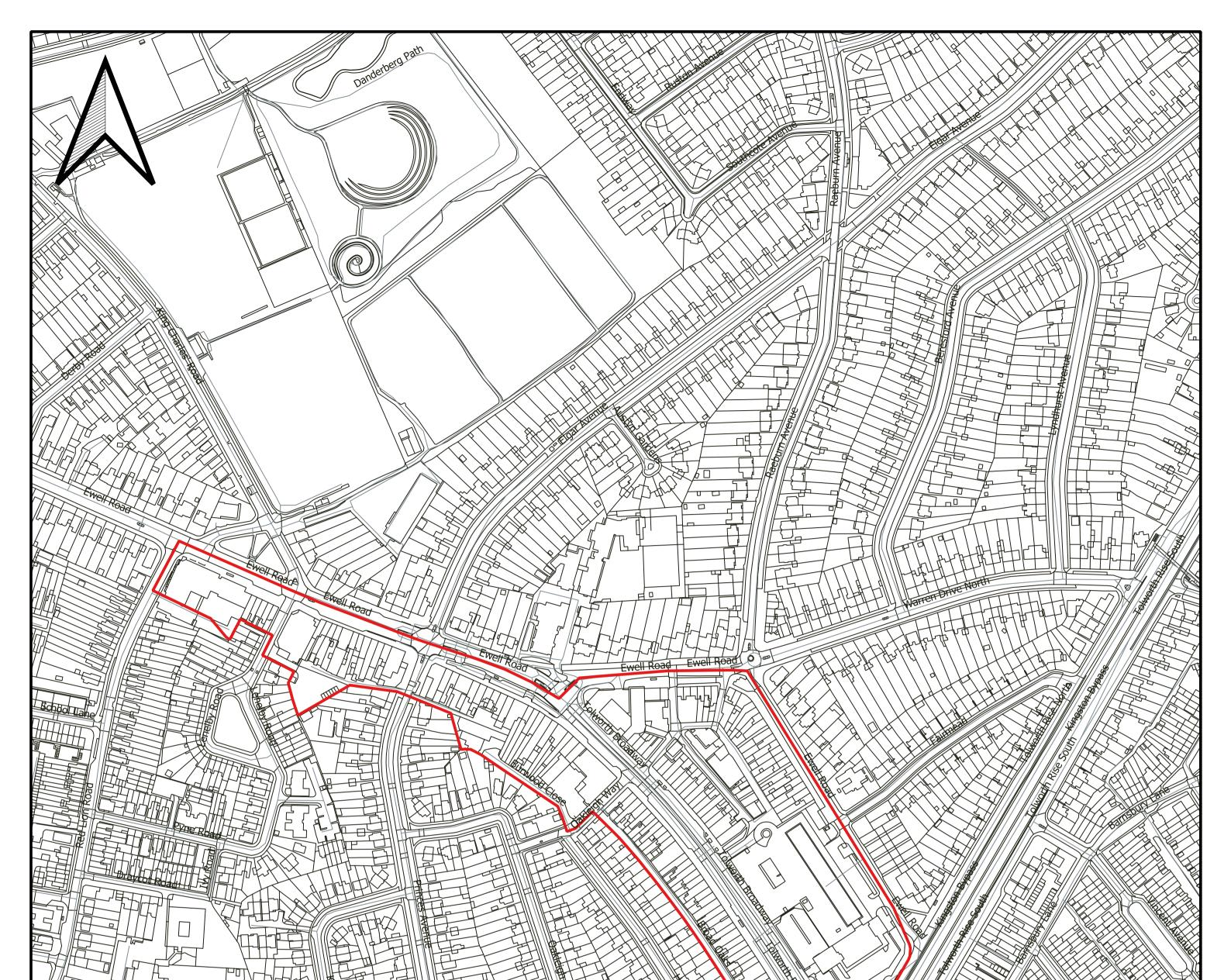
Lower-sand Hills

(c) Crown copyright and database right 2021. All rights reserved. Ordnance Survey Licence Number 100026316 Royal Borough of Kingston upon Thames

目

KINGSTON UPON THAMES







Site location Plan - Tolworth District Centre

Scale 1:2500 - A2

╶╁┫┼┍╅

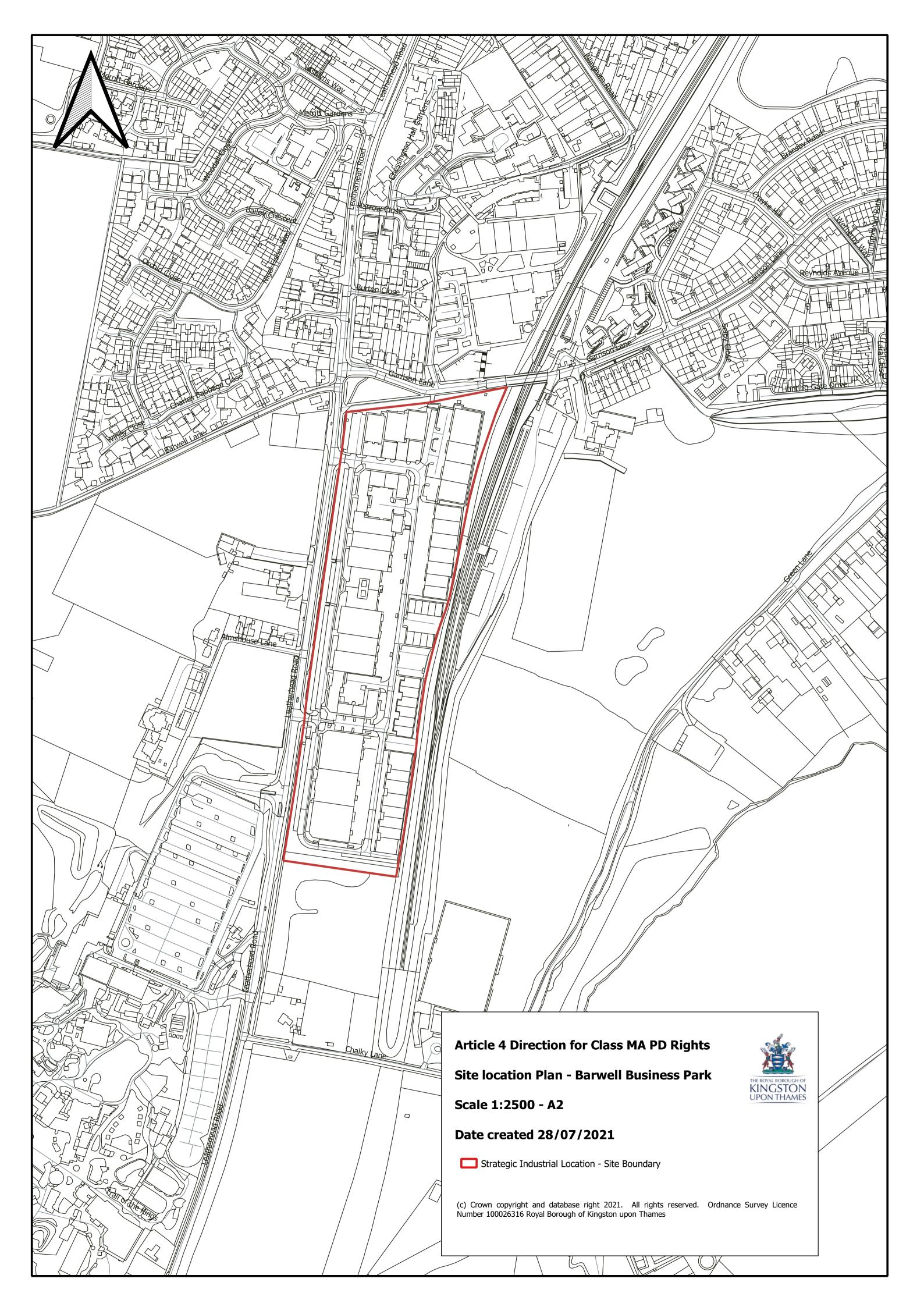
╈

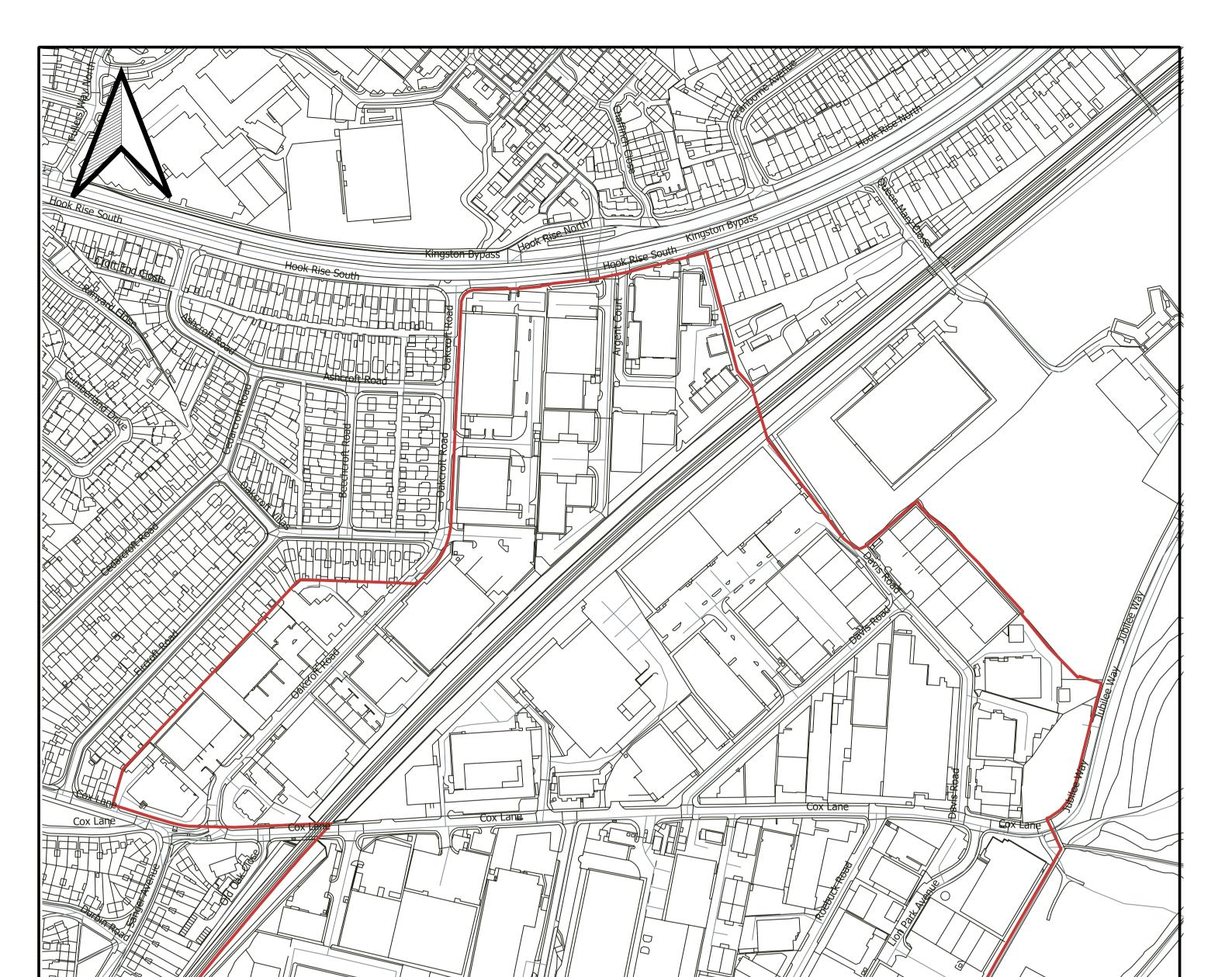
Date created 28/07/2021

Site BoundaryBorough Boundary

(c) Crown copyright and database right 2021. All rights reserved. Ordnance Survey Licence Number 100026316 Royal Borough of Kingston upon Thames

THE ROYAL BOROUGH OF KINGSTON UPON THAMES





 \square

世代世代

Щ

יםלי



Site location Plan - Chessington Industrial Area

Scale 1:2500 - A2

Date created 28/07/2021

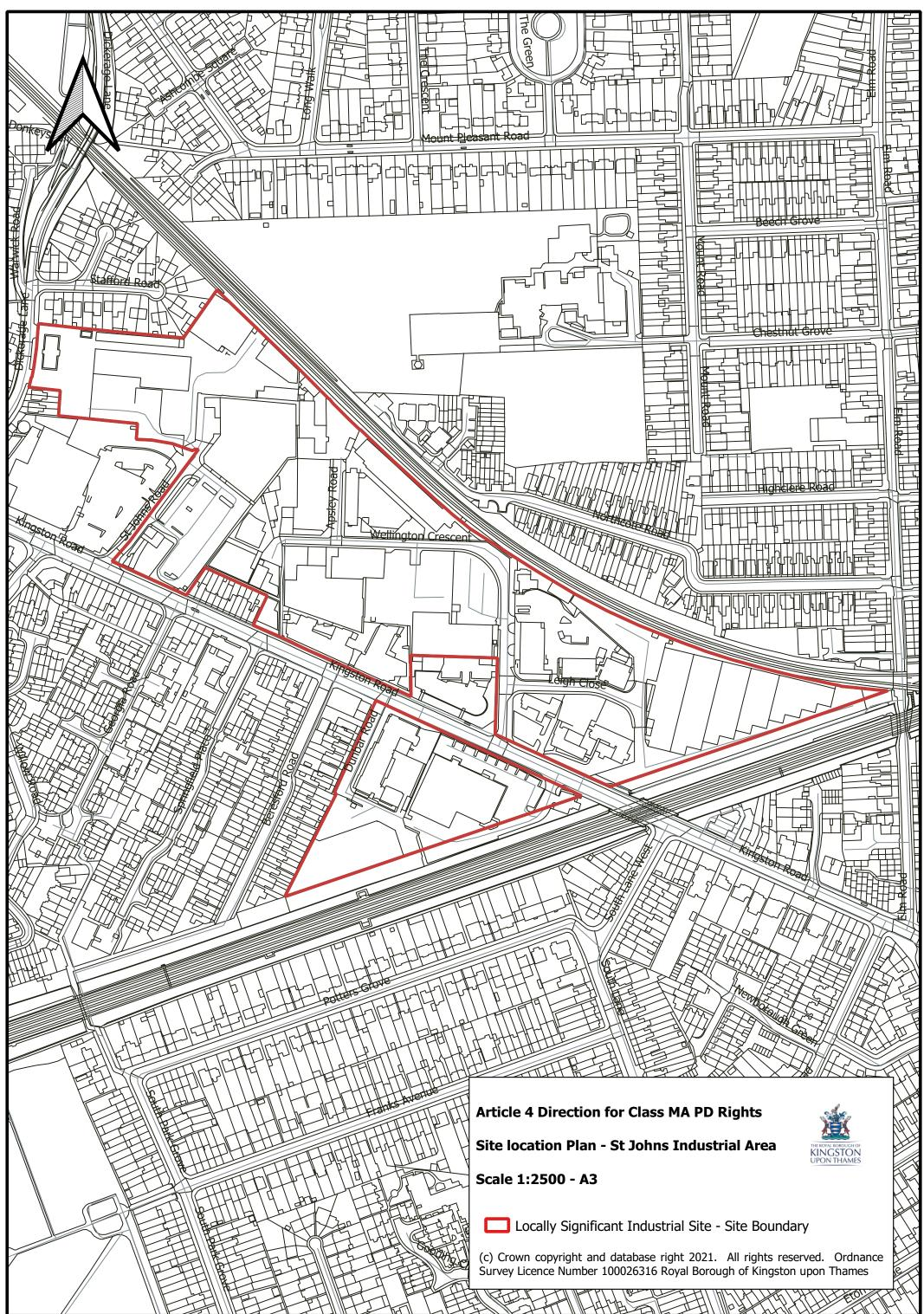
Strategic Industrial Location - Site Boundary

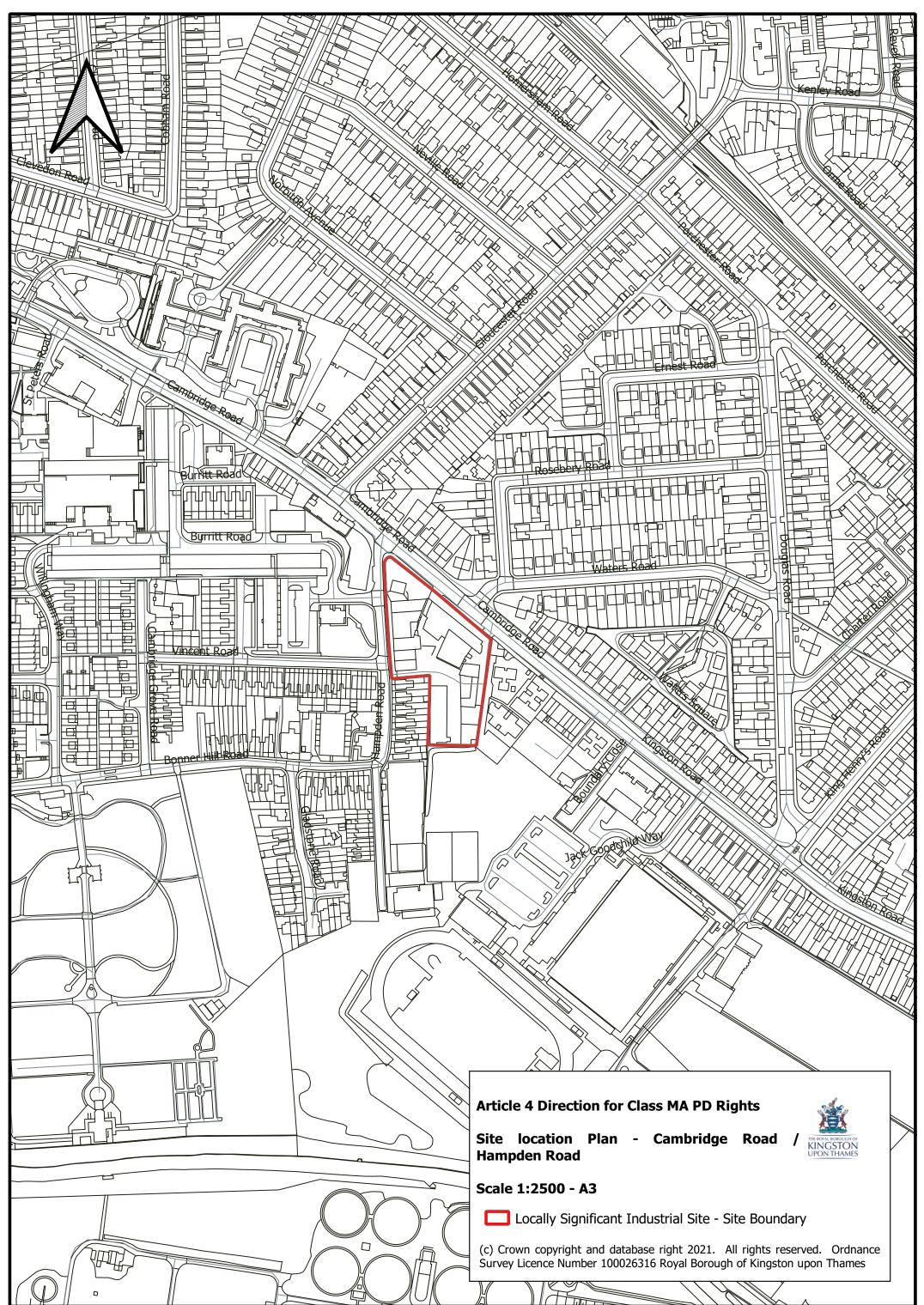
(c) Crown copyright and database right 2021. All rights reserved. Ordnance Survey Licence Number 100026316 Royal Borough of Kingston upon Thames

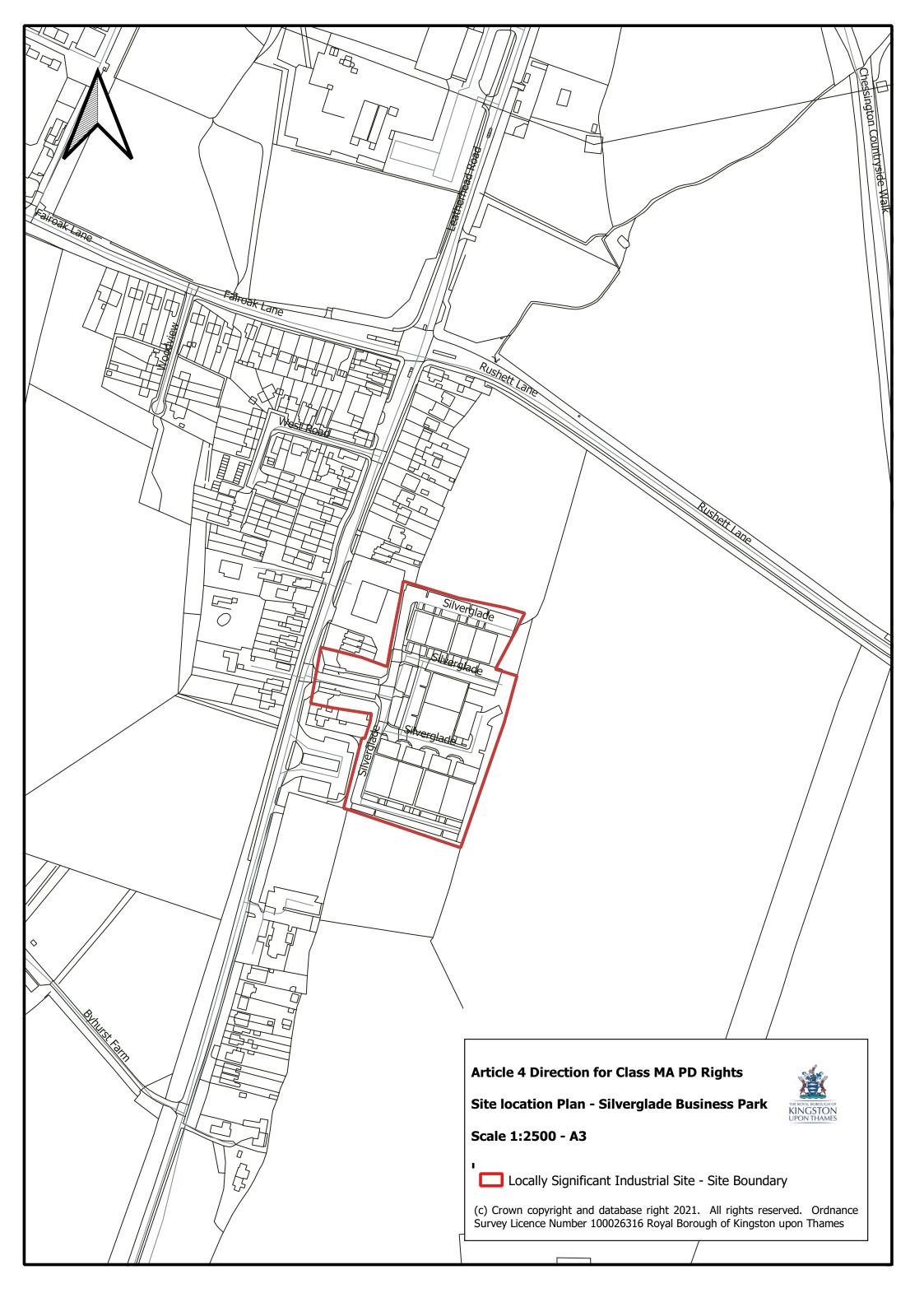
KINGSTON UPON THAMES

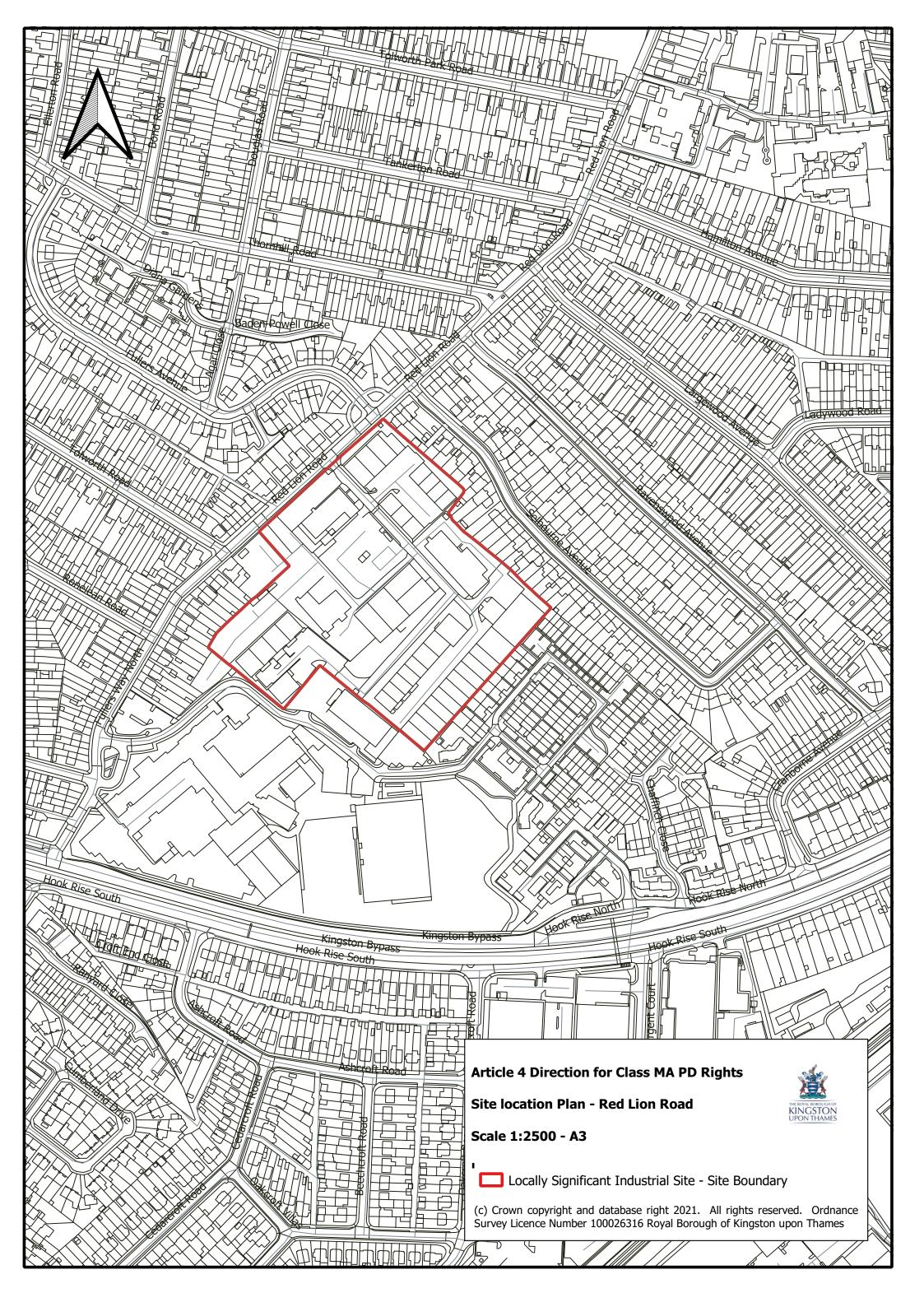
eret Alentie

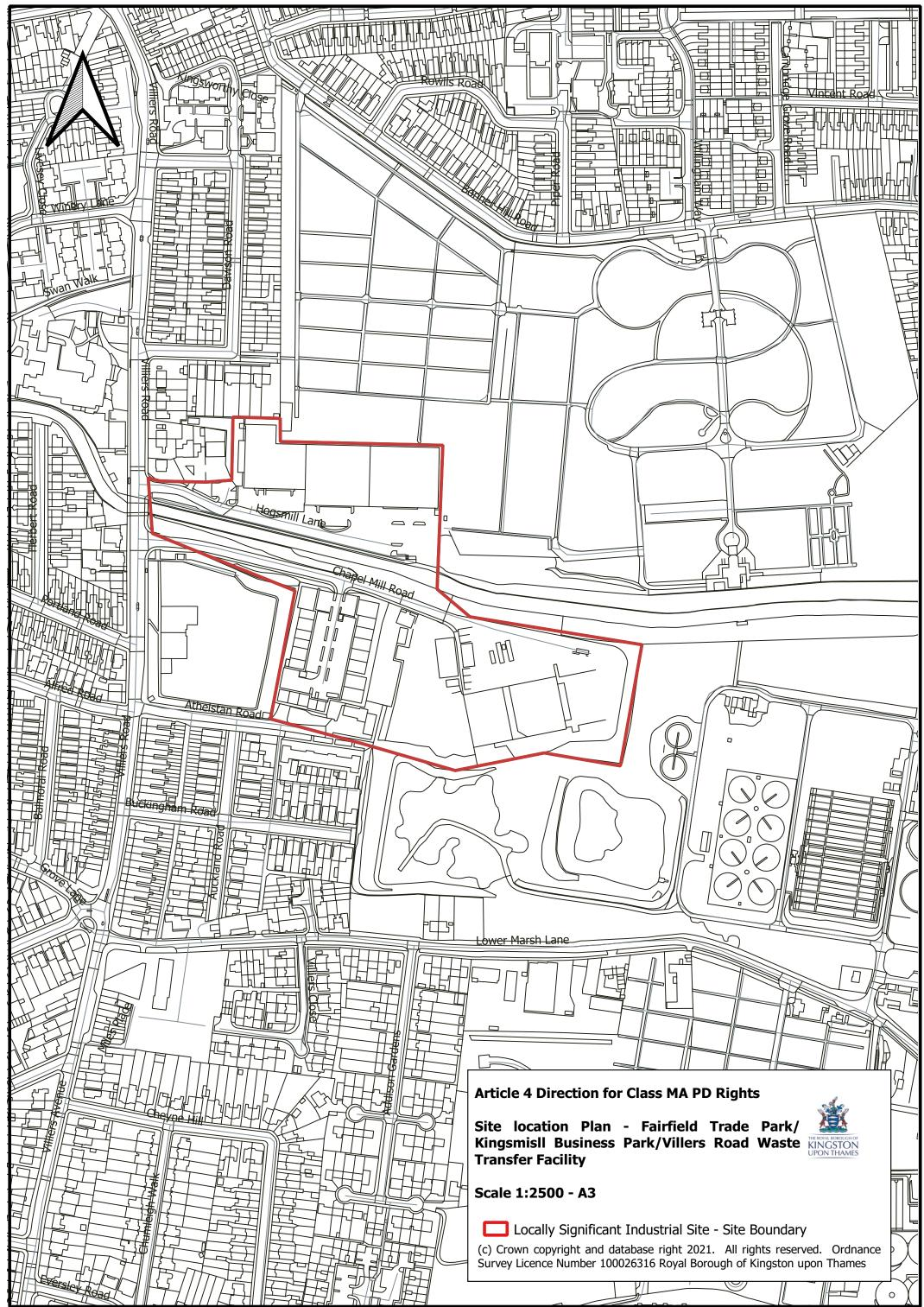
Amis Avenue

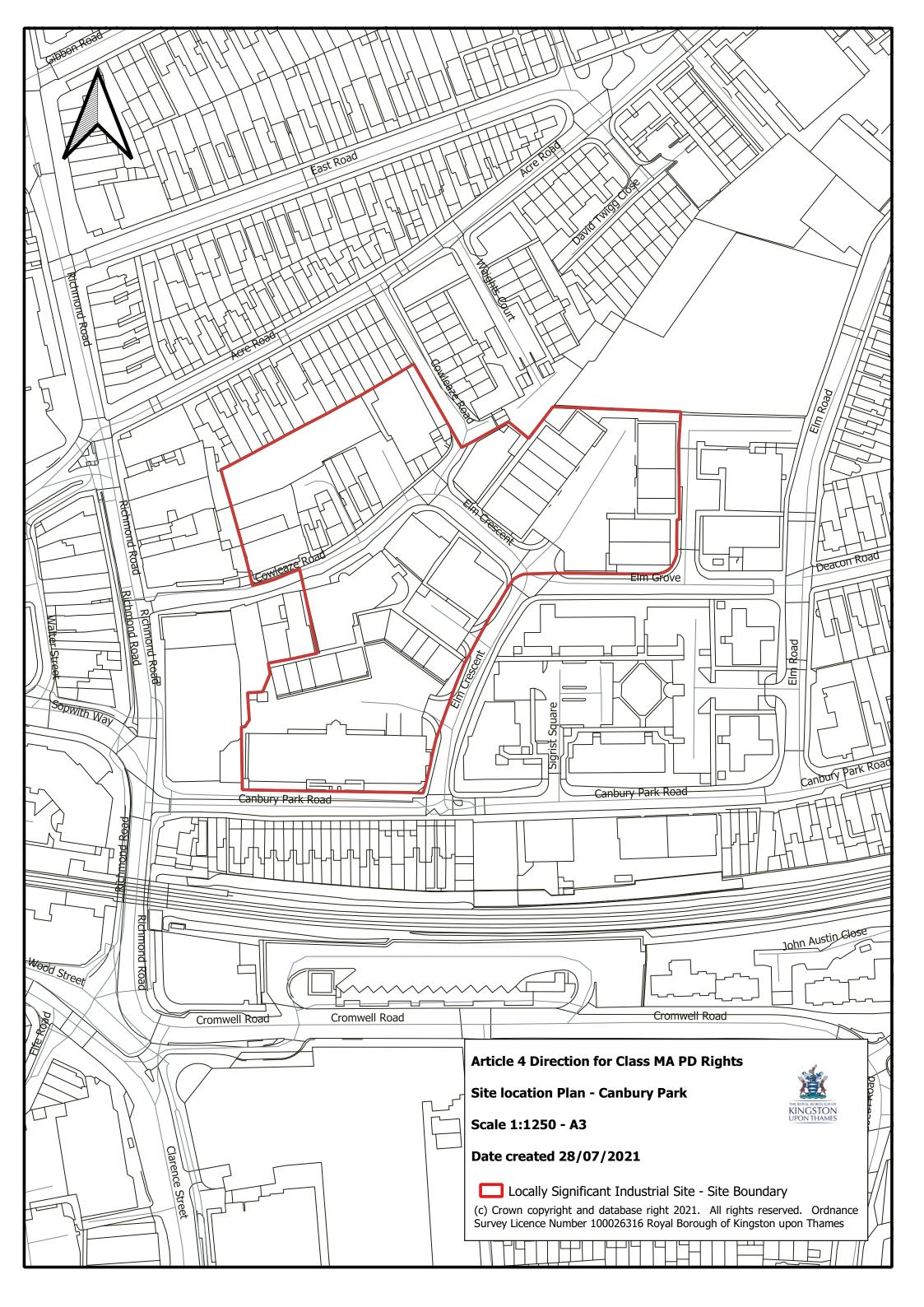


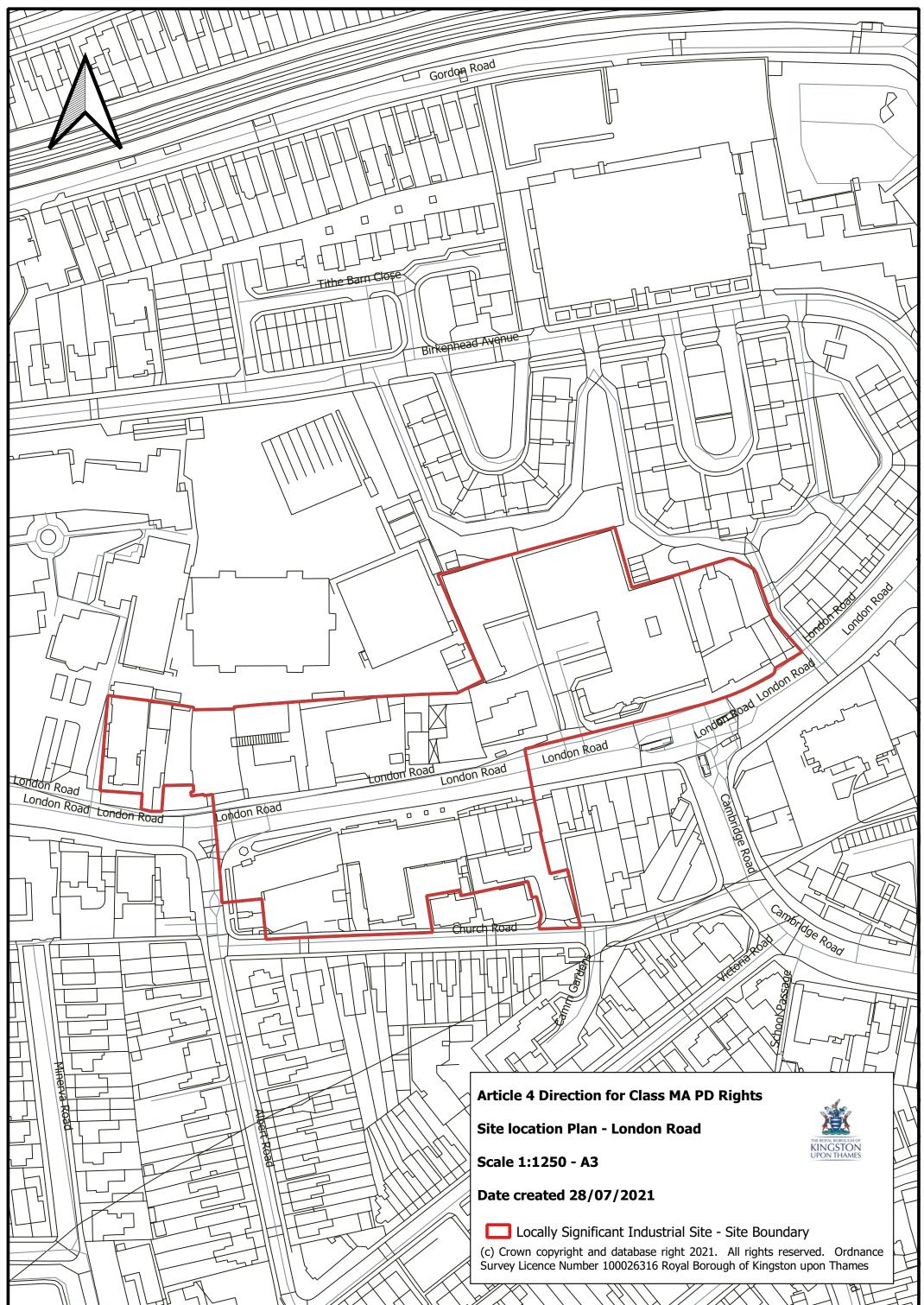


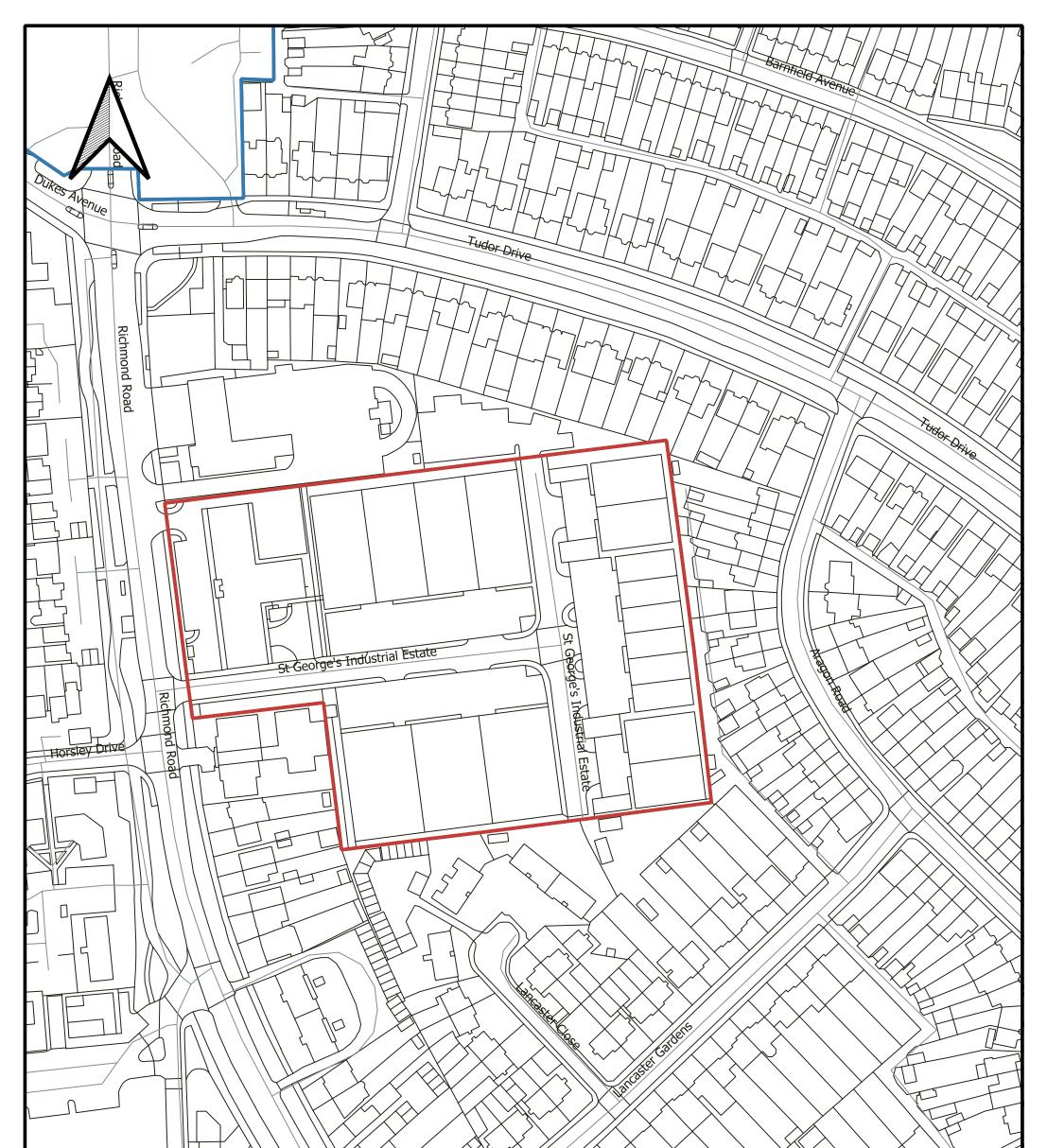














Article 4 Direction for Class MA PD Rights

Site location Plan - St George Industrial Estate

Scale 1:1250 - A3

Date created 28/07/2021

Locally Significant Industrial Site - Site Boundary

(c) Crown copyright and database right 2021. All rights reserved. Ordnance Survey Licence Number 100026316 Royal Borough of Kingston upon Thames

THE ROYAL BOROUGH OF KINGSTON UPON THAMES

