

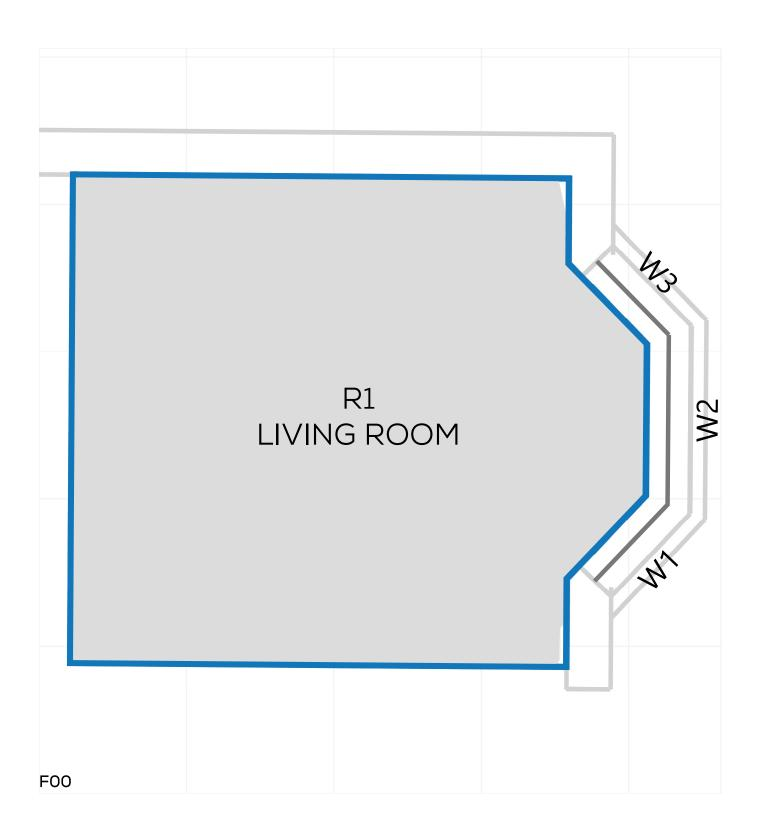
PROJECT: 14047 - CAMBRIDGE ROAD REPORT TITLE: EXISTING VS. PROPOSED

ADDRESS: 28 PIPER ROAD
DATE: 02/10/2020
SCHEME IR: IR23 (07.09.2020)

DRAWING No.: 14047-REL06-IS02-DD56

KEY:
GAIN
LOSS
MAINTAINED LIT AREA
1 METRE GRID

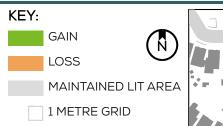




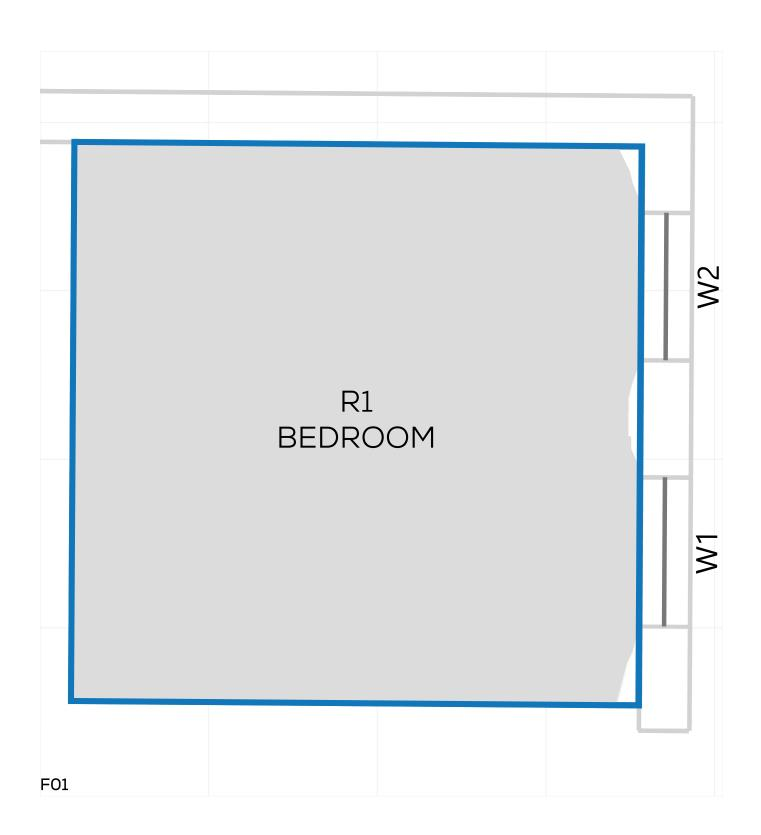


PROJECT: 14047 - CAMBRIDGE ROAD REPORT TITLE: EXISTING VS. PROPOSED

ADDRESS: 28 PIPER ROAD
DATE: 02/10/2020
SCHEME IR: IR23 (07.09.2020)



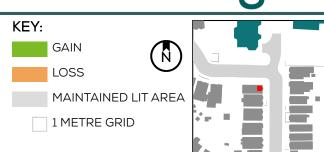


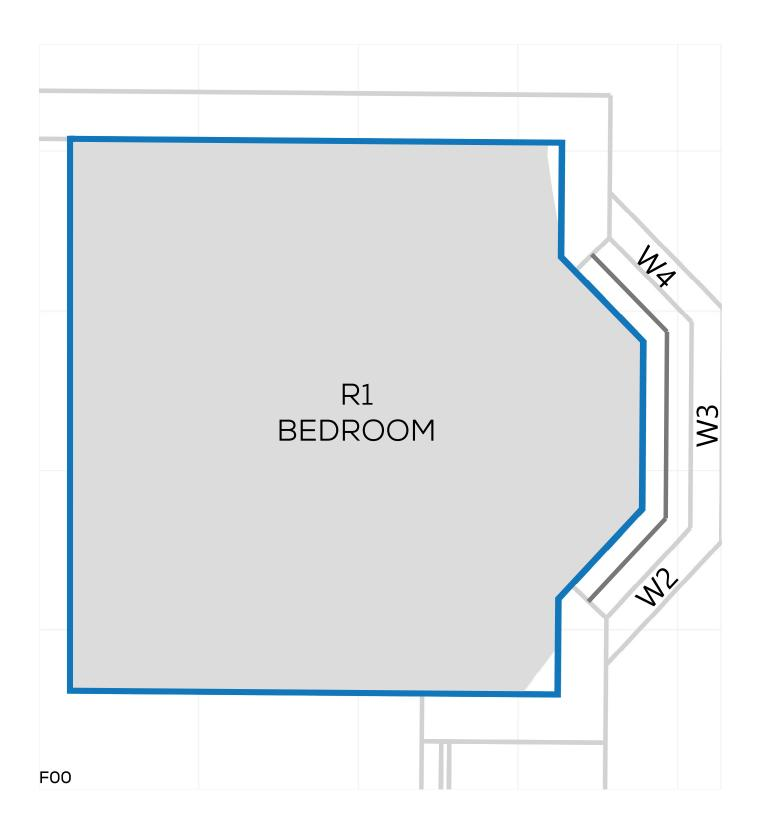




PROJECT: 14047 - CAMBRIDGE ROAD REPORT TITLE: EXISTING VS. PROPOSED

ADDRESS: 22 PIPER ROAD
DATE: 02/10/2020
SCHEME IR: IR23 (07.09.2020)





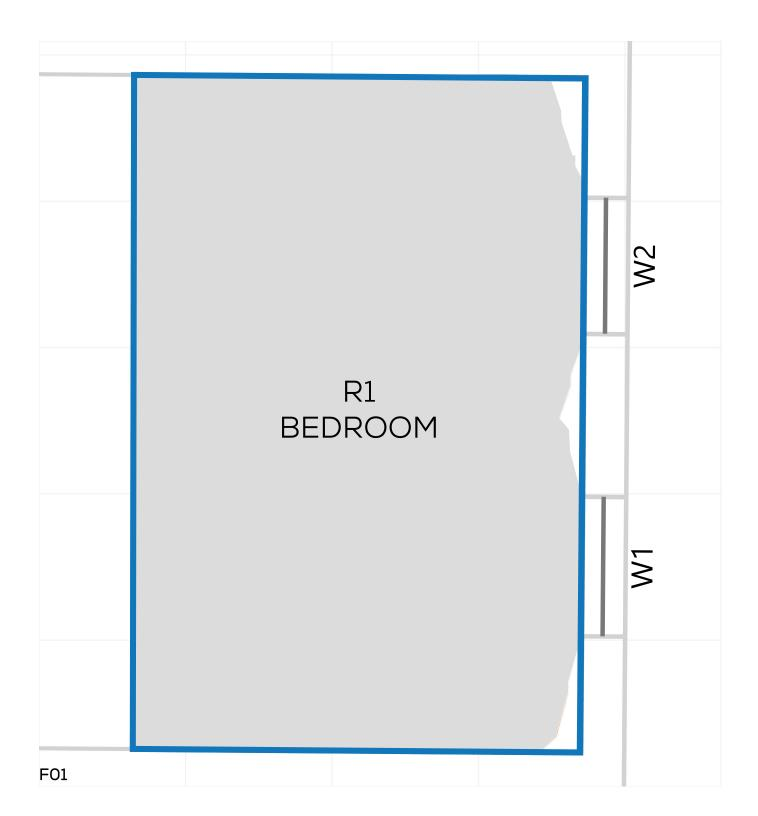


PROJECT: 14047 - CAMBRIDGE ROAD REPORT TITLE: EXISTING VS. PROPOSED

ADDRESS: 22 PIPER ROAD
DATE: 02/10/2020
SCHEME IR: IR23 (07.09.2020)

DRAWING No.: 14047-REL06-IS02-DD59

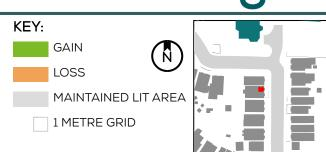
KEY:
GAIN
LOSS
MAINTAINED LIT AREA
1 METRE GRID

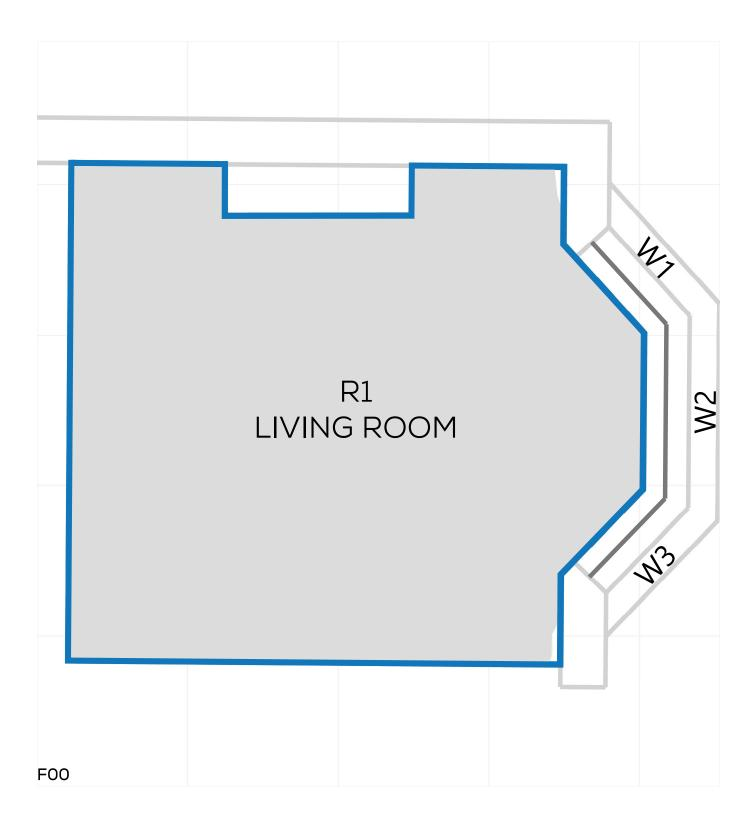




PROJECT: 14047 - CAMBRIDGE ROAD REPORT TITLE: EXISTING VS. PROPOSED

ADDRESS: 24 PIPER ROAD
DATE: 02/10/2020
SCHEME IR: IR23 (07.09.2020)





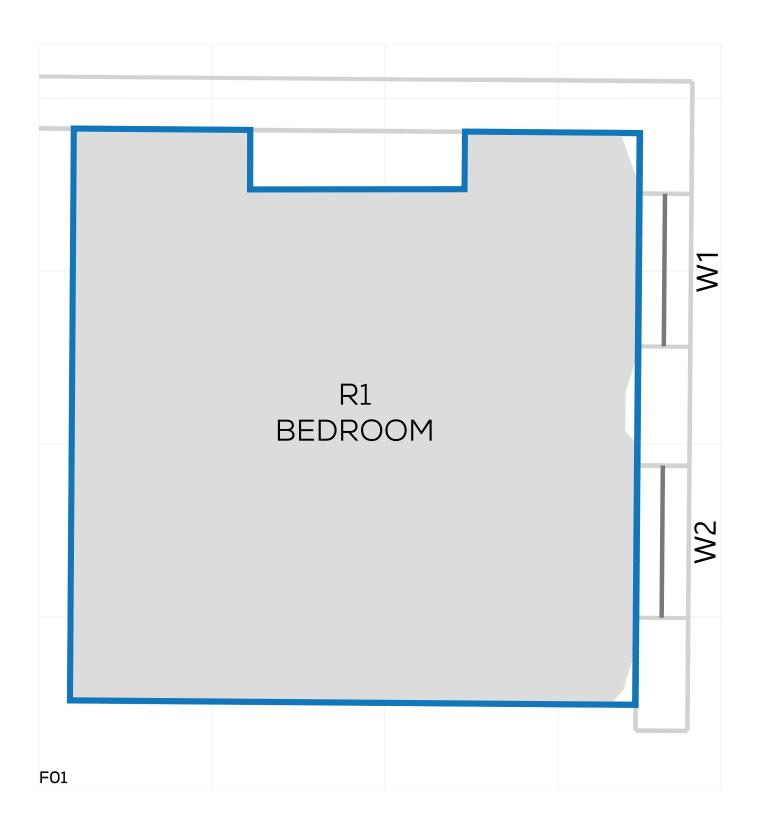


PROJECT: 14047 - CAMBRIDGE ROAD REPORT TITLE: EXISTING VS. PROPOSED

ADDRESS: 24 PIPER ROAD
DATE: 02/10/2020
SCHEME IR: IR23 (07.09.2020)



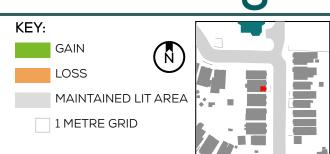


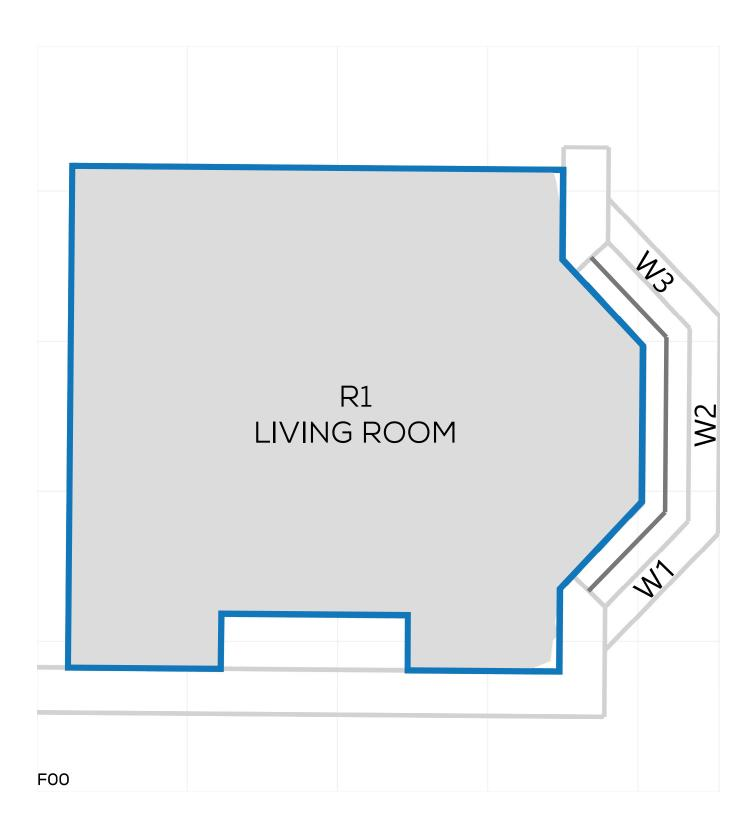




PROJECT: 14047 - CAMBRIDGE ROAD REPORT TITLE: EXISTING VS. PROPOSED

ADDRESS: 26 PIPER ROAD
DATE: 02/10/2020
SCHEME IR: IR23 (07.09.2020)

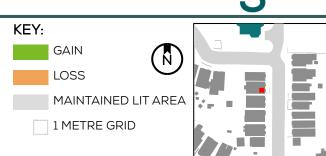


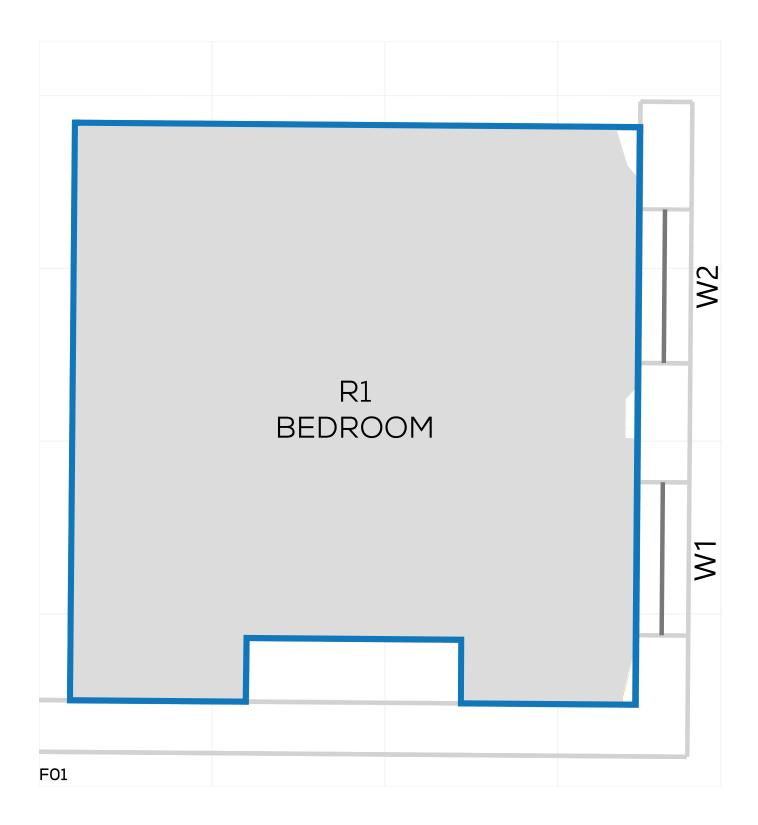




PROJECT: 14047 - CAMBRIDGE ROAD REPORT TITLE: EXISTING VS. PROPOSED

ADDRESS: 26 PIPER ROAD
DATE: 02/10/2020
SCHEME IR: IR23 (07.09.2020)







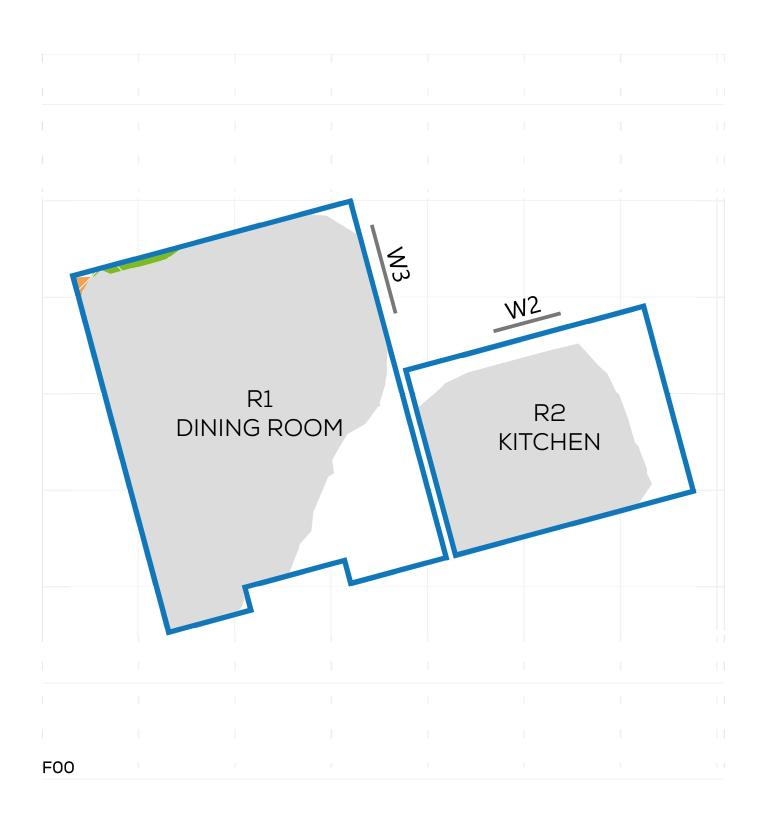
PROJECT: 14047 - CAMBRIDGE ROAD REPORT TITLE: EXISTING VS. PROPOSED ADDRESS: 5 PORTMAN ROAD

DATE: 02/10/2020

SCHEME IR: IR23 (07.09.2020)



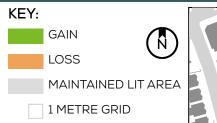


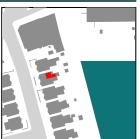


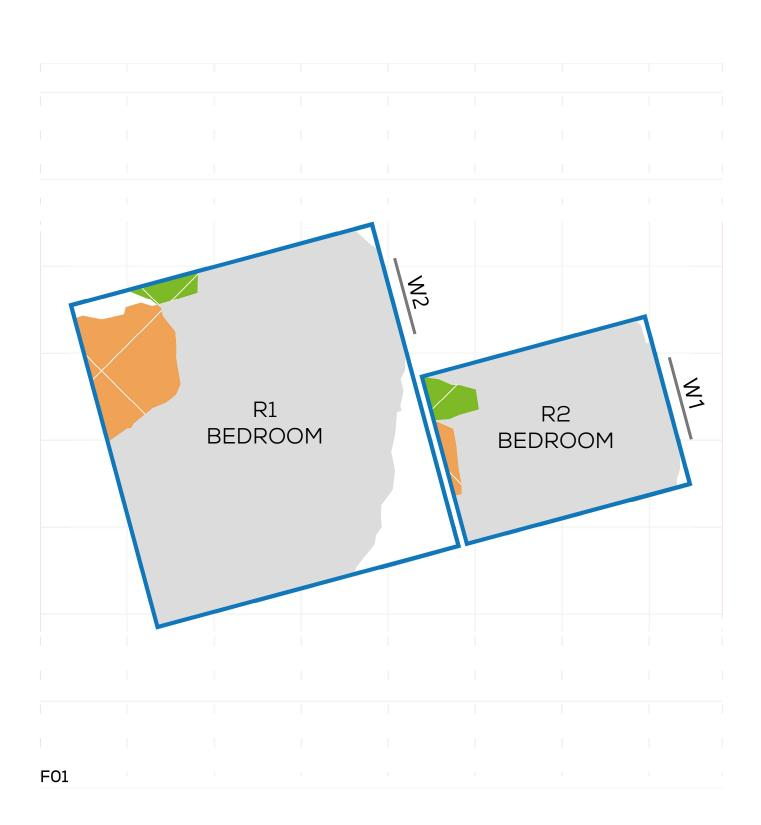


PROJECT: 14047 - CAMBRIDGE ROAD REPORT TITLE: EXISTING VS. PROPOSED ADDRESS: 5 PORTMAN ROAD

DATE: 02/10/2020 SCHEME IR: IR23 (07.09.2020)





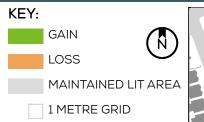




PROJECT: 14047 - CAMBRIDGE ROAD REPORT TITLE: EXISTING VS. PROPOSED ADDRESS: 7 PORTMAN ROAD

ADDRESS: 7 PORTMAN RODATE: 02/10/2020

SCHEME IR: IR23 (07.09.2020)







SCHEME IR:

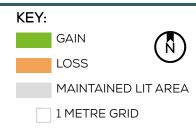


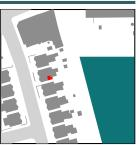
PROJECT: 14047 - CAMBRIDGE ROAD REPORT TITLE: EXISTING VS. PROPOSED ADDRESS: 7 PORTMAN ROAD

DATE: 02/10/2020

DRAWING No.: 14047-REL06-IS02-DD67

IR23 (07.09.2020)









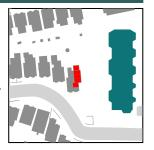
PROJECT: 14047 - CAMBRIDGE ROAD REPORT TITLE: EXISTING VS. PROPOSED

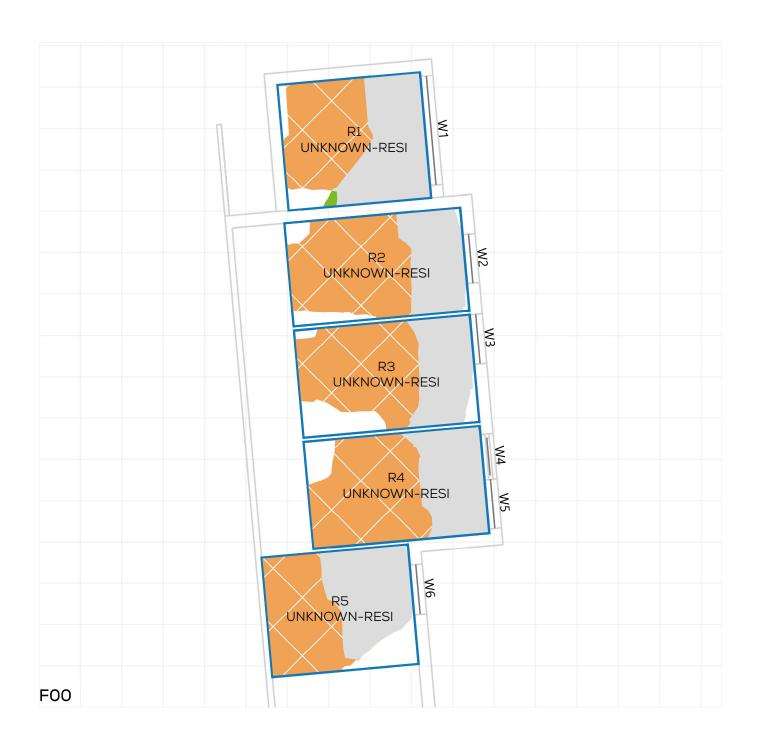
ADDRESS: 37 ROWLLS ROAD
DATE: 02/10/2020
SCHEME IR: IR23 (07.09.2020)

DRAWING No.: 14047-REL06-IS02-DD68

KEY:
GAIN
LOSS
MAINTAINED LIT AREA

1 METRE GRID




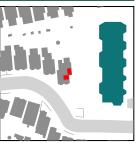




PROJECT: 14047 - CAMBRIDGE ROAD REPORT TITLE: EXISTING VS. PROPOSED ADDRESS: 37 ROWLLS ROAD

DATE: 02/10/2020 SCHEME IR: IR23 (07.09.2020)







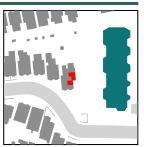


PROJECT: 14047 - CAMBRIDGE ROAD REPORT TITLE: EXISTING VS. PROPOSED

ADDRESS: 37 ROWLLS ROAD
DATE: 02/10/2020
SCHEME IR: IR23 (07.09.2020)

DRAWING No.: 14047-REL06-IS02-DD70

KEY:
GAIN
LOSS
MAINTAINED LIT AREA
1 METRE GRID







PROJECT: 14047 - CAMBRIDGE ROAD
REPORT TITLE: EXISTING VS. PROPOSED

ADDRESS: 1 SOMERSET ROAD

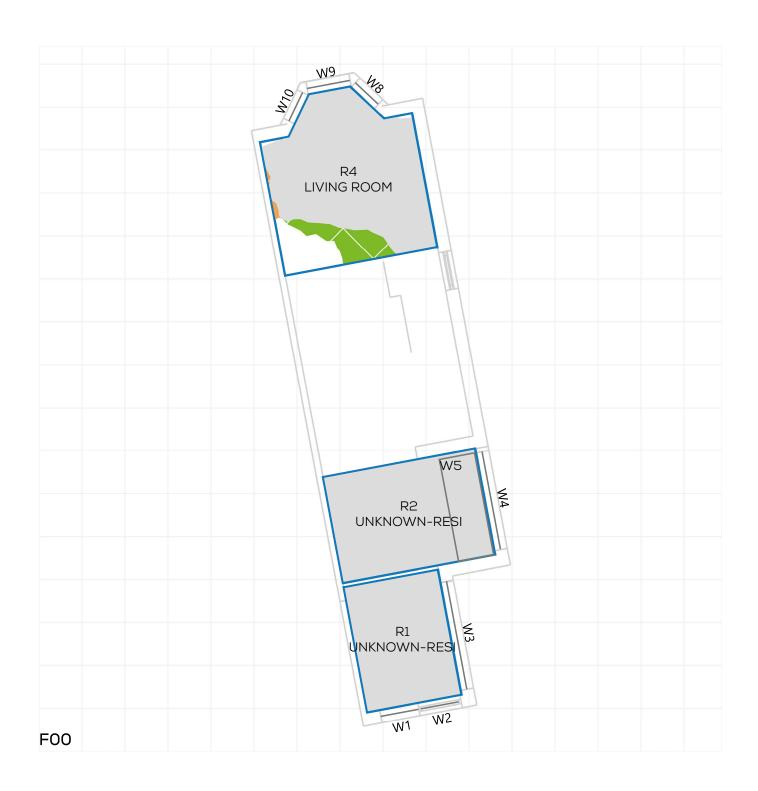
DATE: 02/10/2020 SCHEME IR: IR23 (07.09.2020)

DRAWING No.: 14047-REL06-IS02-DD71

GAIN
LOSS
MAINTAINED LIT AREA

1 METRE GRID







PROJECT: 14047 - CAMBRIDGE ROAD
REPORT TITLE: EXISTING VS. PROPOSED
ADDRESS: 1 SOMEDSET BOAD

ADDRESS: 1 SOMERSET ROAD

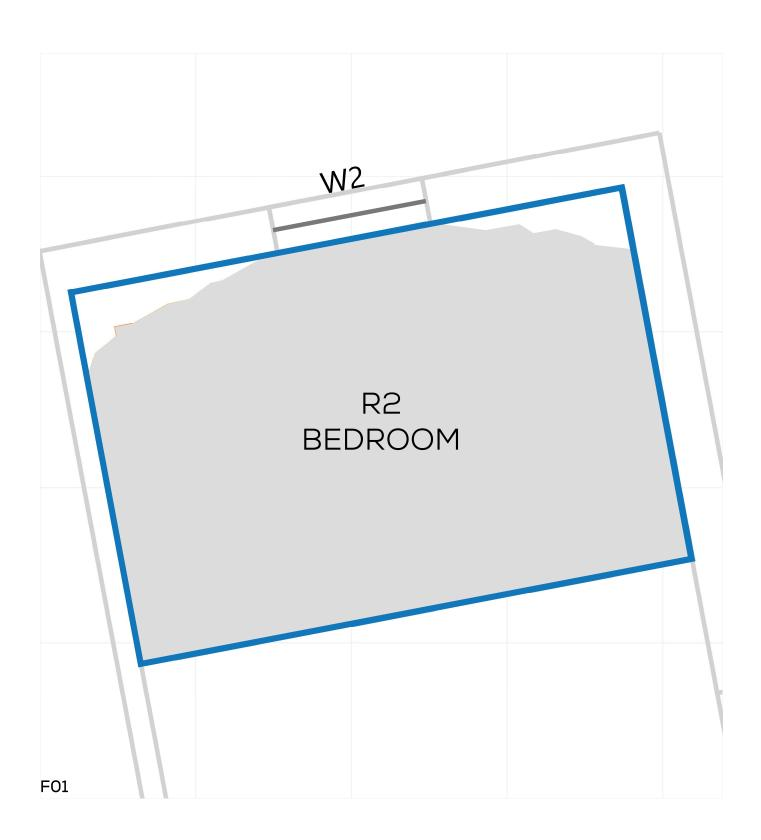
DATE: 02/10/2020 SCHEME IR: IR23 (07.09.2020)

DRAWING No.: 14047-REL06-IS02-DD72

GAIN
LOSS
MAINTAINED LIT AREA

1 METRE GRID





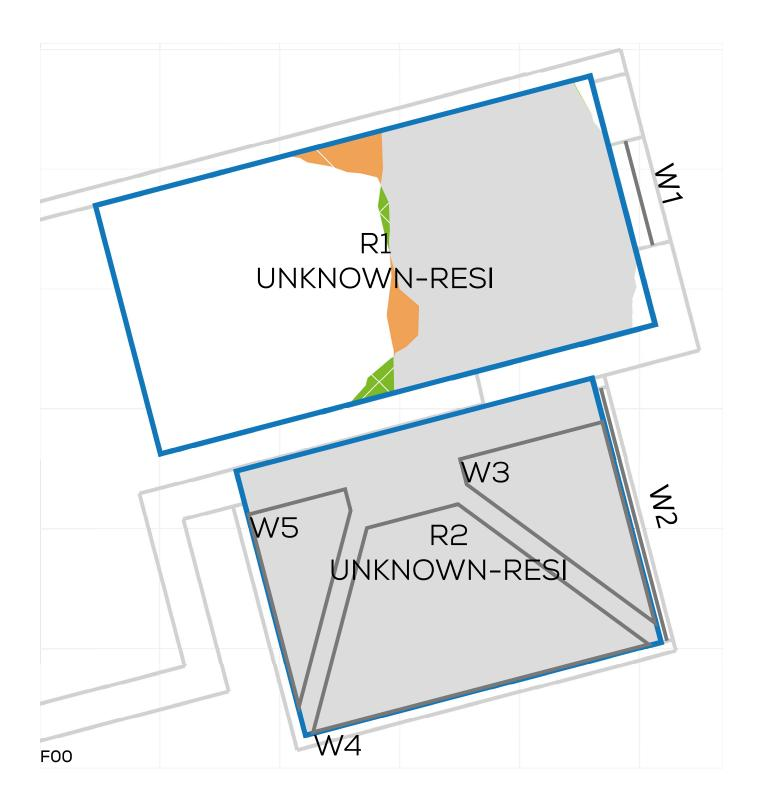


PROJECT: 14047 - CAMBRIDGE ROAD REPORT TITLE: EXISTING VS. PROPOSED ADDRESS: 35 PORTMAN ROAD

DATE: 02/10/2020 SCHEME IR: IR23 (07.09.2020)



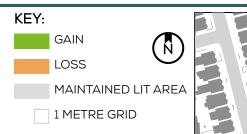






PROJECT: 14047 - CAMBRIDGE ROAD REPORT TITLE: EXISTING VS. PROPOSED ADDRESS: 35 PORTMAN ROAD

DATE: 02/10/2020 SCHEME IR: IR23 (07.09.2020)



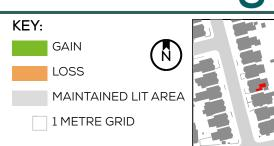






PROJECT: 14047 - CAMBRIDGE ROAD REPORT TITLE: EXISTING VS. PROPOSED ADDRESS: 35 PORTMAN ROAD

DATE: 02/10/2020 SCHEME IR: IR23 (07.09.2020)

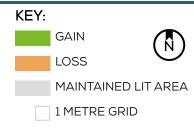




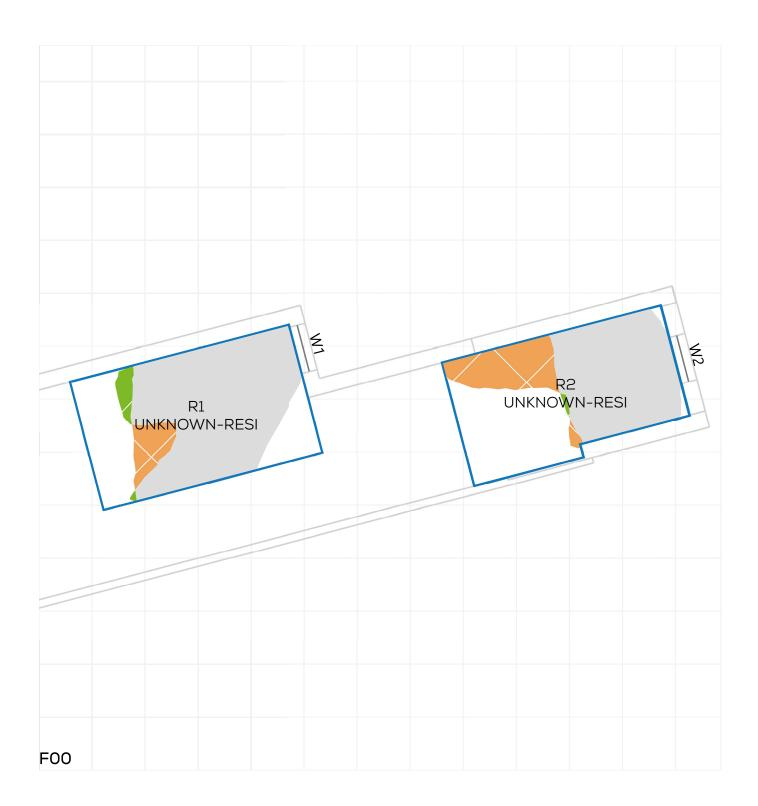


PROJECT: 14047 - CAMBRIDGE ROAD REPORT TITLE: EXISTING VS. PROPOSED ADDRESS: 37 PORTMAN ROAD

DATE: 02/10/2020 SCHEME IR: IR23 (07.09.2020)



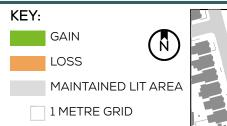




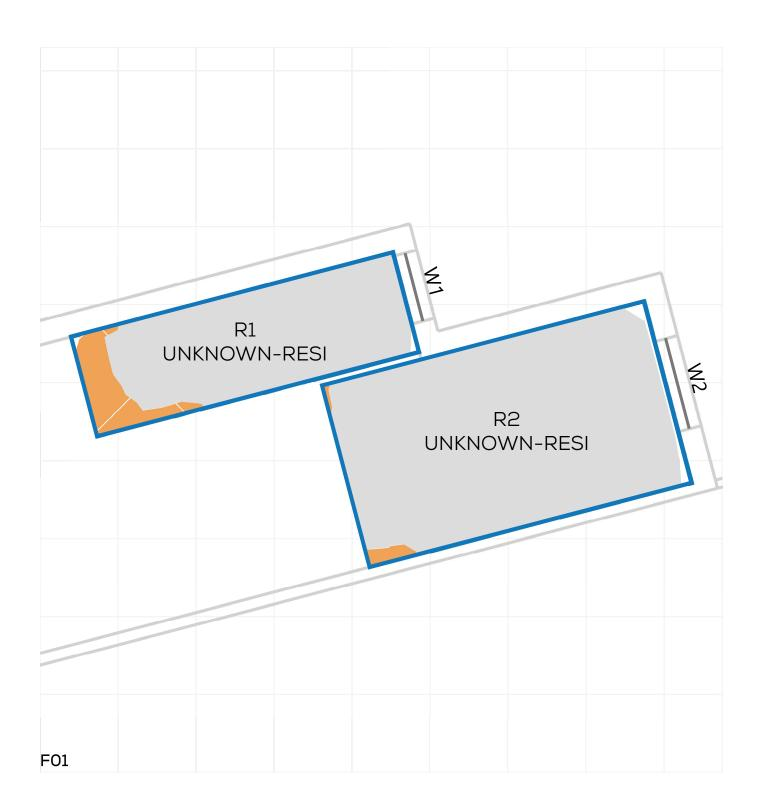


PROJECT: 14047 - CAMBRIDGE ROAD REPORT TITLE: EXISTING VS. PROPOSED ADDRESS: 37 PORTMAN ROAD

DATE: 02/10/2020 SCHEME IR: IR23 (07.09.2020)



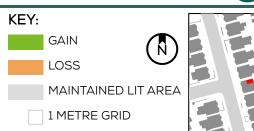


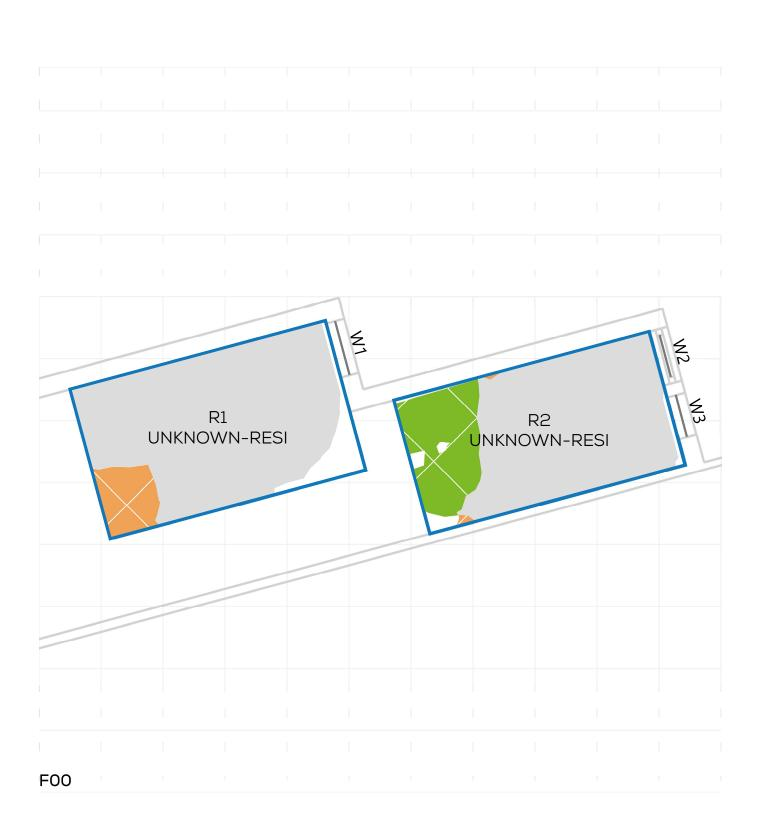




PROJECT: 14047 - CAMBRIDGE ROAD REPORT TITLE: EXISTING VS. PROPOSED ADDRESS: 21 PORTMAN ROAD

DATE: 02/10/2020 SCHEME IR: IR23 (07.09.2020)

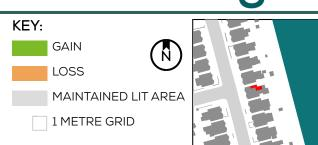


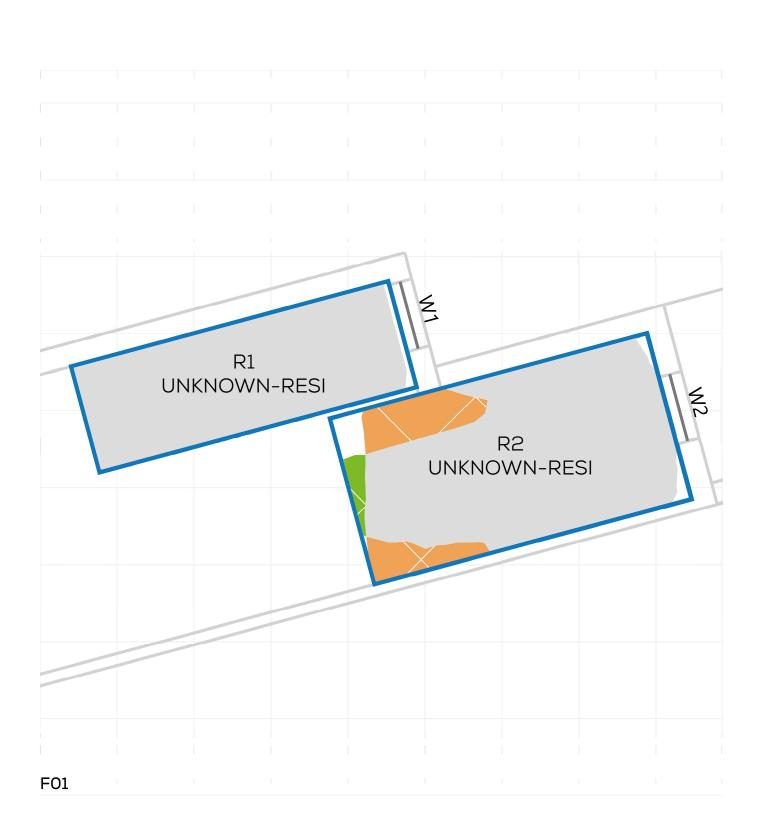




PROJECT: 14047 - CAMBRIDGE ROAD REPORT TITLE: EXISTING VS. PROPOSED ADDRESS: 21 PORTMAN ROAD

DATE: 02/10/2020 SCHEME IR: IR23 (07.09.2020)

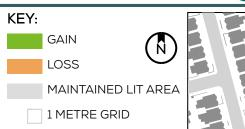


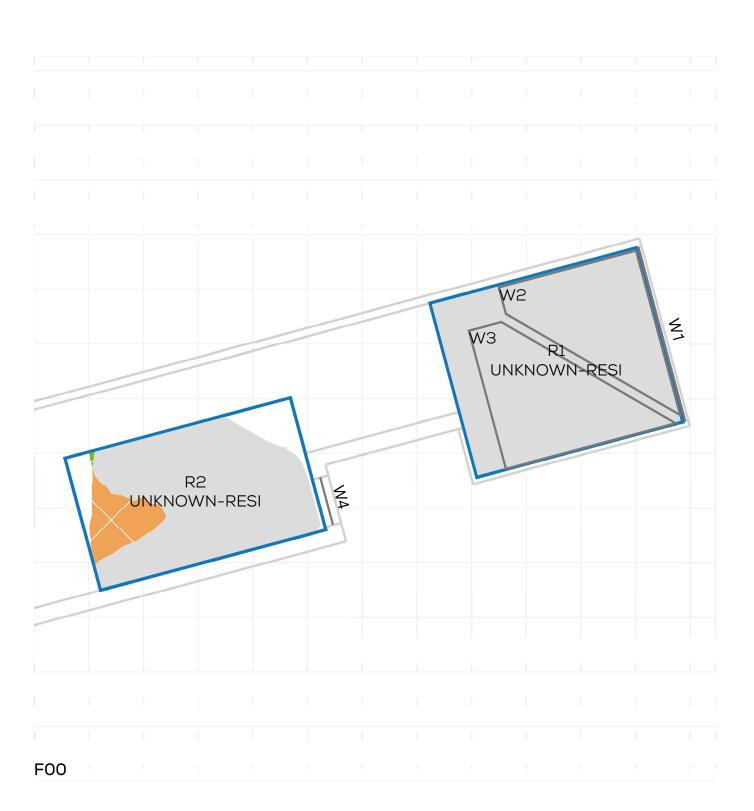




PROJECT: 14047 - CAMBRIDGE ROAD REPORT TITLE: EXISTING VS. PROPOSED ADDRESS: 23 PORTMAN ROAD

DATE: 02/10/2020 SCHEME IR: IR23 (07.09.2020)

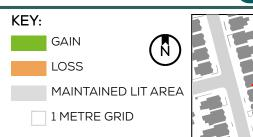


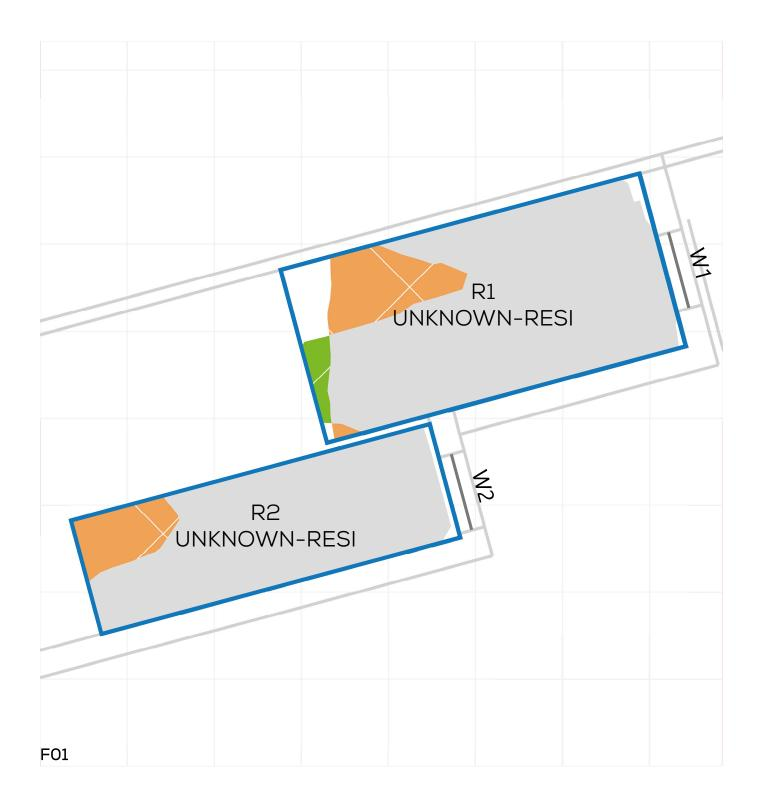




PROJECT: 14047 - CAMBRIDGE ROAD REPORT TITLE: EXISTING VS. PROPOSED ADDRESS: 23 PORTMAN ROAD

DATE: 02/10/2020 SCHEME IR: IR23 (07.09.2020)



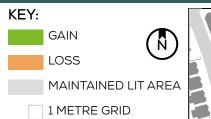




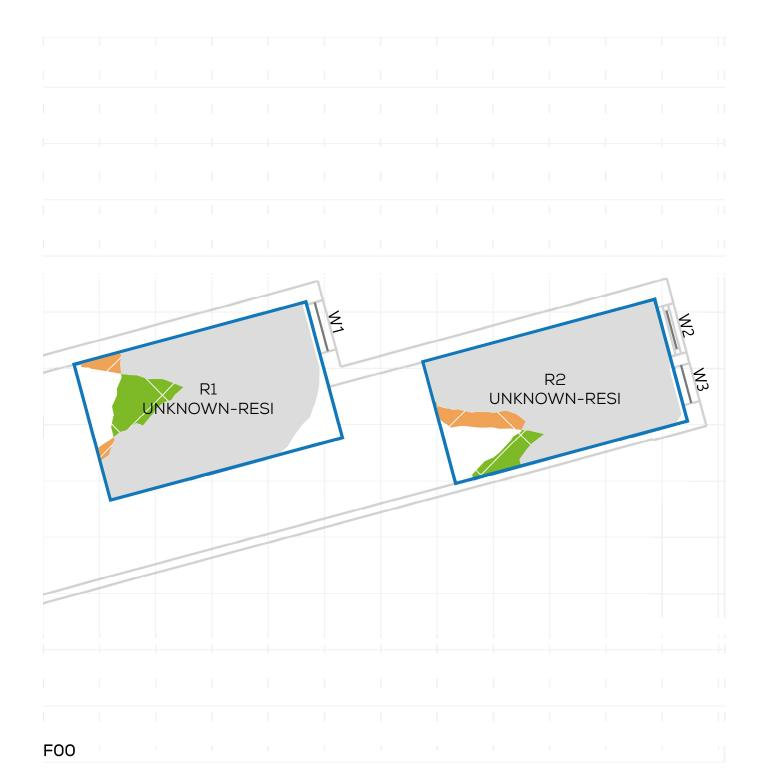
PROJECT: 14047 - CAMBRIDGE ROAD
REPORT TITLE: EXISTING VS. PROPOSED

ADDRESS: 9 PORTMAN ROAD

DATE: 02/10/2020 SCHEME IR: IR23 (07.09.2020)





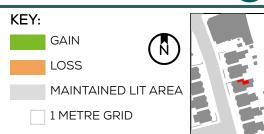


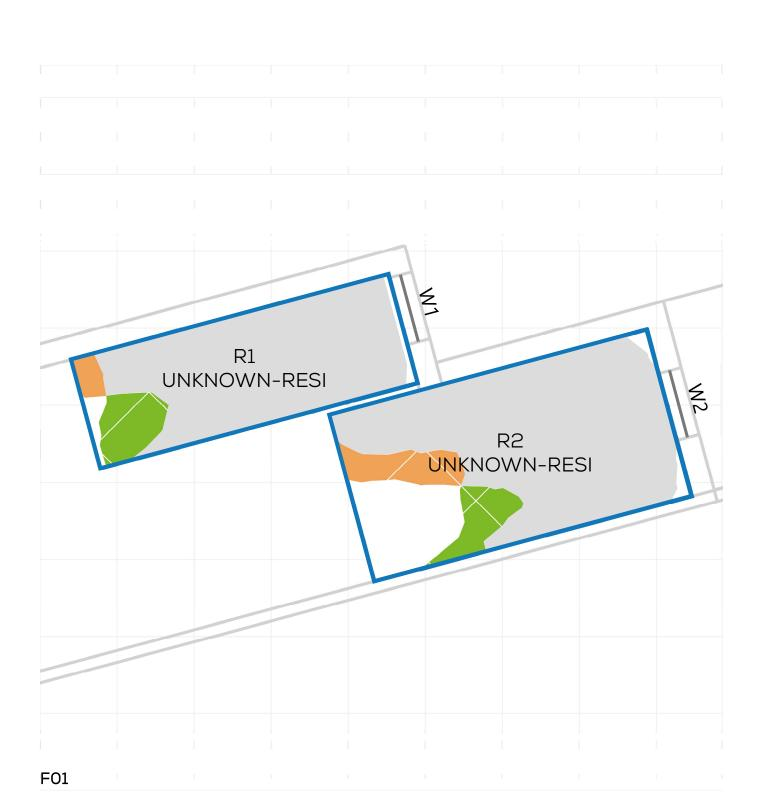


PROJECT: 14047 - CAMBRIDGE ROAD
REPORT TITLE: EXISTING VS. PROPOSED

ADDRESS: 9 PORTMAN ROAD

DATE: 02/10/2020 SCHEME IR: IR23 (07.09.2020)



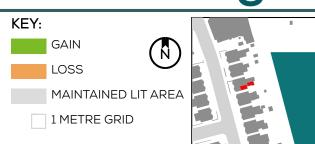


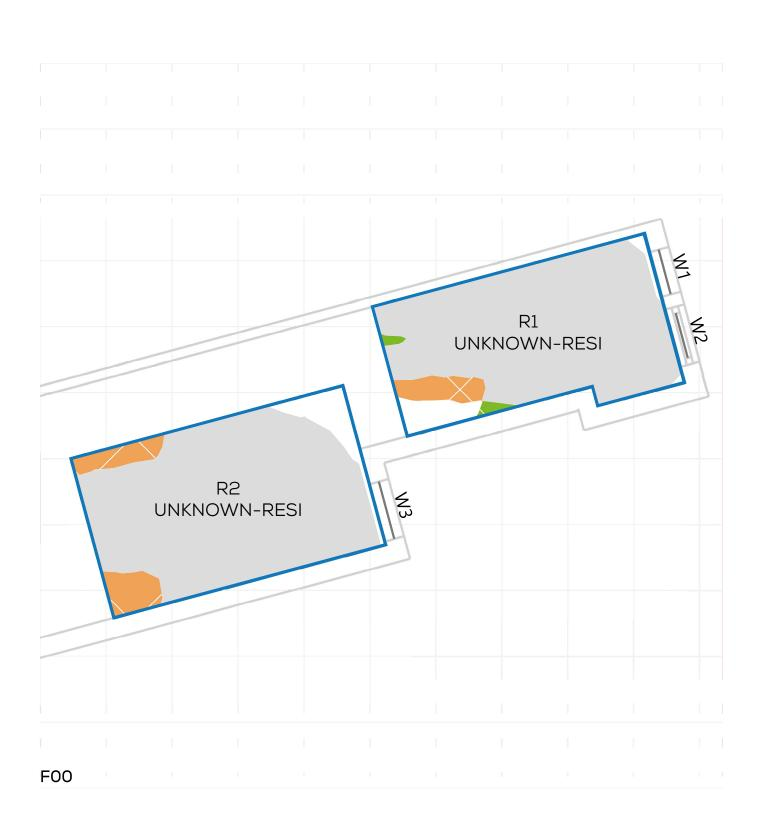


PROJECT: 14047 - CAMBRIDGE ROAD REPORT TITLE: EXISTING VS. PROPOSED 11 PORTMAN ROAD

ADDRESS:

DATE: 02/10/2020 SCHEME IR: IR23 (07.09.2020)



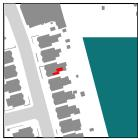




PROJECT: 14047 - CAMBRIDGE ROAD REPORT TITLE: EXISTING VS. PROPOSED ADDRESS: 11 PORTMAN ROAD

DATE: 02/10/2020 SCHEME IR: IR23 (07.09.2020)









PROJECT: 14047 - CAMBRIDGE ROAD REPORT TITLE: EXISTING VS. PROPOSED

ADDRESS: 21 PIPER ROAD

DATE: 02/10/2020

SCHEME IR: IR23 (07.09.2020)

DRAWING No.: 14047-REL06-IS02-DD86

KEY:

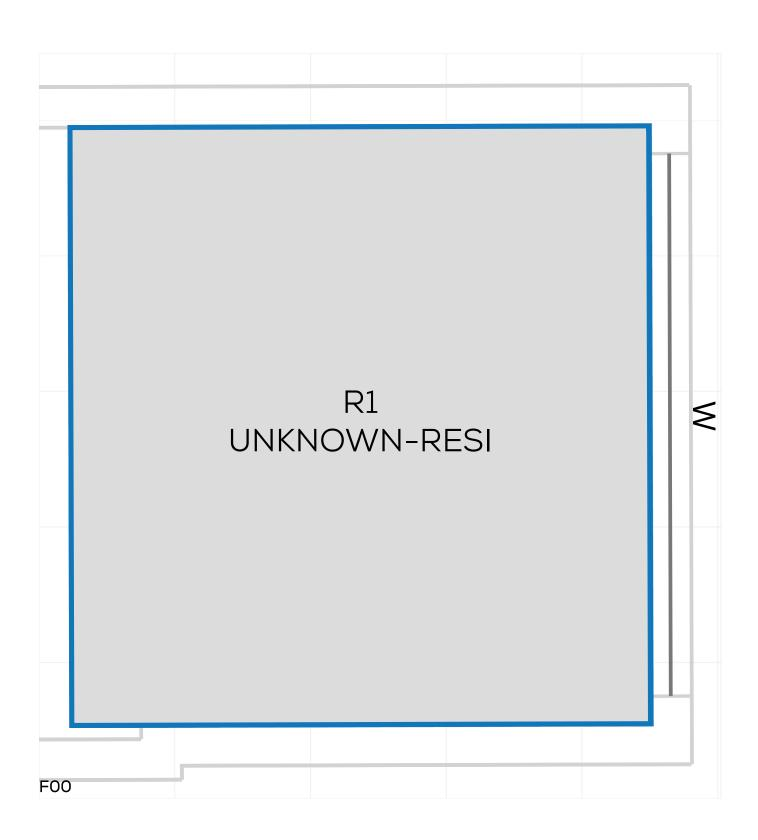
GAIN

LOSS

MAINTAINED LIT AREA

1 METRE GRID

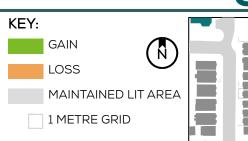




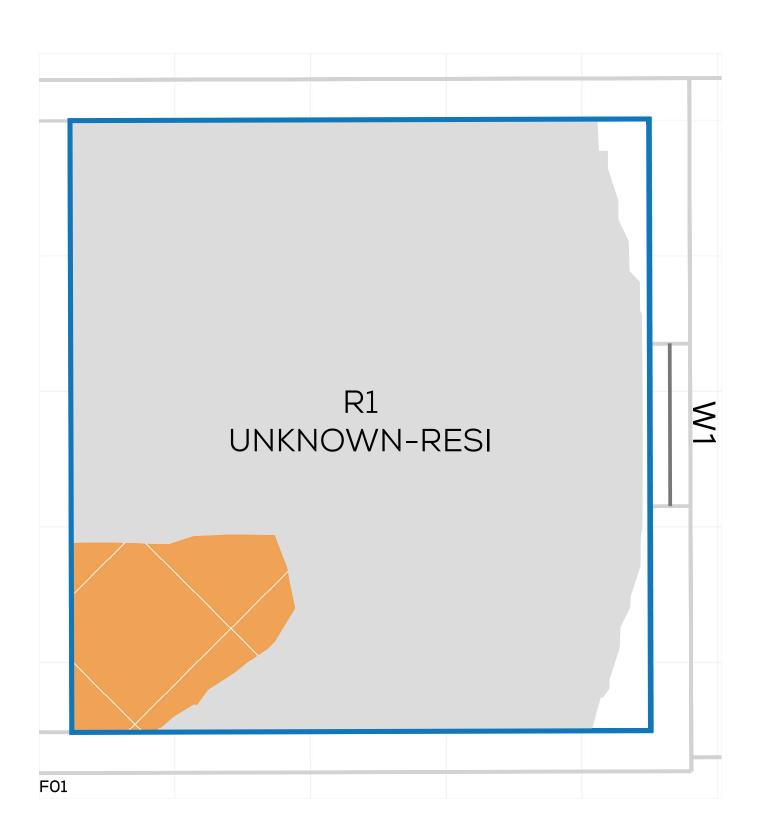


PROJECT: 14047 - CAMBRIDGE ROAD REPORT TITLE: EXISTING VS. PROPOSED

ADDRESS: 21 PIPER ROAD
DATE: 02/10/2020
SCHEME IR: IR23 (07.09.2020)



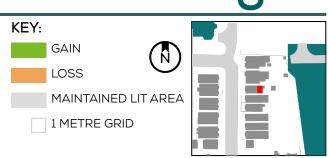


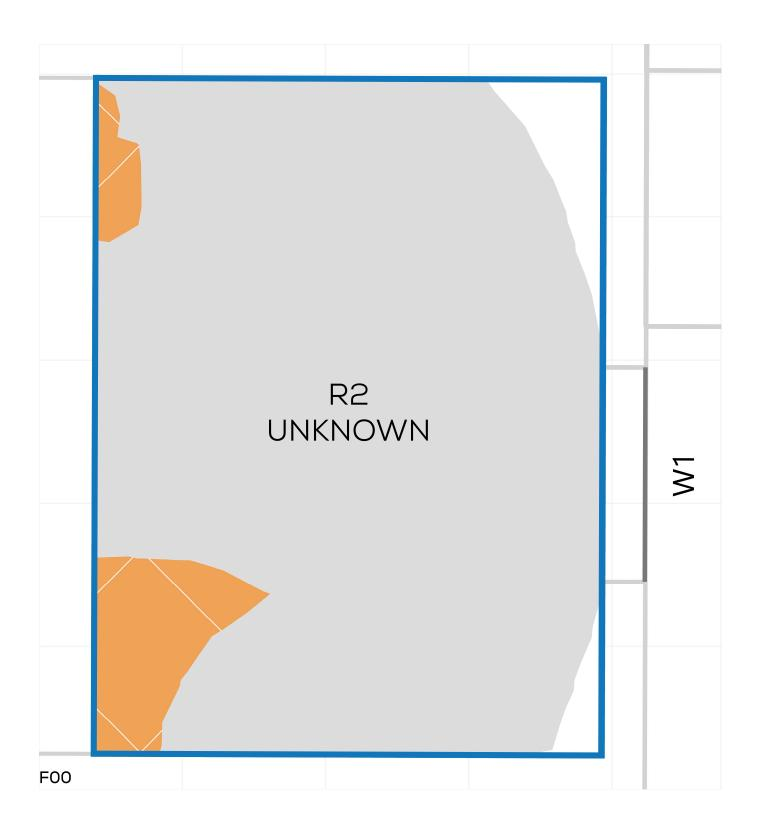




PROJECT: 14047 - CAMBRIDGE ROAD REPORT TITLE: EXISTING VS. PROPOSED

ADDRESS: 19 PIPER ROAD
DATE: 02/10/2020
SCHEME IR: IR23 (07.09.2020)

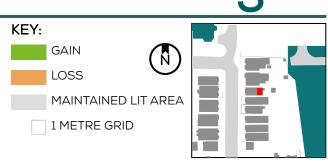


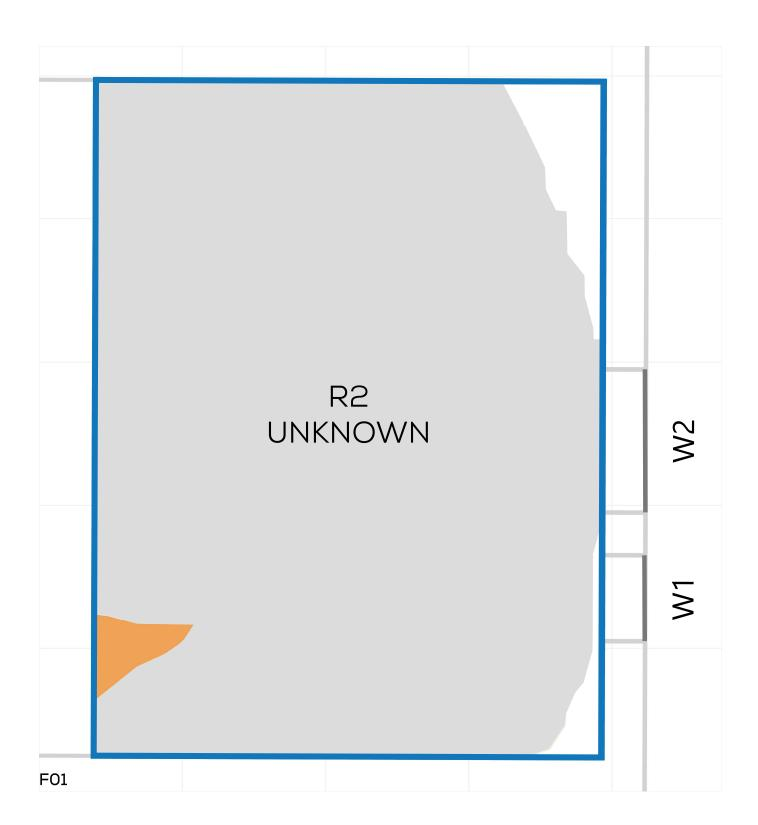




PROJECT: 14047 - CAMBRIDGE ROAD REPORT TITLE: EXISTING VS. PROPOSED

ADDRESS: 19 PIPER ROAD
DATE: 02/10/2020
SCHEME IR: IR23 (07.09.2020)

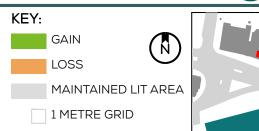


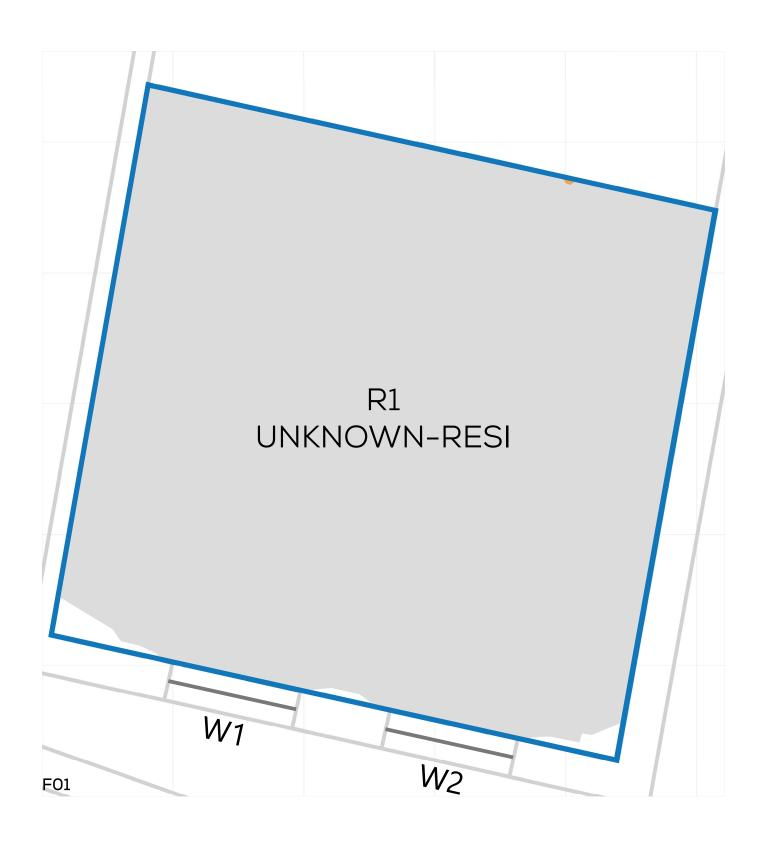




PROJECT: 14047 - CAMBRIDGE ROAD REPORT TITLE: EXISTING VS. PROPOSED ADDRESS: 37 CAMBRIDGE ROAD

DATE: 02/10/2020 SCHEME IR: IR23 (07.09.2020)

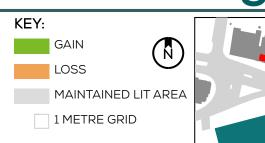


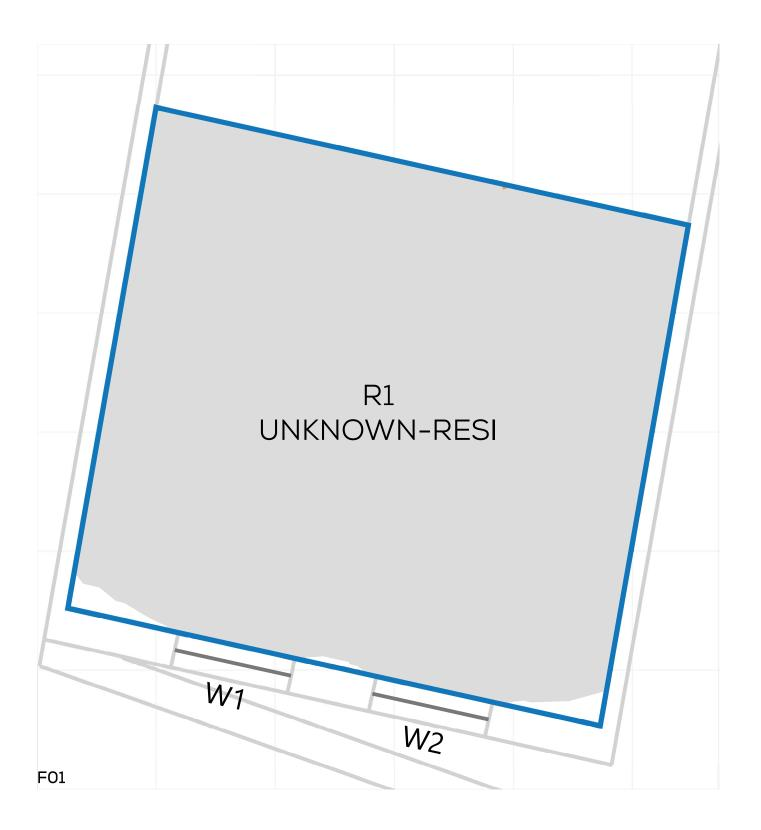




PROJECT: 14047 - CAMBRIDGE ROAD REPORT TITLE: EXISTING VS. PROPOSED ADDRESS: 35 CAMBRIDGE ROAD

DATE: 02/10/2020 SCHEME IR: IR23 (07.09.2020)



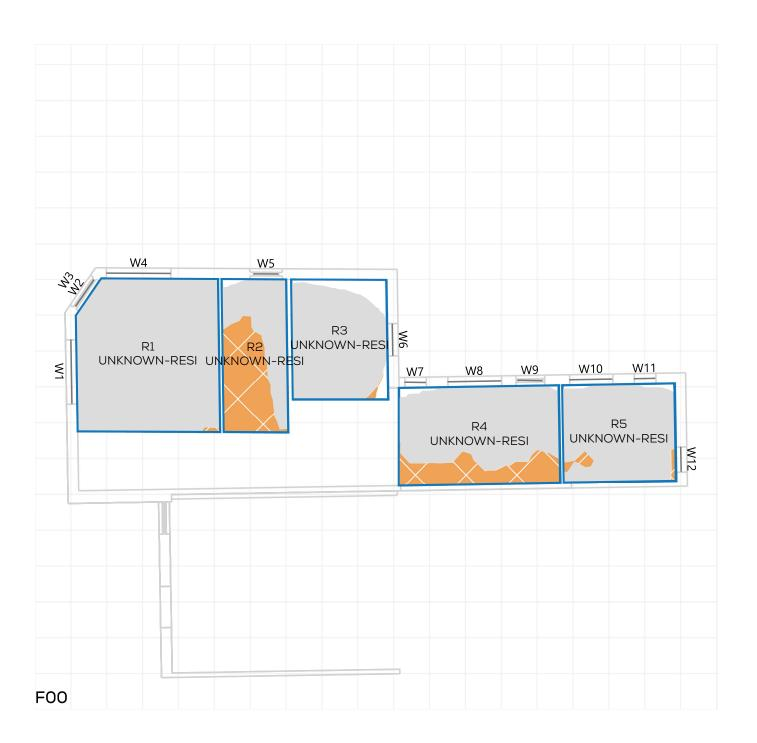




PROJECT: 14047 - CAMBRIDGE ROAD
REPORT TITLE: EXISTING VS. PROPOSED
ADDRESS: 61 CAMBRIDGE GROVE ROAD

DATE: 02/10/2020 SCHEME IR: IR23 (07.09.2020)







PROJECT: 14047 - CAMBRIDGE ROAD
REPORT TITLE: EXISTING VS. PROPOSED
ADDRESS: 61 CAMBRIDGE GROVE ROAD

DATE: 02/10/2020 SCHEME IR: IR23 (07.09.2020)



