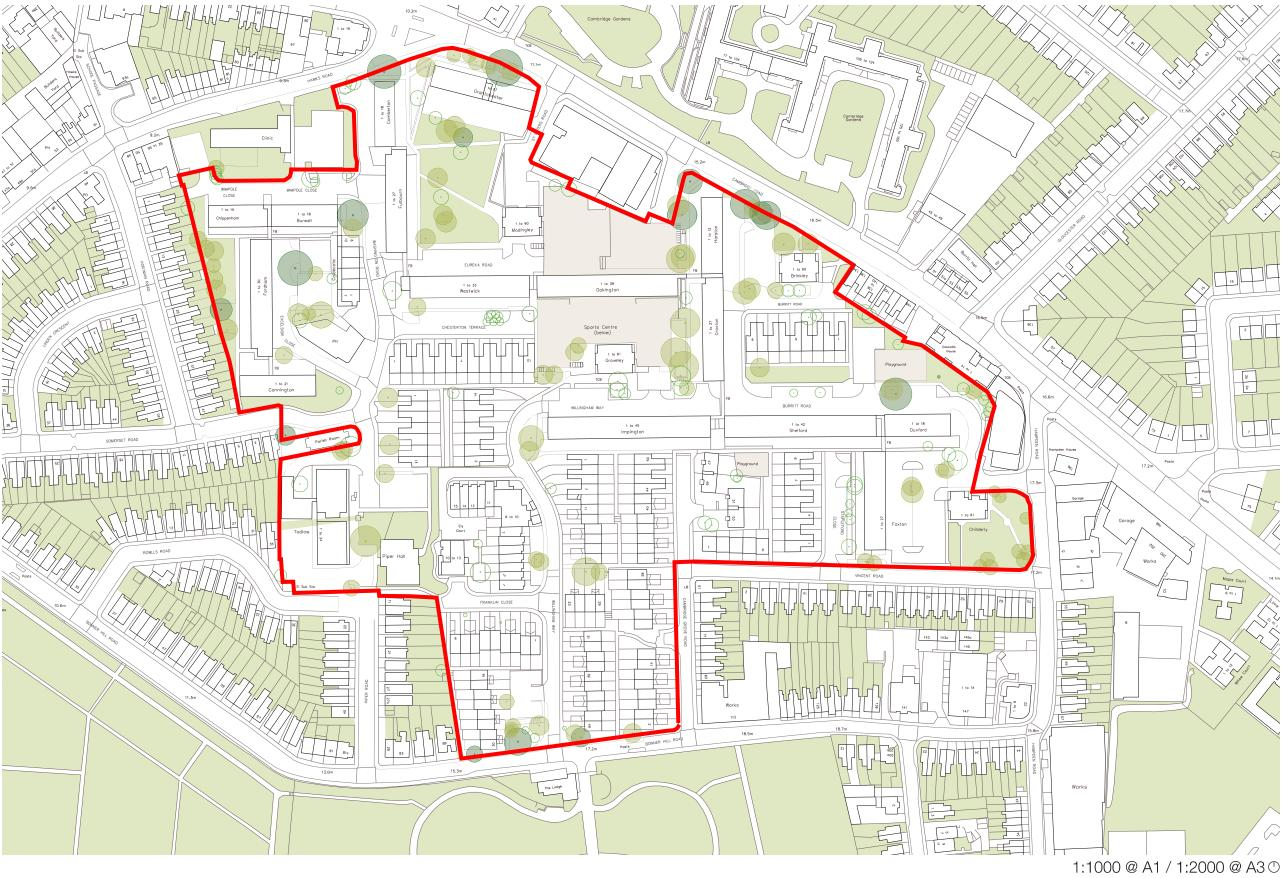


Appendix A – Existing Site and Boundary

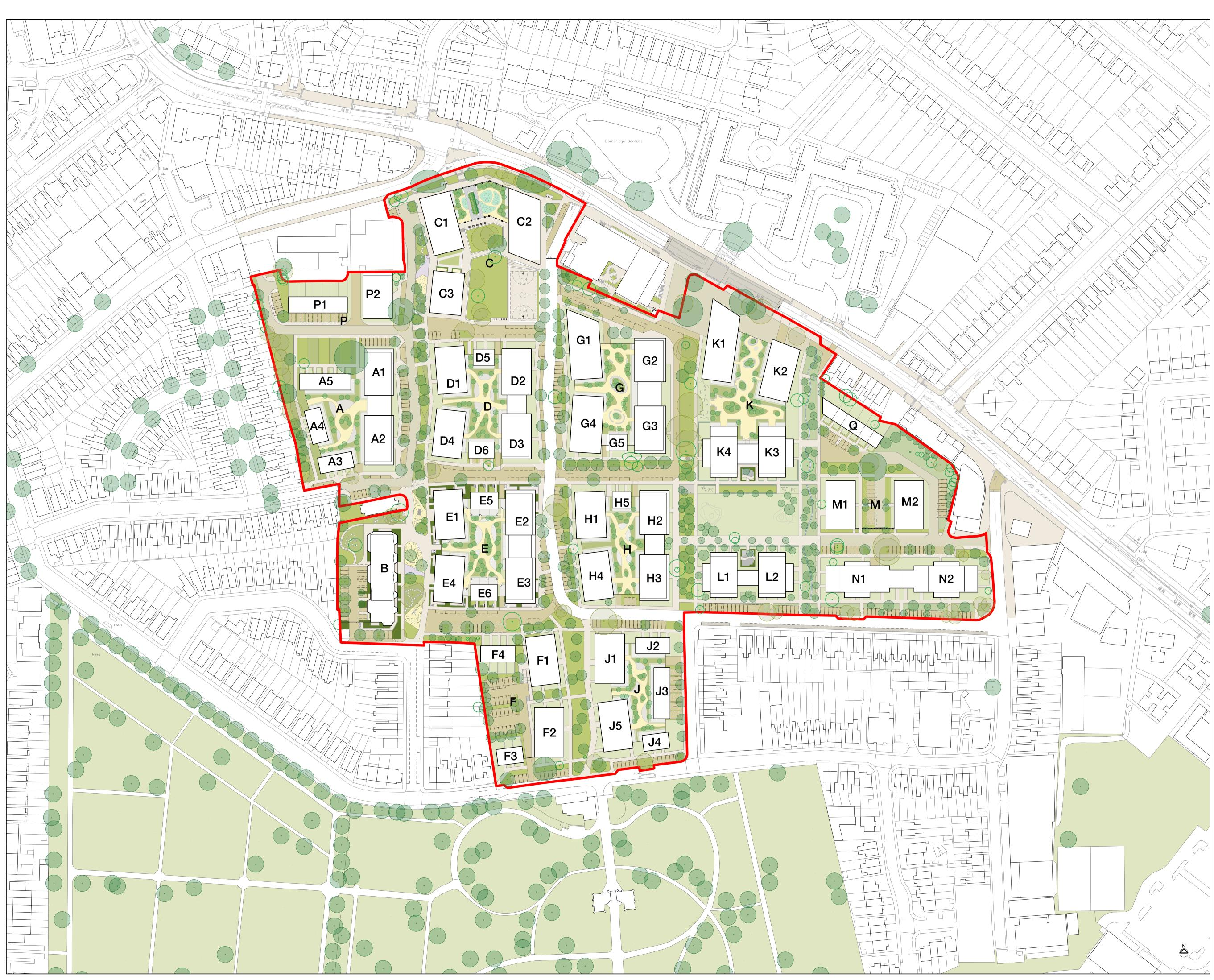


Cambridge Road

Patel Taylor



Appendix B – Masterplan Drawing



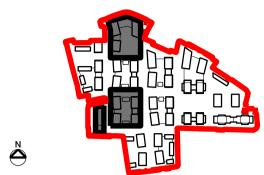
General Notes

DO NOT SCALE. All dimensions must be checked on site, errors are to be reported.

All illustrated material is subject to copyright. Unless otherwise agreed in writing, all rights to use this document are subject to payment of all Architect's charges. This document may only be used for the express purpose and project for which it has been created and delivered, as notified in writing by the Architect. This document may not be otherwise used or copied. Any unauthorised use of this document is at the user's sole risk and without limiting the Architect's rights the user releases and indemnifies the Architect from and against all loss so arising.

Contractors must ensure that cross referenced drawings and specifications noted on these drawings are checked on a regular basis to ensure that the latest revisions are used.

Key Plan



Client

Countryside Aurora House 71 – 75 Uxbridge Road London W5 5SL

Architect

Patel Taylor 48 Rawstorne Street London EC1V 7ND

Site Boundary

Planning boundary

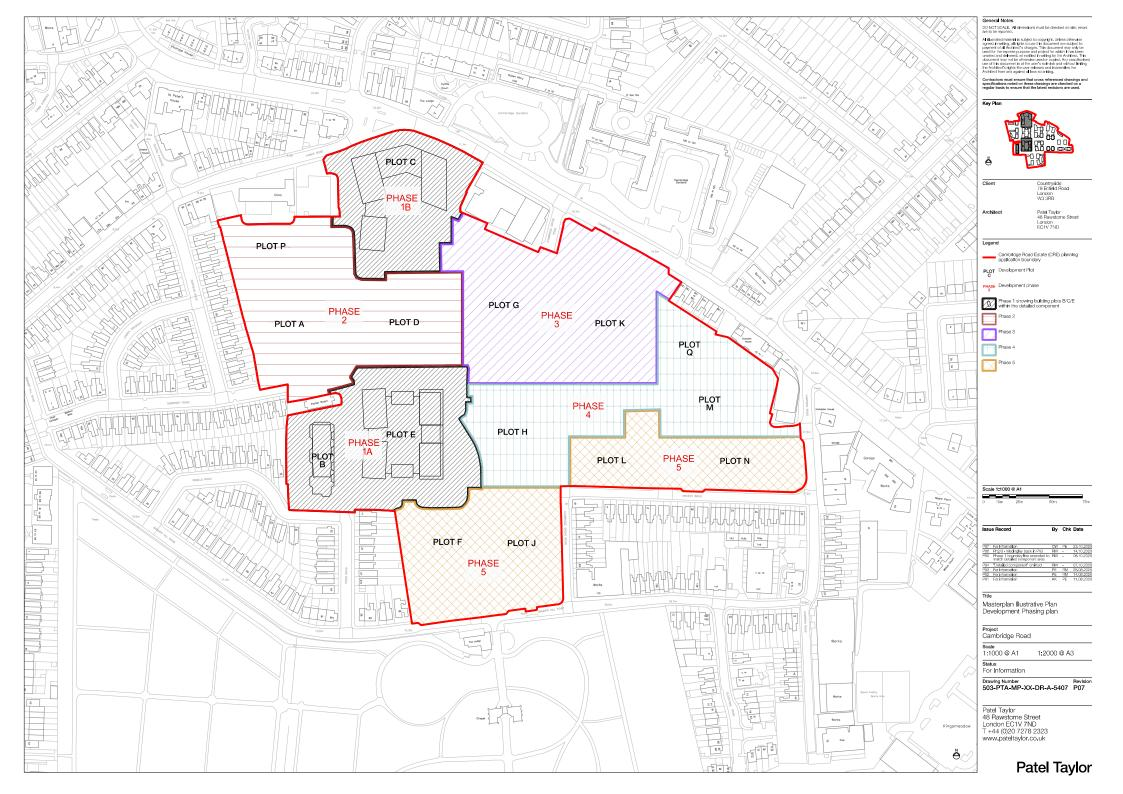
Scale	1:1000 @	2 A1				
0	10m	25m		50m		75m
Issue	Record			Ву	Chk	Date
	For Planning For Planning			TS AK	RM NE	16.11.20 13.11.20
	oosed r und floo	nasterp or plan	lan			
Proje Carr	ct nbridge	Road				
Scale 1:1C)00 @ A	1	1:2000 @ A3			
Statu For	s Plannin	g				
	ing Numb -PTA-N	er ∕IP-RF-	DR-A	\-1 2	01	Revision PL2
	el Taylor Rawstor	ne Stre	et			

48 Rawstorne Street London EC1V 7ND T +44 (0)20 7278 2323 www.pateltaylor.co.uk





Appendix C – Phasing Drawing





Appendix D – Environment Agency Flood Maps



Flood map for planning

Your reference AJC-Camb Rd Location (easting/northing) **519234/169038**

Created **20 Aug 2019 12:05**

Your selected location is in flood zone 1, an area with a low probability of flooding.

This means:

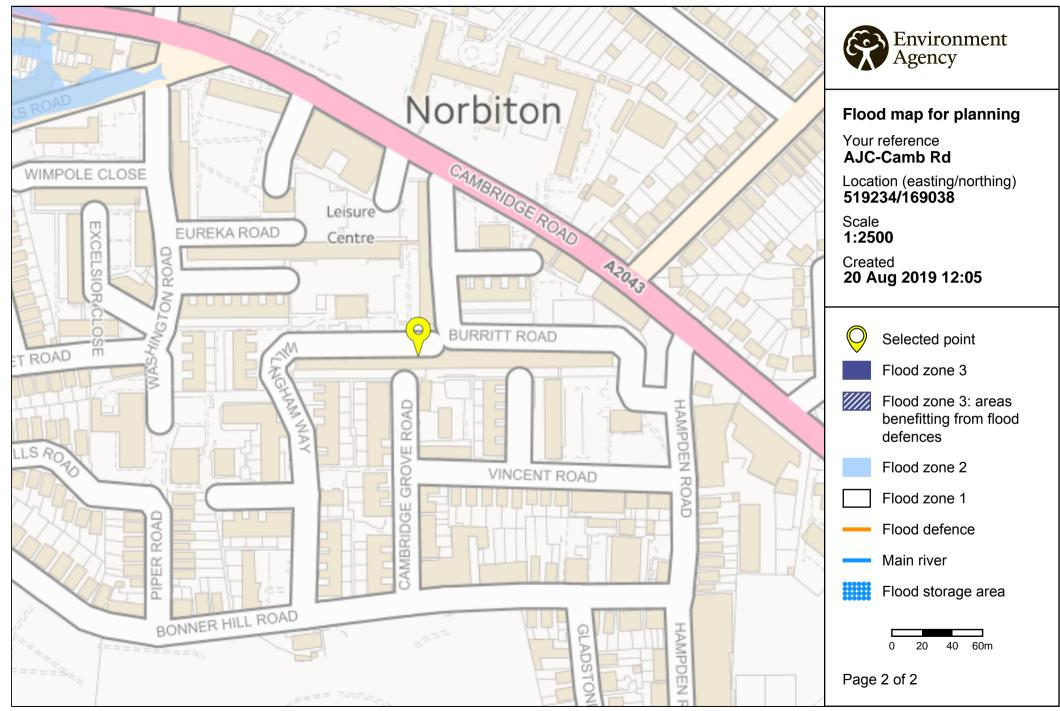
- you don't need to do a flood risk assessment if your development is smaller than 1 hectare and not affected by other sources of flooding
- you may need to do a flood risk assessment if your development is larger than 1 hectare or affected by other sources of flooding or in an area with critical drainage problems

Notes

The flood map for planning shows river and sea flooding data only. It doesn't include other sources of flooding. It is for use in development planning and flood risk assessments.

This information relates to the selected location and is not specific to any property within it. The map is updated regularly and is correct at the time of printing.

The Open Government Licence sets out the terms and conditions for using government data. https://www.nationalarchives.gov.uk/doc/open-government-licence/version/3/



© Environment Agency copyright and / or database rights 2018. All rights reserved. © Crown Copyright and database right 2018. Ordnance Survey licence number 100024198.