ROYAL BOROUGH OF KINGSTON UPON THAMES

ON-STREET CYCLE HANGARS - VARIOUS LOCATIONS (REF. KINGMAP0041)

THE KINGSTON UPON THAMES (FREE PARKING PLACES, LOADING PLACES AND WAITING, LOADING AND STOPPING RESTRICTIONS)

(AMENDMENT NO. *) ORDER 202*

THE KINGSTON UPON THAMES (CHARGED-FOR PARKING PLACES) (AMENDMENT NO. *) ORDER 202*

DOCUMENTS FOR INSPECTION

- 1. A copy of the notice to appear in the Surrey Comet and the London Gazette on 28th May 2020
- 2. The Council's statement of reasons for proposing to make the Orders
- 3. The draft Orders
- 4. Plans to indicate the locations and effect of the Orders

Available for inspection until further notice

ROYAL BOROUGH OF KINGSTON UPON THAMES

ON-STREET CYCLE HANGARS - VARIOUS LOCATIONS (REF. KINGMAP0041)

The Kingston upon Thames (Free Parking Places, Loading Places and Waiting, Loading and Stopping Restrictions) (Amendment No. *) Order 202*; and The Kingston upon Thames (Charged-For Parking Places) (Amendment No. *) Order 202*.

- 1. NOTICE IS HEREBY GIVEN that the Council of the Royal Borough of Kingston upon Thames propose to make the above-mentioned Orders under sections 6, 45, 46, 49 and 124 of and Part IV of Schedule 9 to the Road Traffic Regulation Act 1984, as amended.
- 2. The general effect of the Orders would be to provide a secure bicycle parking facility (cycle hangar) at each of the following locations;
 - (a) Adelaide Road, Surbiton (outside Dulverton Court) in place of part of an existing 'Permit holders only' parking place;
 - (b) Anglesea Road, Kingston (outside Warriner Cottage) in place of part of an existing 'shared use' parking place;
 - (c) Berrylands, Surbiton (outside No. 5);
 - (d) Bond Road, Surbiton (outside No. 55);
 - (e) Cadogan Road, Surbiton (opposite No. 48) in place of part of an existing 'shared use' parking place;
 - (f) Claremont Road, Surbiton (opposite Kingsley House) in place of part of an existing 'shared use' parking place;
 - (g) Elm Road, Kingston (opposite No. 94) in place of part of an existing 'shared use' parking place;
 - (h) Grayham Road, New Malden (outside No. 1);
 - (i) Hampden Road, Kingston (opposite No. 53) in place of part of an existing 'Permit holders only' parking place;
 - (j) Howard Road, Surbiton (at the side of No. 12 Berrylands Road);
 - (k) King Charles Road, Surbiton (outside Nos. 25-36 Headley);
 - (I) Lovelace Road, Surbiton (outside Lawson Court) in place of part of an existing 'Permit holders only' parking place;
 - (m) Maple Road, Surbiton (outside No. 82) in place of part of an existing 'Permit holders only' parking place;
 - (n) Oakhill Crescent, Surbiton (at the side of No. 8 Oakhill Road) in place of part of an existing 'Permit holders only' parking place;
 - (o) Princes Road, Kingston (outside No. 2) in place of part of an existing 'Permit holders only' parking place;
 - (p) St Andrew's Square, Surbiton (outside Malverosa) in place of part of an existing 'Permit holders only' parking place;
 - (q) St Mark's Hill, Surbiton (outside Assheton-Bennett House) in place of part of an existing 'Permit holders only' parking place;
 - (r) Surbiton Hill Park, Surbiton (outside No. 2);
 - (s) The Avenue, Surbiton (outside Wren Court);
 - (t) Warwick Road, New Malden (opposite No. 12); and
 - (u) Windmill Rise, Kingston (opposite No. 4) in place of part of an existing 'Permit holders only' parking place.

Each cycle hangar (2.55 metres long) would store up to six bicycles. There would be an annual rental charge of £70.00 for storage space for one bicycle in the cycle hangar.

3. Due to the current Coronavirus pandemic, the proposed Orders and other documents giving more detailed particulars of the proposed Orders (proposal documents) cannot

currently be inspected at Guildhall 2. However, in line with guidance from the Department for Transport, the following alternative arrangements have been made;

- a) the proposal documents can be inspected online at www.kingston.gov.uk/downloads/200319/tmos_open_for_statutory_consultation;
 and
- b) copies of the proposal documents can also be obtained by calling 020 8547 5000 (between 9 a.m. and 5 p.m. on Mondays to Fridays) or by emailing TMO@kingston.gov.uk.
- 4. Persons desiring to object to any of the proposals or make any other representations in respect of them, should send a statement in writing to that effect and, in the case of an objection, stating the grounds thereof to the Council in this matter to either The Director of Corporate and Communities, Traffic Order Section, Guildhall 2, Kingston upon Thames, Surrey KT1 1EU or email TMO@kingston.gov.uk, quoting reference KingMap0041 by 18th June 2020.

Dated 28th May 2020.
MERVYN BARTLETT
Group Manager – Highways and Transport (Environment)

Note: Persons responding to the proposed Orders should be aware that the Council may be legally obliged to disclose the information provided to third parties.

ROYAL BOROUGH OF KINGSTON UPON THAMES

ON-STREET CYCLE HANGARS - VARIOUS LOCATIONS (REF. KINGMAP0041)

THE KINGSTON UPON THAMES (FREE PARKING PLACES, LOADING PLACES AND WAITING, LOADING AND STOPPING RESTRICTIONS)

(AMENDMENT NO. *) ORDER 202*

THE KINGSTON UPON THAMES (CHARGED-FOR PARKING PLACES) (AMENDMENT NO. *) ORDER 202*

STATEMENT OF REASONS

The introduction of on-street cycle hangars is intended to provide secure cycle parking (for 6 bicycles at each location) as part of the Council's efforts to meet increasing demands for sustainable forms of transport.



202* No. *

THE KINGSTON UPON THAMES (CHARGED-FOR PARKING PLACES) (AMENDMENT NO. *) ORDER 202*

Made :- * 202*

Coming into force :- * 202*

The Council of the Royal Borough of Kingston upon Thames, after consulting the Commissioner of Police of the Metropolis, in exercise of the powers conferred by sections 45, 46, 49 and 124 of and Part IV of Schedule 9 to the Road Traffic Regulation Act 1984(a) as amended by section 8 of and Part I of Schedule 5 to the Local Government Act 1985(b), and of all other powers thereunto enabling, hereby make the following Order: -

- 1. This Order shall come into force on * 202* and may be cited as the Kingston upon Thames (Charged-For Parking Places) (Amendment No. *) Order 202*.
- 2. In this Order:-
 - (1) "the Order of 2018" means the Kingston upon Thames (Charged-For Parking Places) (No. 2) Consolidation Order 2018(c);
 - (2) the expression "enactment" means any enactment, whether public general or local, and includes any order, byelaw, rule, regulation, scheme or other instrument having effect by virtue of an enactment; and
 - (3) any reference in this Order to any enactment shall be construed as a reference to that enactment as amended, applied, consolidated, re-enacted by or as having effect by virtue of any subsequent enactment.
- 3. (1) Without prejudice to the validity of anything done or to any liability incurred in respect of any act or omission before the coming into operation of this Order, the Order of 2018 shall have effect as though for the map tile attached to that Order and specified in column 1 of the Schedule to this Order, there were substituted the map tile attached to this Order and specified in relation thereto in column 2 of the Schedule to this Order.
 - (2) The substitution of any map tile referred to in Article 3.1 of this Order will have the effect of revoking any provision provided or designated by a previous version of that map tile and not incorporated into the latest version.

(a) 1984 c.27 (b) 1985 c.51 (c) RBK 2018/37

Group Manager – Highways and Transport Communities

(The officer appointed for this purpose)

EXPLANATORY NOTE

(This Note is not part of the Order but is intended to indicate its general purport.)

This Order further amends the Kingston upon Thames (Charged-For Parking Places) (No. 2) Consolidation Order 2018, so as to provide a secure bicycle parking facility (cycle hangar) at each of the following locations;

- Adelaide Road, Surbiton (outside Dulverton Court) in place of part of an existing 'Permit holders only' parking place;
- Anglesea Road, Kingston (outside Warriner Cottage) in place of part of an existing 'shared use' parking place;
- Berrylands, Surbiton (outside No. 5);
- Bond Road, Surbiton (outside No. 55);
- Cadogan Road, Surbiton (opposite No. 48) in place of part of an existing 'shared use' parking place;
- Claremont Road, Surbiton (opposite Kingsley House) in place of part of an existing 'shared use' parking place;
- Elm Road, Kingston (opposite No. 94) in place of part of an existing 'shared use' parking place;
- Grayham Road, New Malden (outside No. 1);
- Hampden Road, Kingston (opposite No. 53) in place of part of an existing 'Permit holders only' parking place;
- Howard Road, Surbiton (at the side of No. 12 Berrylands Road);
- King Charles Road, Surbiton (outside Nos. 25-36 Headley);
- Lovelace Road, Surbiton (outside Lawson Court) in place of part of an existing 'Permit holders only' parking place;
- Maple Road, Surbiton (outside No. 82) in place of part of an existing 'Permit holders only' parking place:
- Oakhill Crescent, Surbiton (at the side of No. 8 Oakhill Road) in place of part of an existing 'Permit holders only' parking place;
- Princes Road, Kingston (outside No. 2) in place of part of an existing 'Permit holders only' parking place;
- St Andrew's Square, Surbiton (outside Malverosa) in place of part of an existing 'Permit holders only' parking place;
- St Mark's Hill, Surbiton (outside Assheton-Bennett House) in place of part of an existing 'Permit holders only' parking place;
- Surbiton Hill Park, Surbiton (outside No. 2);
- The Avenue, Surbiton (outside Wren Court);
- Warwick Road, New Malden (opposite No. 12); and
- Windmill Rise, Kingston (opposite No. 4) in place of part of an existing 'Permit holders only' parking place.

Schedule (see Article 3)

Map tile attached to the Order of 2018	Map tile attached to this Order
1	2
Map Tile Ref: AA18, Version 1	Map Tile Ref: AA18, Version *
Map Tile Ref: AA19, Version 1	Map Tile Ref: AA19, Version *
Map Tile Ref: AD15, Version 1	Map Tile Ref: AD15, Version *
Map Tile Ref: AD17, Version 1	Map Tile Ref: AD17, Version *
Map Tile Ref: AE15, Version 1	Map Tile Ref: AE15, Version *
Map Tile Ref: AK18, Version 1	Map Tile Ref: AK18, Version *
Map Tile Ref: AL21, Version 1	Map Tile Ref: AL21, Version *
Map Tile Ref: AM21, Version 1	Map Tile Ref: AM21, Version *
Map Tile Ref: AP12, Version 1	Map Tile Ref: AP12, Version *
Map Tile Ref: AP13, Version 1	Map Tile Ref: AP13, Version *
Map Tile Ref: AP23, Version 1	Map Tile Ref: AP23, Version *
Map Tile Ref: AS11, Version 1	Map Tile Ref: AS11, Version *
Map Tile Ref: AS13, Version 1	Map Tile Ref: AS13, Version *
Map Tile Ref: AT12, Version 1	Map Tile Ref: AT12, Version *
Map Tile Ref: AT13, Version 1	Map Tile Ref: AT13, Version *
Map Tile Ref: AT14, Version 1	Map Tile Ref: AT14, Version *
Map Tile Ref: AT15, Version 1	Map Tile Ref: AT15, Version *
Map Tile Ref: AU11, Version 1	Map Tile Ref: AU11, Version *
Map Tile Ref: AU15, Version 1	Map Tile Ref: AU15, Version *
Map Tile Ref: AV16, Version 1	Map Tile Ref: AV16, Version *
Map Tile Ref: AW16, Version 1	Map Tile Ref: AW16, Version *
Map Tile Ref: AX14, Version 1	Map Tile Ref: AX14, Version *
Map Tile Ref: AX16, Version 1	Map Tile Ref: AX16, Version *
Map Tile Ref: AY12, Version 1	Map Tile Ref: AY12, Version *
Map Tile Ref: BE15, Version 1	Map Tile Ref: BE15, Version *



202* No. *

THE KINGSTON UPON THAMES (FREE PARKING PLACES, LOADING PLACES AND WAITING, LOADING AND STOPPING RESTRICTIONS) (AMENDMENT NO. *) ORDER 202*

Made :- * 202*

Coming into force :- * 202*

The Council of the Royal Borough of Kingston upon Thames, after consulting the Commissioner of Police of the Metropolis, in exercise of the powers conferred by sections 6 and 124 of and Part IV of Schedule 9 to the Road Traffic Regulation Act 1984(a) as amended by section 8 of and Part I of Schedule 5 to the Local Government Act 1985(b), and of all other powers thereunto enabling, hereby make the following Order: -

- 1. This Order shall come into force on * 202* and may be cited as the Kingston upon Thames (Free Parking Places, Loading Places and Waiting, Loading and Stopping Restrictions) (Amendment No. *) Order 202*.
- 2. In this Order:-
 - "the Order of 2018" means the Kingston upon Thames (Free Parking Places, Loading Places and Waiting, Loading and Stopping Restrictions) (No. 2) Consolidation Order 2018(c);
 - (2) the expression "enactment" means any enactment, whether public general or local, and includes any order, byelaw, rule, regulation, scheme or other instrument having effect by virtue of an enactment; and
 - (3) any reference in this Order to any enactment shall be construed as a reference to that enactment as amended, applied, consolidated, re-enacted by or as having effect by virtue of any subsequent enactment.
- 3. (1) Without prejudice to the validity of anything done or to any liability incurred in respect of any act or omission before the coming into operation of this Order, the Order of 2018 shall have effect as though for the map tile attached to that Order and specified in column 1 of the Schedule to this Order, there were substituted the map tile attached to this Order and specified in relation thereto in column 2 of the Schedule to this Order.
 - (2) The substitution of any map tile referred to in Article 3.1 of this Order will have the effect of revoking any provision provided or designated by a previous version of that map tile and not incorporated into the latest version.

(a) 1984 c.27 (b) 1985 c.51 (c) RBK 2018/38

Group Manager – Highways and Transport Communities

(The officer appointed for this purpose)

EXPLANATORY NOTE

(This Note is not part of the Order but is intended to indicate its general purport.)

This Order further amends the Kingston upon Thames (Free Parking Places, Loading Places and Waiting, Loading and Stopping Restrictions) (No. 2) Consolidation Order 2018, so as to provide a secure bicycle parking facility (cycle hangar) at each of the following locations;

- Adelaide Road, Surbiton (outside Dulverton Court) in place of part of an existing 'Permit holders only' parking place;
- Anglesea Road, Kingston (outside Warriner Cottage) in place of part of an existing 'shared use' parking place;
- Berrylands, Surbiton (outside No. 5);
- Bond Road, Surbiton (outside No. 55);
- Cadogan Road, Surbiton (opposite No. 48) in place of part of an existing 'shared use' parking place;
- Claremont Road, Surbiton (opposite Kingsley House) in place of part of an existing 'shared use' parking place;
- Elm Road, Kingston (opposite No. 94) in place of part of an existing 'shared use' parking place;
- Grayham Road, New Malden (outside No. 1);
- Hampden Road, Kingston (opposite No. 53) in place of part of an existing 'Permit holders only' parking place;
- Howard Road, Surbiton (at the side of No. 12 Berrylands Road);
- King Charles Road, Surbiton (outside Nos. 25-36 Headley);
- Lovelace Road, Surbiton (outside Lawson Court) in place of part of an existing 'Permit holders only' parking place;
- Maple Road, Surbiton (outside No. 82) in place of part of an existing 'Permit holders only' parking place;
- Oakhill Crescent, Surbiton (at the side of No. 8 Oakhill Road) in place of part of an existing 'Permit holders only' parking place;
- Princes Road, Kingston (outside No. 2) in place of part of an existing 'Permit holders only' parking place;
- St Andrew's Square, Surbiton (outside Malverosa) in place of part of an existing 'Permit holders only' parking place;
- St Mark's Hill, Surbiton (outside Assheton-Bennett House) in place of part of an existing 'Permit holders only' parking place;
- Surbiton Hill Park, Surbiton (outside No. 2);
- The Avenue, Surbiton (outside Wren Court);
- Warwick Road, New Malden (opposite No. 12); and
- Windmill Rise, Kingston (opposite No. 4) in place of part of an existing 'Permit holders only' parking place.

Schedule (see Article 3)

Map tile attached to the Order of 2018	Map tile attached to this Order
1	2
Map Tile Ref: AA18, Version 1	Map Tile Ref: AA18, Version *
Map Tile Ref: AA19, Version 1	Map Tile Ref: AA19, Version *
Map Tile Ref: AD15, Version 1	Map Tile Ref: AD15, Version *
Map Tile Ref: AD17, Version 1	Map Tile Ref: AD17, Version *
Map Tile Ref: AE15, Version 1	Map Tile Ref: AE15, Version *
Map Tile Ref: AK18, Version 1	Map Tile Ref: AK18, Version *
Map Tile Ref: AL21, Version 1	Map Tile Ref: AL21, Version *
Map Tile Ref: AM21, Version 1	Map Tile Ref: AM21, Version *
Map Tile Ref: AP12, Version 1	Map Tile Ref: AP12, Version *
Map Tile Ref: AP13, Version 1	Map Tile Ref: AP13, Version *
Map Tile Ref: AP23, Version 1	Map Tile Ref: AP23, Version *
Map Tile Ref: AS11, Version 1	Map Tile Ref: AS11, Version *
Map Tile Ref: AS13, Version 1	Map Tile Ref: AS13, Version *
Map Tile Ref: AT12, Version 1	Map Tile Ref: AT12, Version *
Map Tile Ref: AT13, Version 1	Map Tile Ref: AT13, Version *
Map Tile Ref: AT14, Version 1	Map Tile Ref: AT14, Version *
Map Tile Ref: AT15, Version 1	Map Tile Ref: AT15, Version *
Map Tile Ref: AU11, Version 1	Map Tile Ref: AU11, Version *
Map Tile Ref: AU15, Version 1	Map Tile Ref: AU15, Version *
Map Tile Ref: AV16, Version 1	Map Tile Ref: AV16, Version *
Map Tile Ref: AW16, Version 1	Map Tile Ref: AW16, Version *
Map Tile Ref: AX14, Version 1	Map Tile Ref: AX14, Version *
Map Tile Ref: AX16, Version 1	Map Tile Ref: AX16, Version *
Map Tile Ref: AY12, Version 1	Map Tile Ref: AY12, Version *
Map Tile Ref: BE15, Version 1	Map Tile Ref: BE15, Version *

ROYAL BOROUGH OF KINGSTON UPON THAMES

ON-STREET CYCLE HANGARS - VARIOUS LOCATIONS (REF. KINGMAP0041)

THE KINGSTON UPON THAMES (FREE PARKING PLACES, LOADING PLACES AND WAITING, LOADING AND STOPPING RESTRICTIONS)

(AMENDMENT NO. *) ORDER 202*

THE KINGSTON UPON THAMES (CHARGED-FOR PARKING PLACES) (AMENDMENT NO. *) ORDER 202*

Road Name	Tile Ref.
Adelaide Road, Surbiton	AT13
Anglesea Road, Kingston	AP12, AP13
Berrylands, Surbiton	AV16
Bond Road, Surbiton	BE15
Cadogan Road, Surbiton	AS11
Claremont Road, Surbiton	AT13
Dickerage Lane, New Malden	AL21, AM21
Dutch Gardens, Kingston	AA19
Elm Road, Kingston	AD15, AE15
Grayham Road, New Malden	AP23
Hampden Road, Kingston	AK18
Heatherdale Close, Kingston	AA18, AA19
Howard Road, Surbiton	AU15
King Charles Road, Surbiton	AW16, AX16
Lovelace Road, Surbiton	AY12
Maple Road, Surbiton	AT12
Oakhill Crescent, Surbiton	AX14
Princes Road, Kingston	AD17
St Andrews Square, Surbiton	AU11
St Marks Hill, Surbiton	AT14
Surbiton Hill Park, Surbiton	AT15
The Avenue, Surbiton	AV16
Warwick Road, New Malden	AL21
Windmill Rise, Kingston	AA19

Map Legend

Order Items			No Loading		
	Doctors Bay		No Loading Mon-Sat 7am-10am and 4pm-7pm	— × — × —	Permit Holders Only Mon-Sat 8:30am-6:30pm and Sun 11am-5pm Zone B
	Ambulance Bay		No Loading 7am-midnight		Permit Holders Only Mon-Sat 8am-6:30pm Zone S
	Bus Parking Place		No Loading 7am-7pm		Permit Holders Only Mon-Fri 10am-3pm Zone N
	Car Club Bay Only Disabled Badge Holders Only				
	Limited Waiting Bay		No Loading Mon-Sat 8:30am-6:30pm		Permit Holders Only Mon-Sat 8:30am-6:30pm Zone N
	No Waiting	××	No Loading Mon-Fri 8am-9:30am and 4:30pm-6:30pm	•••••	Permit Holders Only Mon-Fri 8am-6:30pm Zone S
	No Waiting Mon-Sat 8:30am-6:30pm		No Loading Mon-Sat 8am-6:30pm		Permit Holders Only Mon-Fri 10am-3:30pm Zone B
			1.0 Loaning mon out out of the coop		Shared Use Bays
	No Waiting Mon-Fri 8:30am-6:30pm		No Loading At Any Time		Taxi Rank
	No Waiting Mon-Sat 8am-6:30pm		Loading Bay		Permit Holders B or Pay & Display Mon-Sat 8:30am-6:30pm max stay 4 hours, no return within 2 hours
	No Waiting 7am-7pm		Electric Vehicle Recharching Point Motorcycle Parking Only	+ + + + + + + + + + + + + + + + + + + +	Permit Holders C or Pay & Display Mon-Sat 11am-2pm max stay 2 hours, no return within 2 hours
	No Waiting Mon-Sat 8:30am-10:30pm and Sun 11am-10:30pm	n	Parking Bay		Permit Parking Areas
	No Waiting Mon-Fri 10am-3pm		Payment Parking		Pedestrian Zone No Waiting At Any Time
	No Waiting Mon-Sat 8:30am-6:30pm and Sun 11am-5pm		Permit Parking Bay		Experimental Orders (see label)
	No Waiting Mon-Sat 7am-7pm		Permit Holders Only Mon-Sat 8:30am-6:30pm Zone B	Inventory Items	
	No Waiting Mon-Fri 10am-4pm		Permit Holders Unly Mon-Fri 8:30am-6:30pm Zone V	• • • • • •	No Stopping Mon-Fri 8am-4:30pm 01 Jan-31 Jul and 8am-4:30pm 01 Sept 31 Dec on School Entrance Markings
	No Waiting Mon-Fri 8am-6:30pm		Permit Holders Only Mon-Fri 8:30am-6:30pm Zone G	******	No Stopping on School Entrance Markings
	No Waiting Mon-Fri 8am-9:30am and 4:30pm-6:30pm		Permit Holders Only Mon-Sat 8am-6:30pm Zone T		Crossing
				+++++++	Zebra Crossing
	No Waiting Mon-Fri 10am-3:30pm		Permit Holders Only Mon-Fri 10am-4pm Zone R		2 Wheel Footway Parking
+ + + + + + + + + + + + + + + + + + + +	No Waiting Mon-Sat 11am-2pm				Bus Stop/Stand
	No Waiting At Any Time	${\displaystyle \longmapsto}{\displaystyle \longmapsto}{\displaystyle \vdash}$	Permit Holders Only Mon-Sat 8:30am-6:30pm Zone G1		Box Junction
	• ,				Cycle Stand



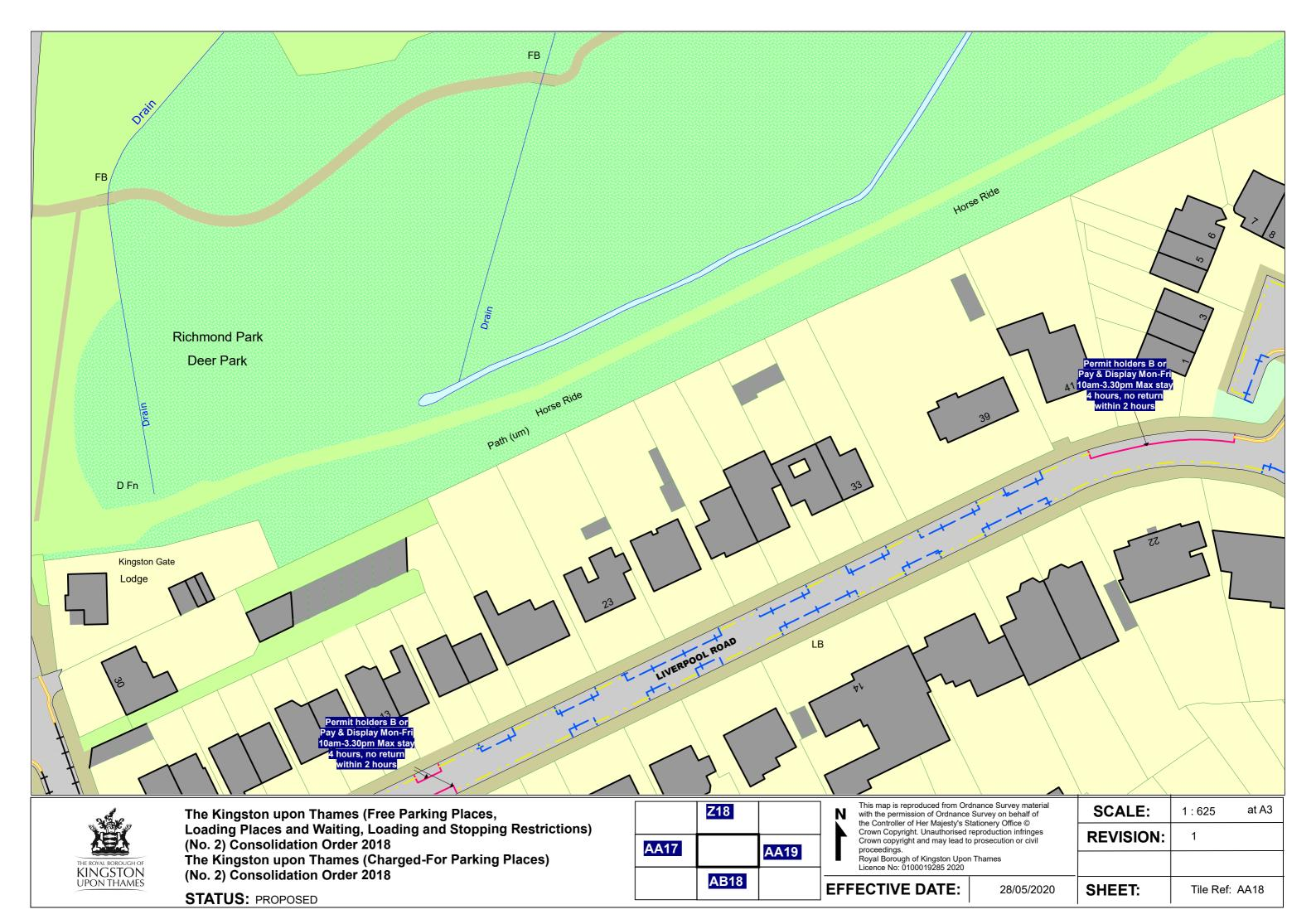
ORDER TITLES:

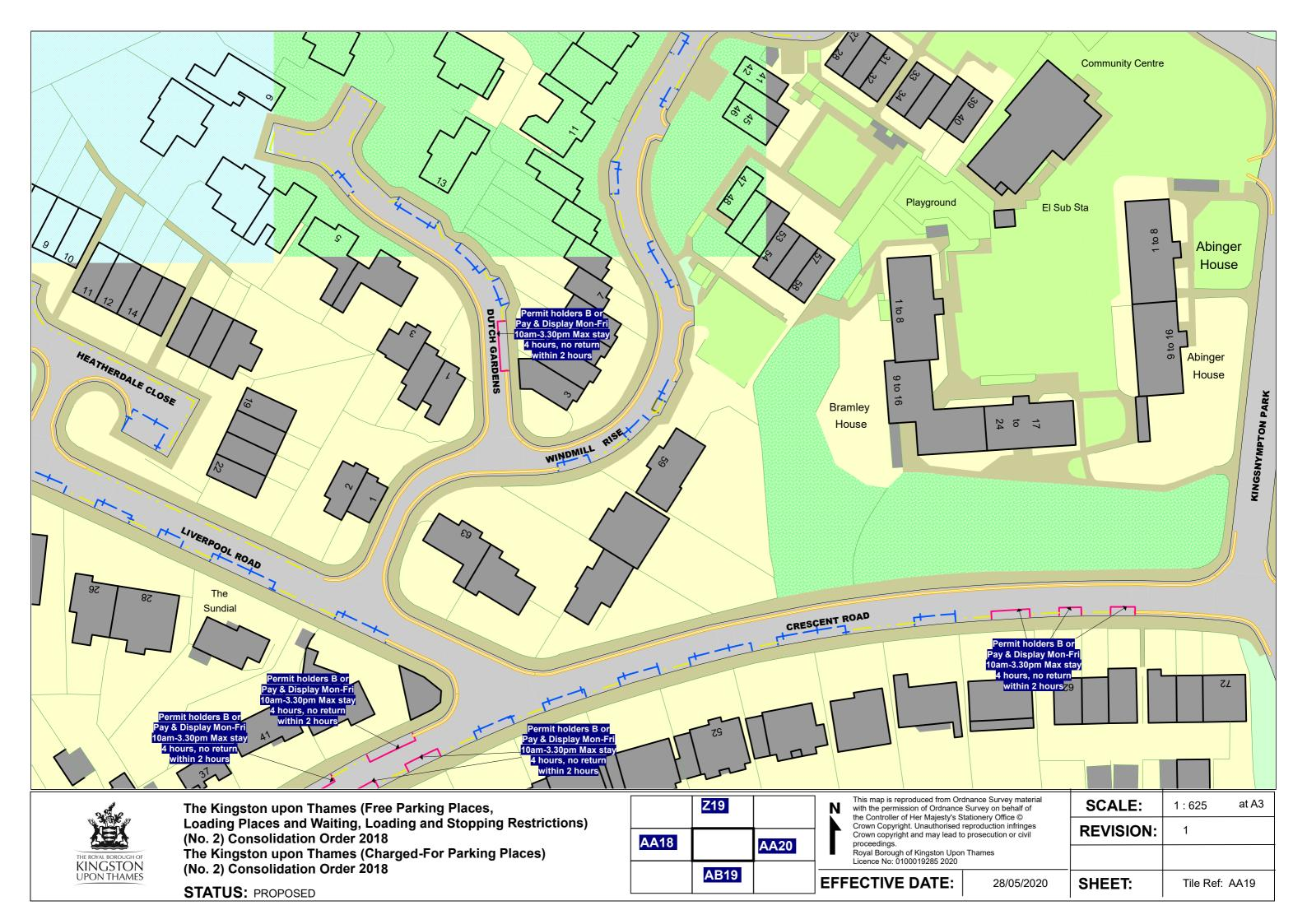
Certain restrictions have been individually labelled on map schedules

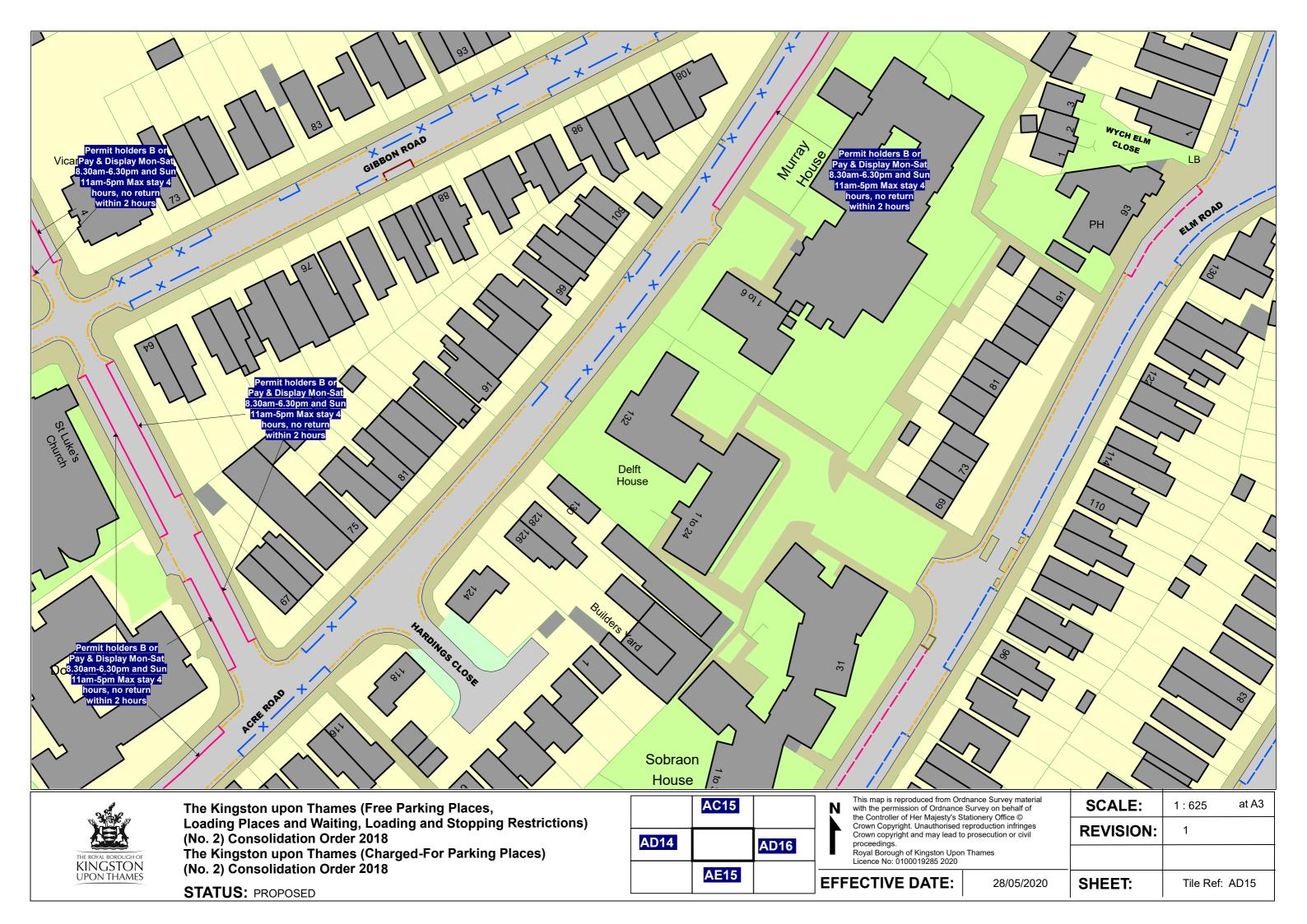
The Royal Borough of Kingston upon Thames (Charged-for Parking Places) Consolidation Order 2018

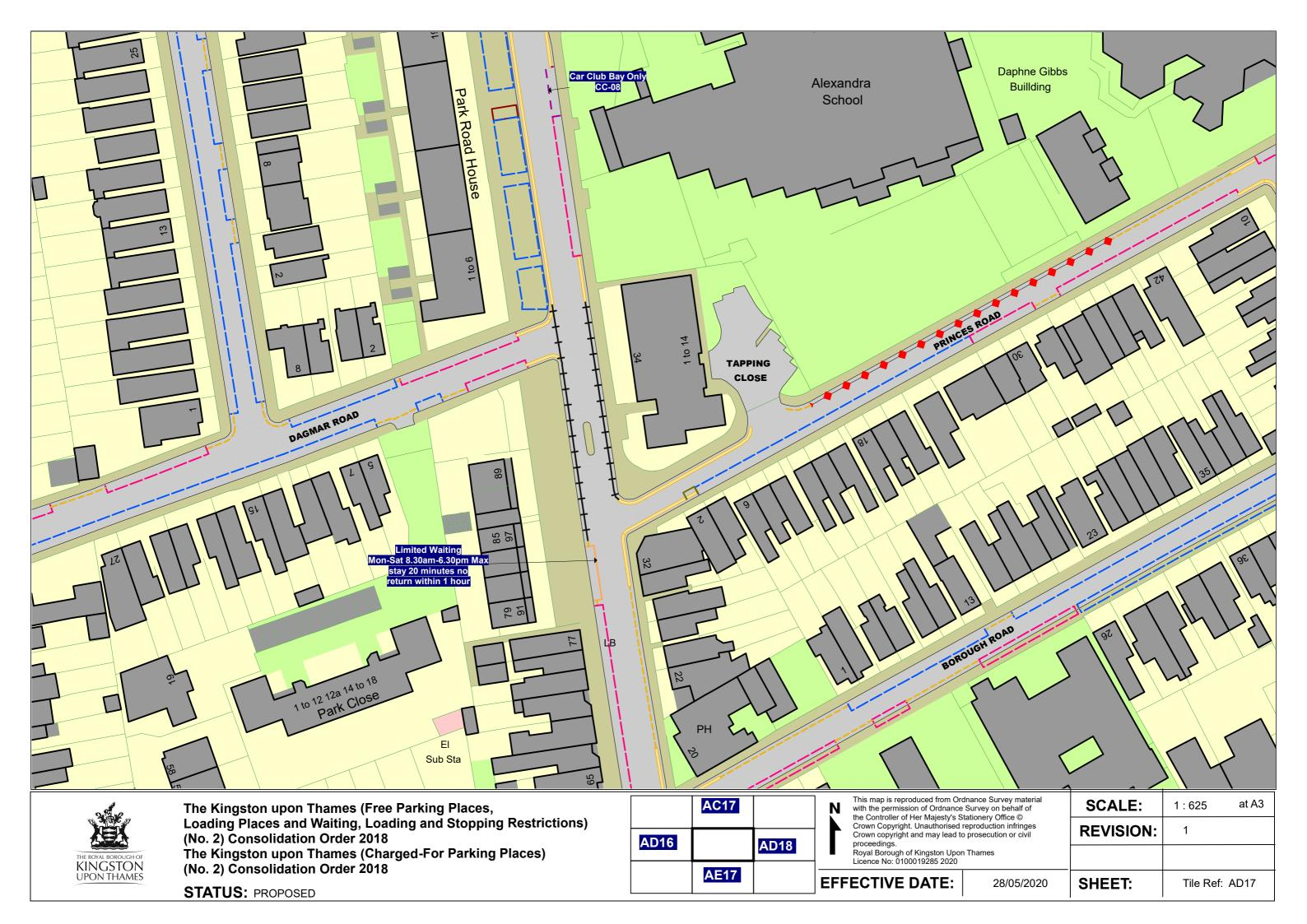
Updated version comes into effect on ***month***

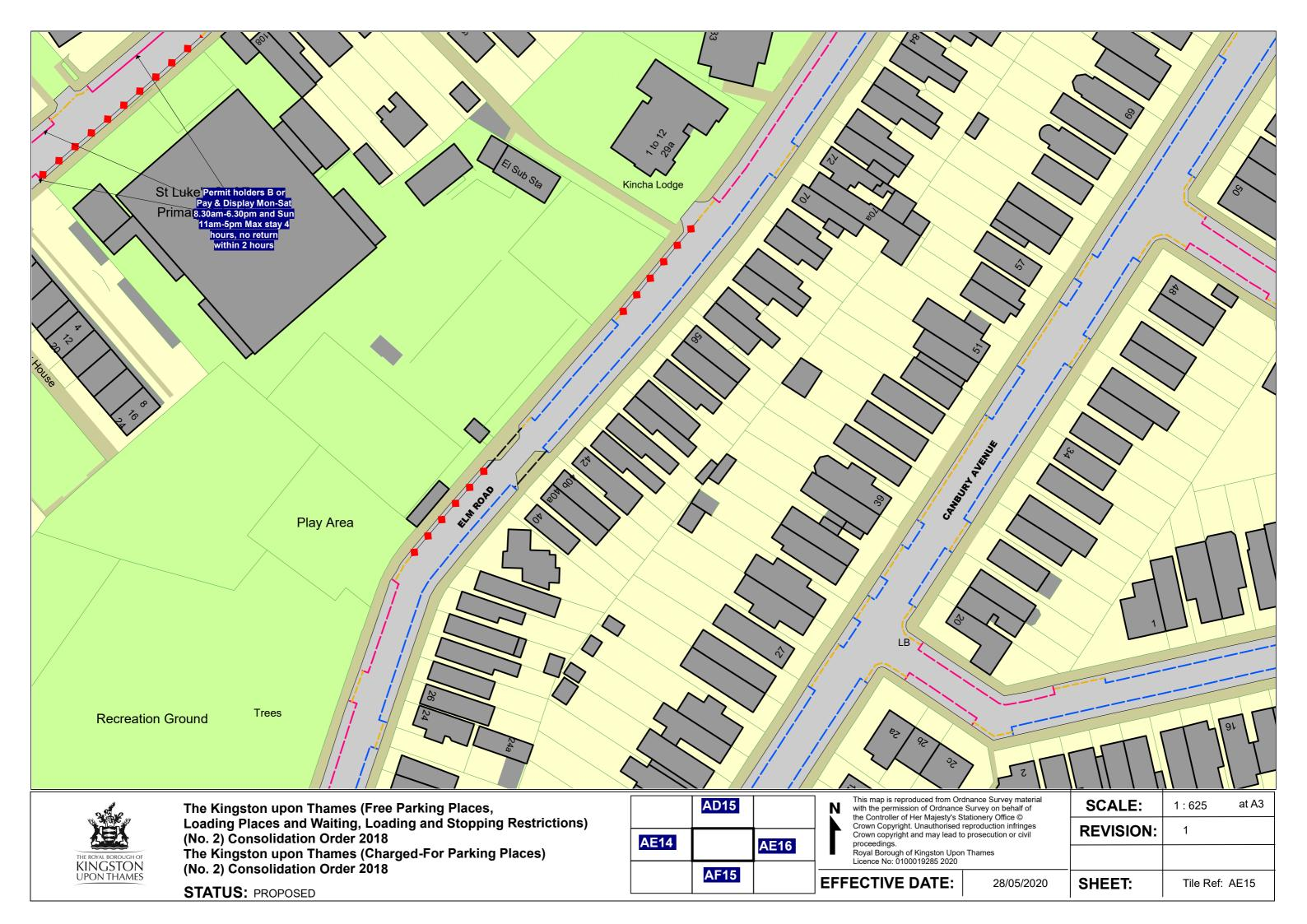
The Royal Borough of Kingston upon Thames (Free Parking Places, Loading Places and Waiting, Loading and Stopping Restrictions) Consolidation Order 2018

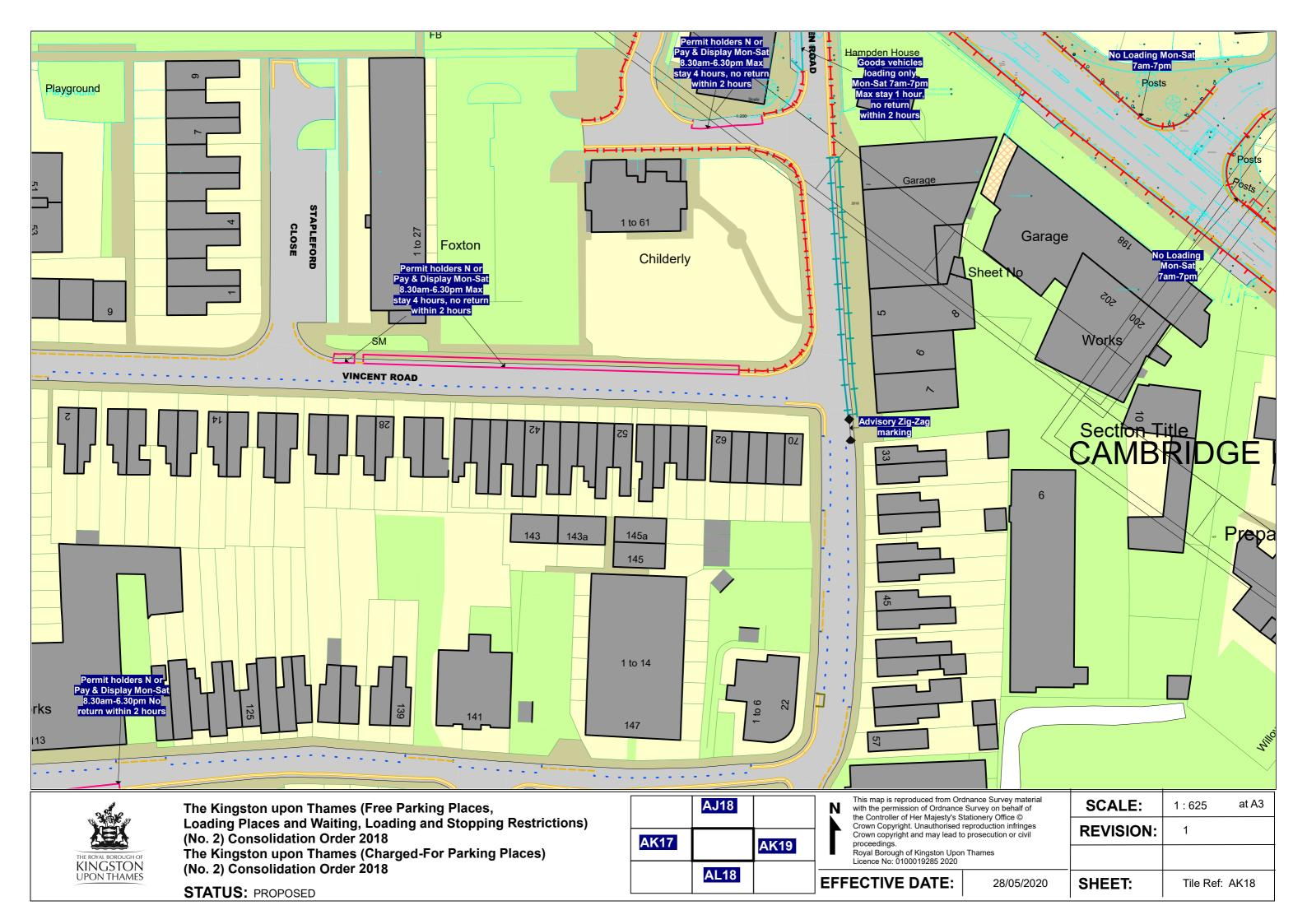


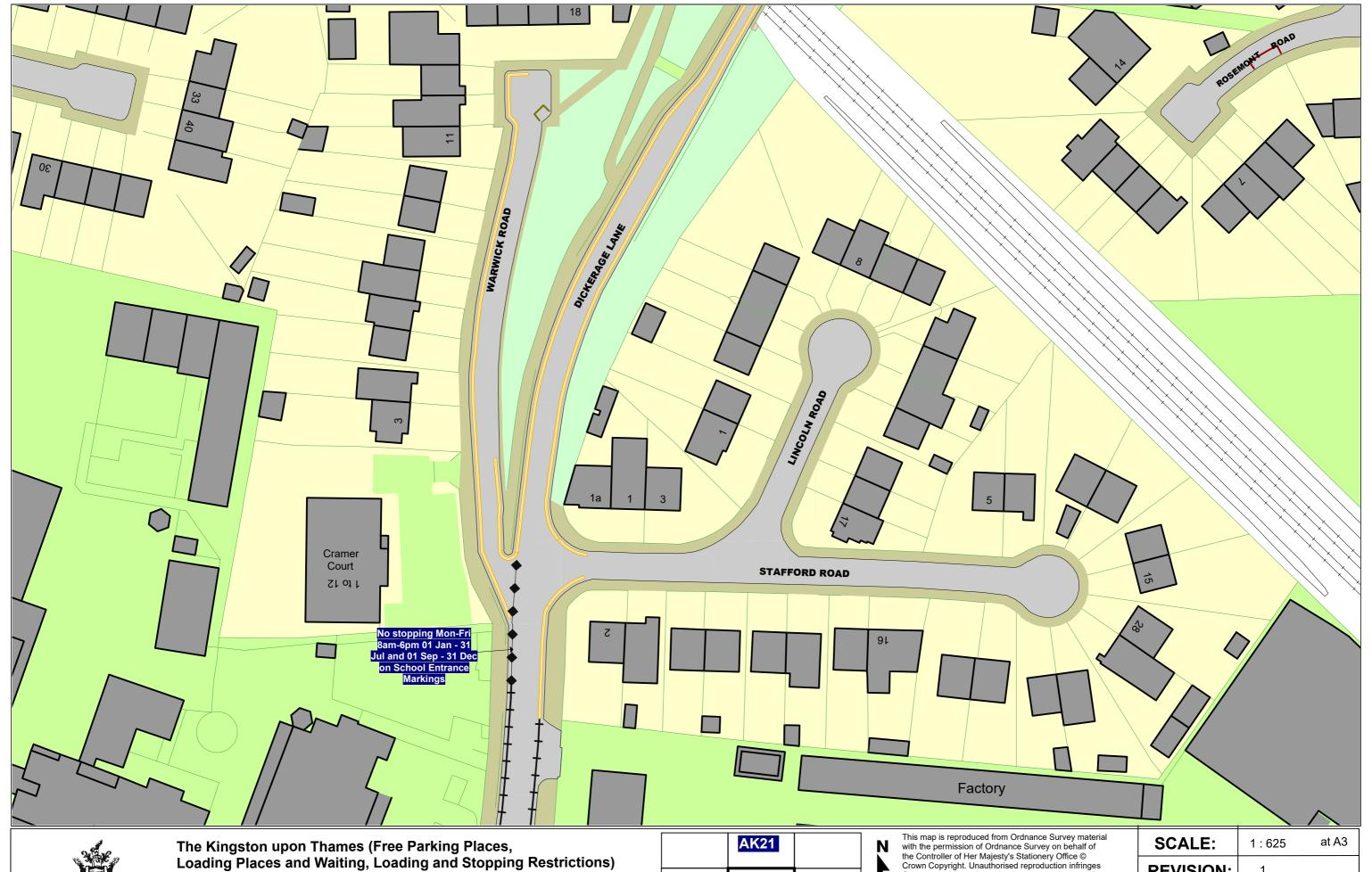














The Kingston upon Thames (Charged-For Parking Places) (No. 2) Consolidation Order 2018

STATUS: PROPOSED

	AK21	
AL20		AL22
	AM21	

This map is reproduced from Ordnance Survey material with the permission of Ordnance Survey on behalf of the Controller of Her Majesty's Stationery Office © Crown Copyright. Unauthorised reproduction infringes Crown copyright and may lead to prosecution or civil

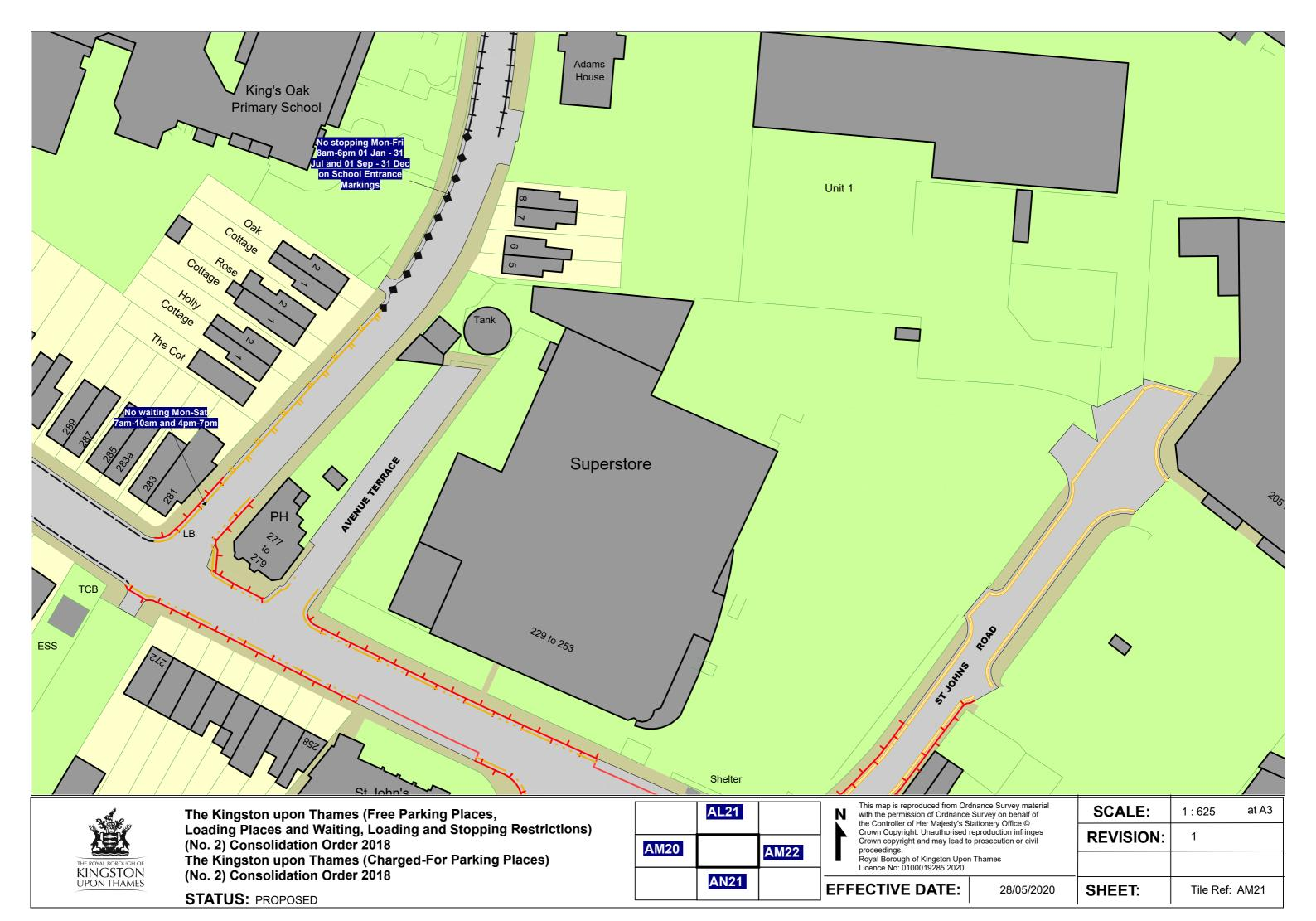
Royal Borough of Kingston Upon Thames Licence No: 0100019285 2020

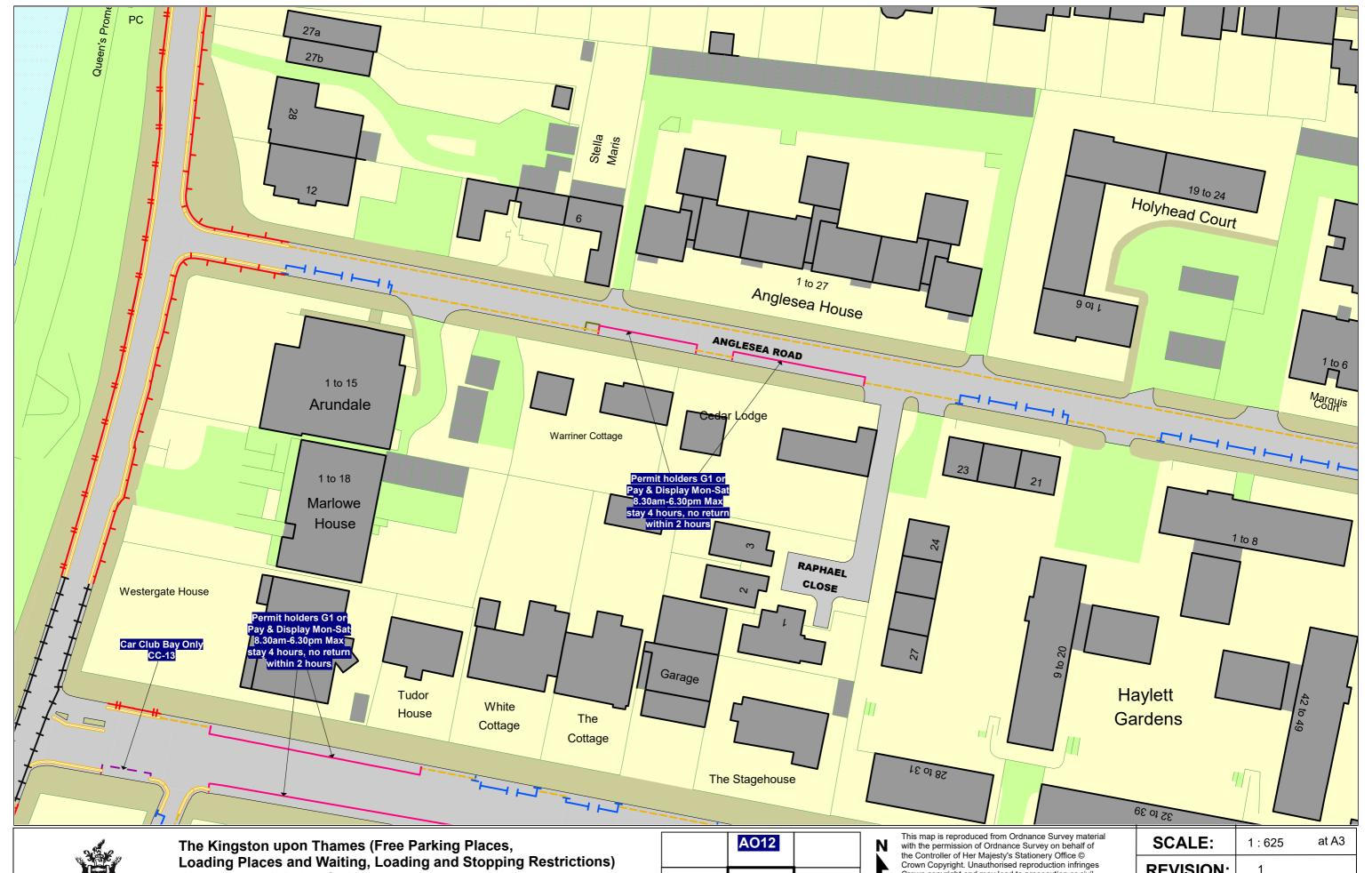
REVISION: SHEET:

EFFECTIVE DATE:

28/05/2020

Tile Ref: AL21







The Kingston upon Thames (Charged-For Parking Places) (No. 2) Consolidation Order 2018

STATUS: PROPOSED

	AO12	
AP11		AP13
	AQ12	

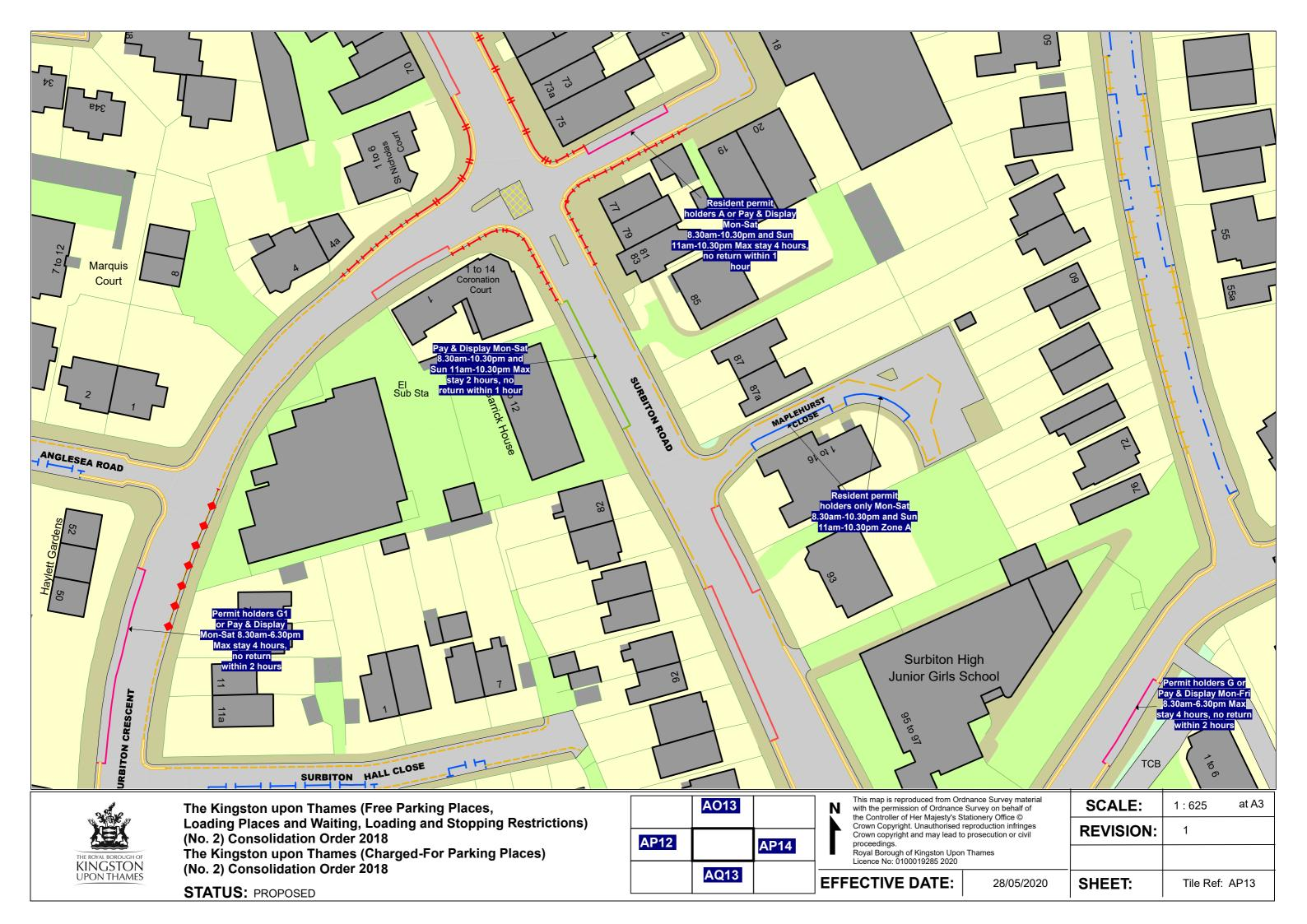
Crown copyright and may lead to prosecution or civil

REVISION:

Royal Borough of Kingston Upon Thames Licence No: 0100019285 2020

EFFECTIVE DATE:

28/05/2020 SHEET: Tile Ref: AP12







(No. 2) Consolidation Order 2018
The Kingston upon Thames (Charged-For Parking Places)
(No. 2) Consolidation Order 2018

STATUS: PROPOSED

	AO23	
AP22		AP24
	AQ23	

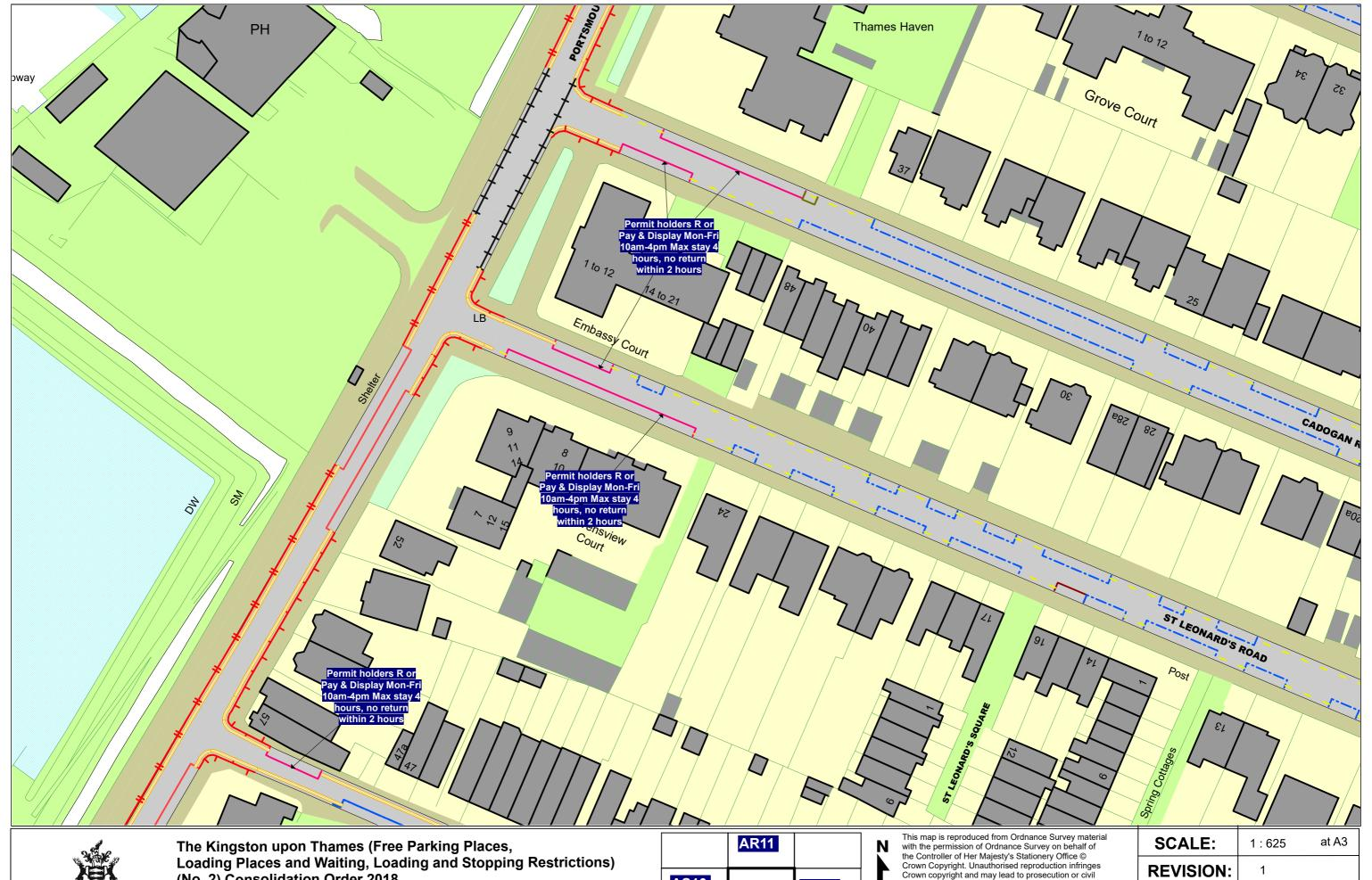
This map is reproduced from Ordnance Survey material with the permission of Ordnance Survey on behalf of the Controller of Her Majesty's Stationery Office © Crown Copyright. Unauthorised reproduction infringes Crown copyright and may lead to prosecution or civil

Royal Borough of Kingston Upon Thames Licence No: 0100019285 2020

EFFECTIVE DATE:

REVISION:

28/05/2020 SHEET: Tile Ref: AP23





The Kingston upon Thames (Charged-For Parking Places) (No. 2) Consolidation Order 2018

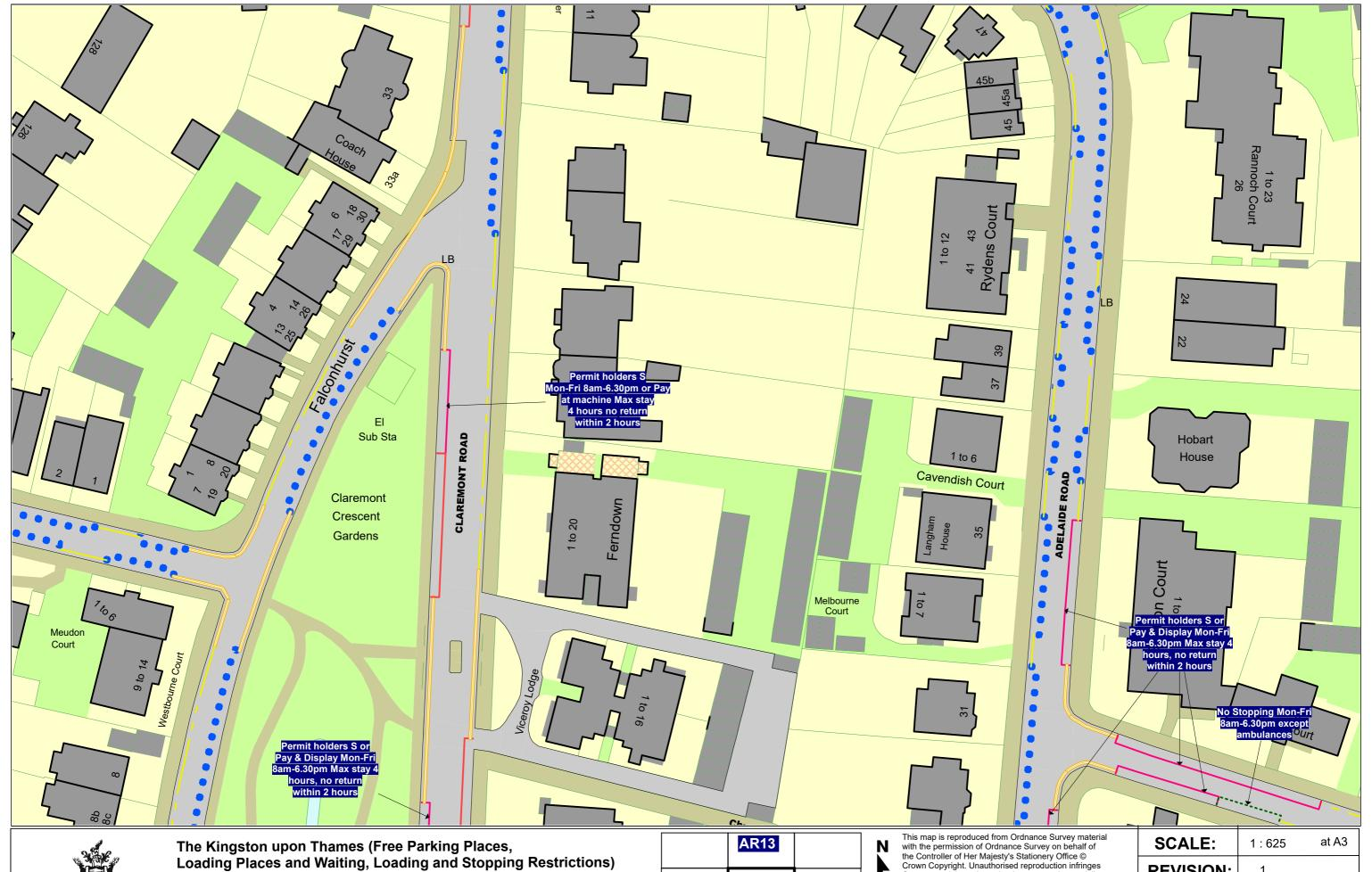
STATUS: PROPOSED

	AR11		
AS10		AS12	
	AT11		 -

Crown Copyright. Unauthorised reproduction infringes Crown copyright and may lead to prosecution or civil

Royal Borough of Kingston Upon Thames Licence No: 0100019285 2020

EFFECTIVE DATE: 28/05/2020 SHEET: Tile Ref: AS11





The Kingston upon Thames (Charged-For Parking Places) (No. 2) Consolidation Order 2018

STATUS: PROPOSED

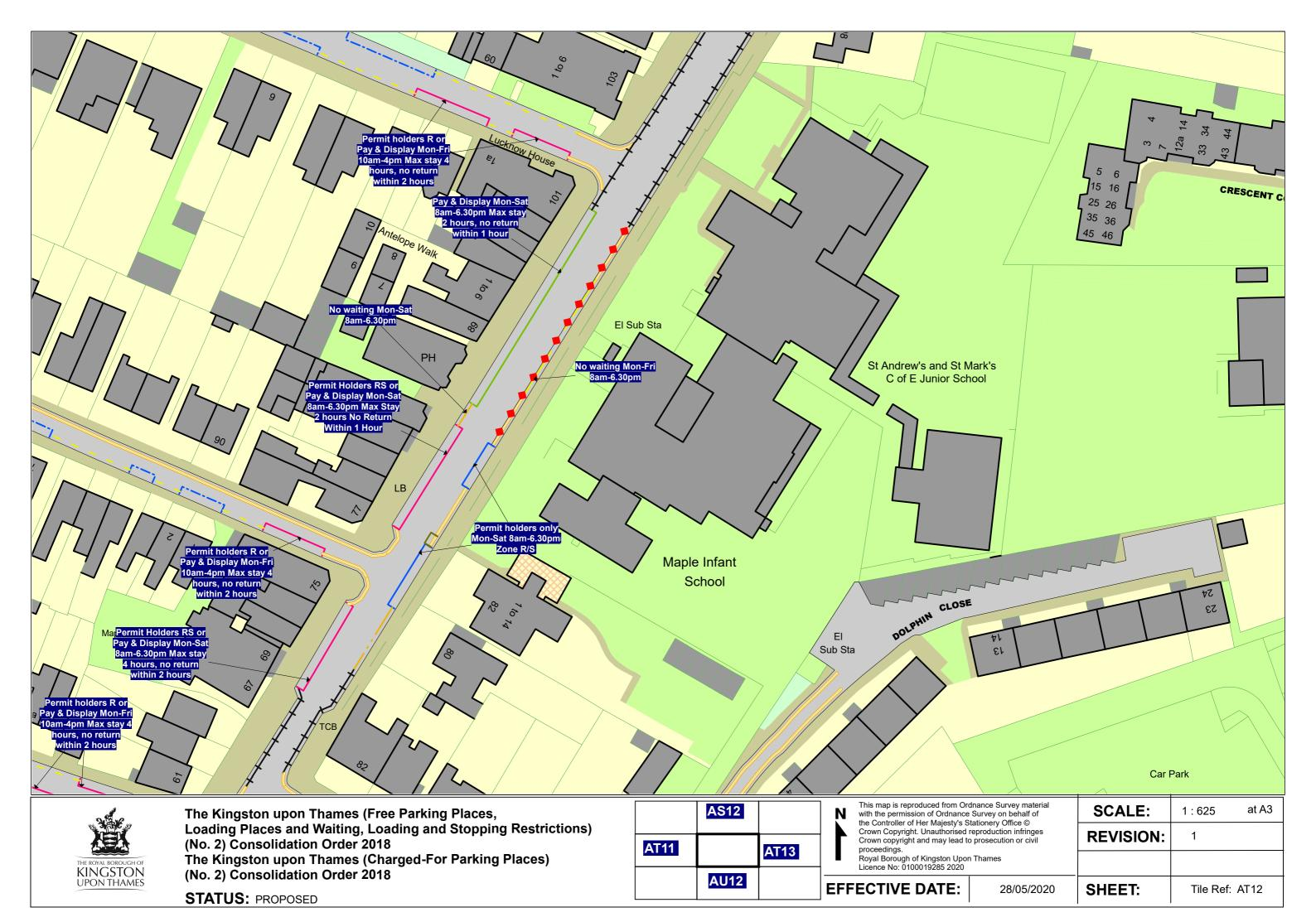
	AR13	
AS12		AS14
	AT13	

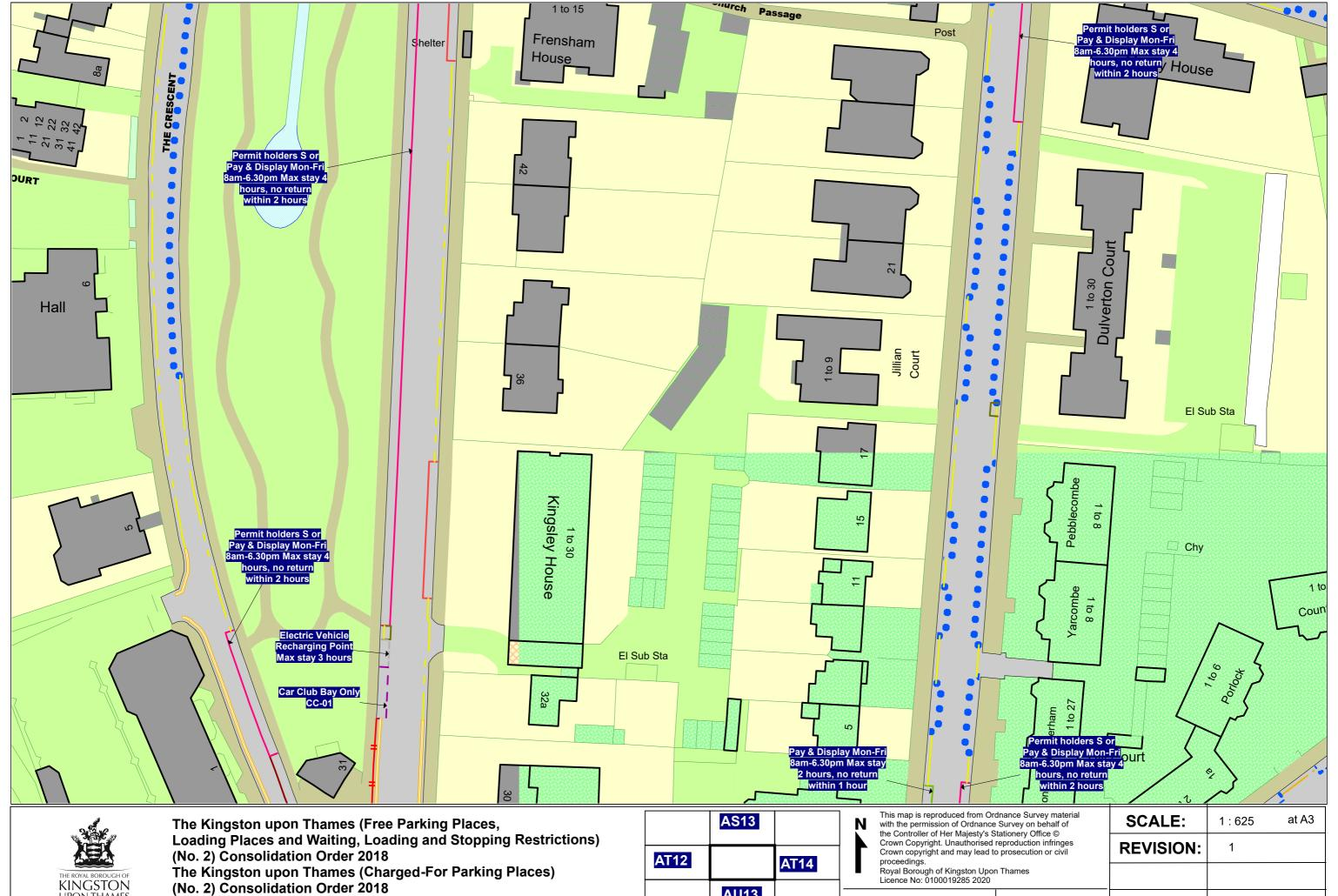
Crown Copyright. Unauthorised reproduction infringes Crown copyright and may lead to prosecution or civil Royal Borough of Kingston Upon Thames Licence No: 0100019285 2020

REVISION:

EFFECTIVE DATE:

28/05/2020 SHEET: Tile Ref: AS13





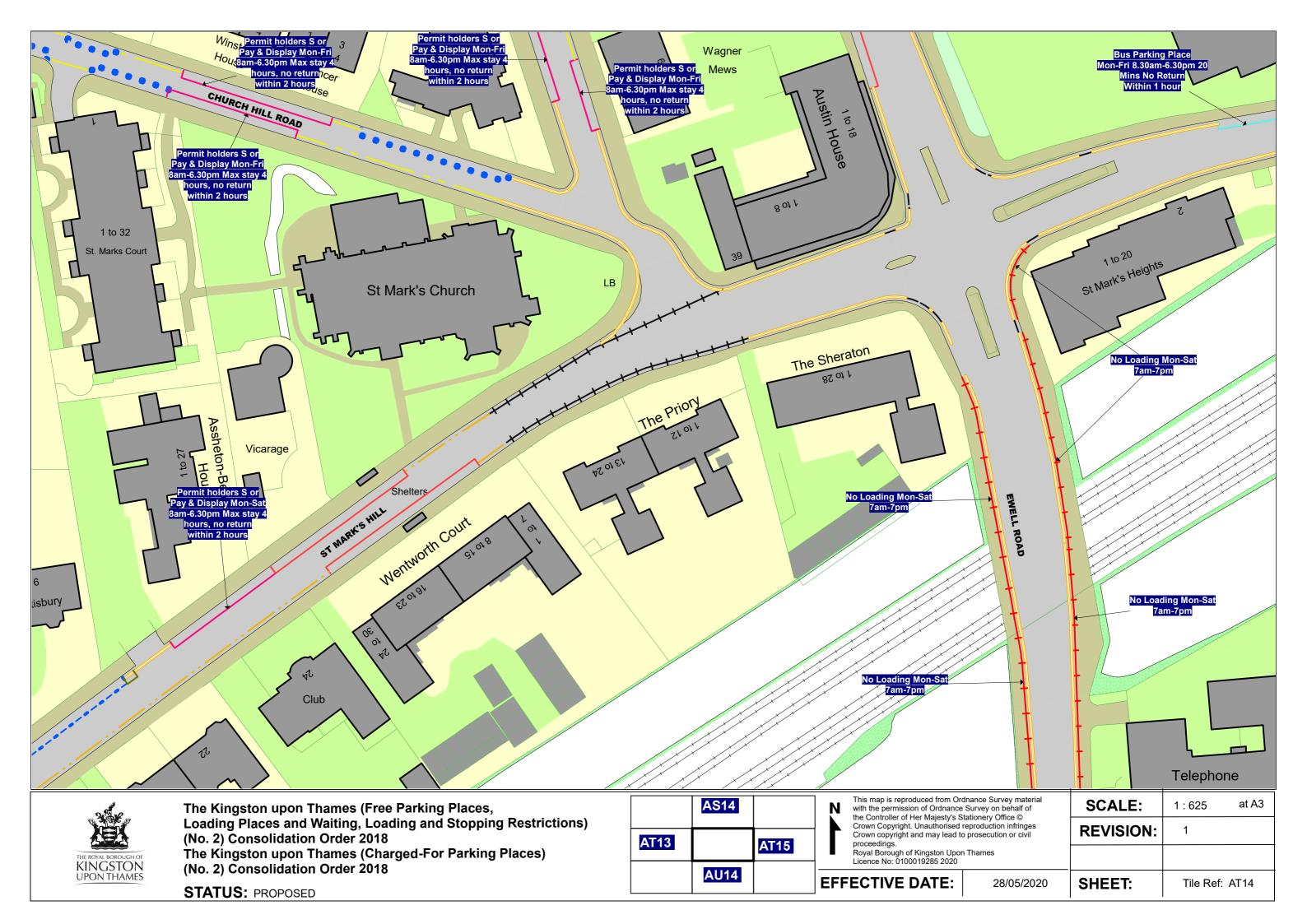
KINGSTON UPON THAMES

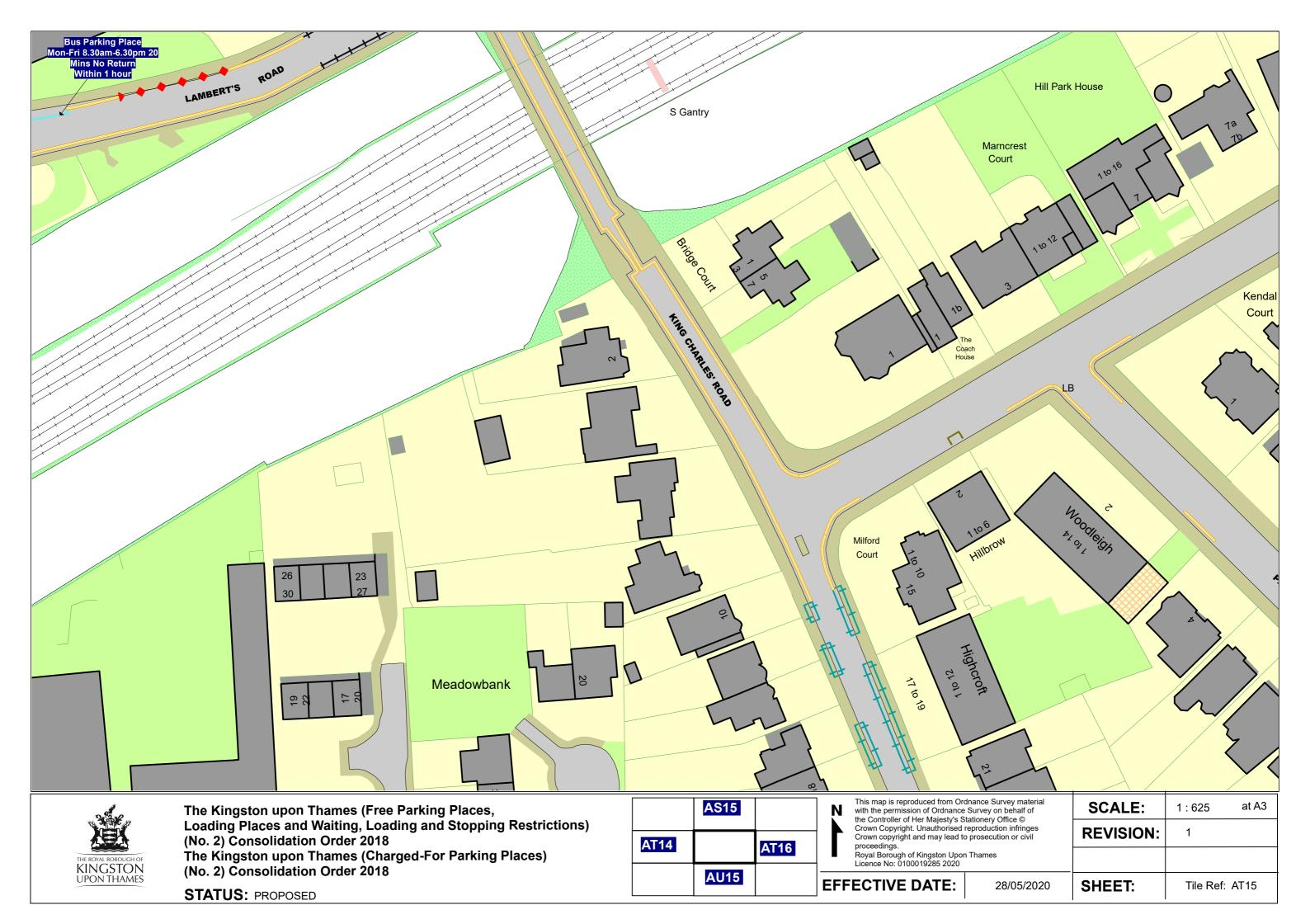
STATUS: PROPOSED

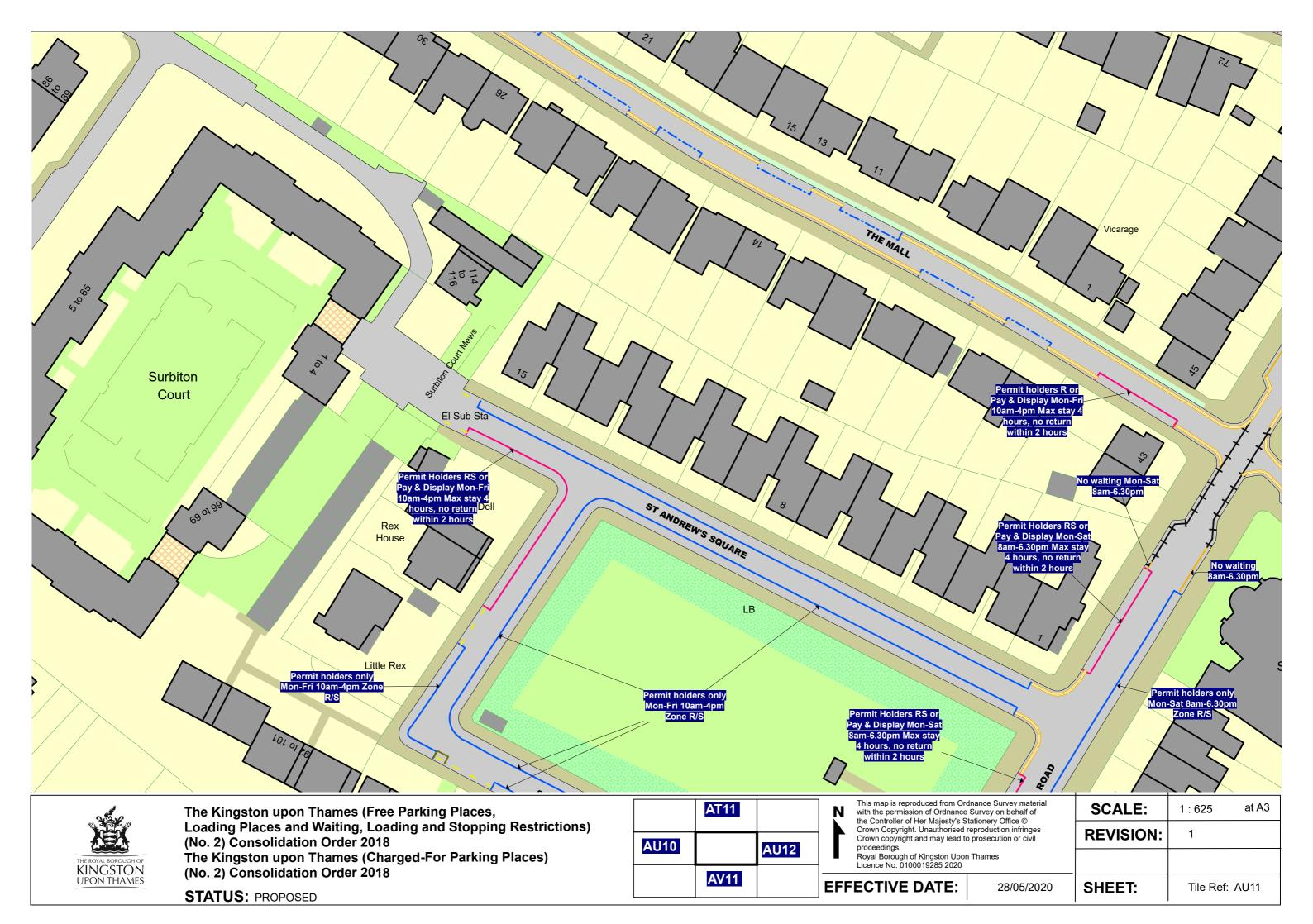
	AS13		
AT12		AT14	
	AU13		-

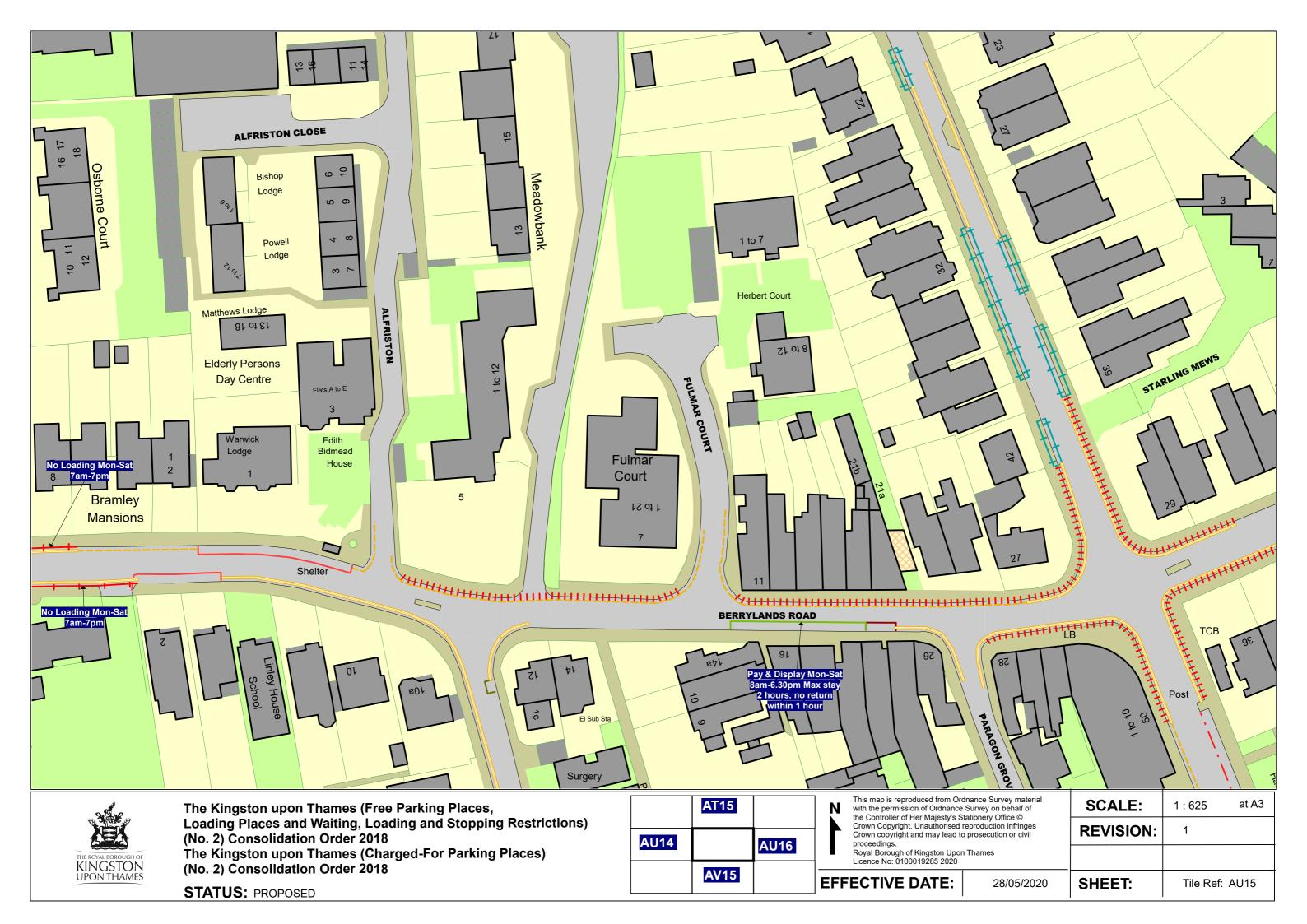
EFFECTIVE DATE:

SHEET: 28/05/2020 Tile Ref: AT13













(No. 2) Consolidation Order 2018 The Kingston upon Thames (Charged-For Parking Places) (No. 2) Consolidation Order 2018

STATUS: PROPOSED

	AU16	
AV15		AV17
	AW16	

This map is reproduced from Ordnance Survey material with the permission of Ordnance Survey on behalf of the Controller of Her Majesty's Stationery Office © Crown Copyright. Unauthorised reproduction infringes Crown copyright and may lead to prosecution or civil proceedings.

Royal Borough of Kingston Upon Thames Licence No: 0100019285 2020

EFFECTIVE DATE: 28/05/2020

REVISION: SHEET: Tile Ref: AV16





The Kingston upon Thames (Charged-For Parking Places) (No. 2) Consolidation Order 2018

STATUS: PROPOSED

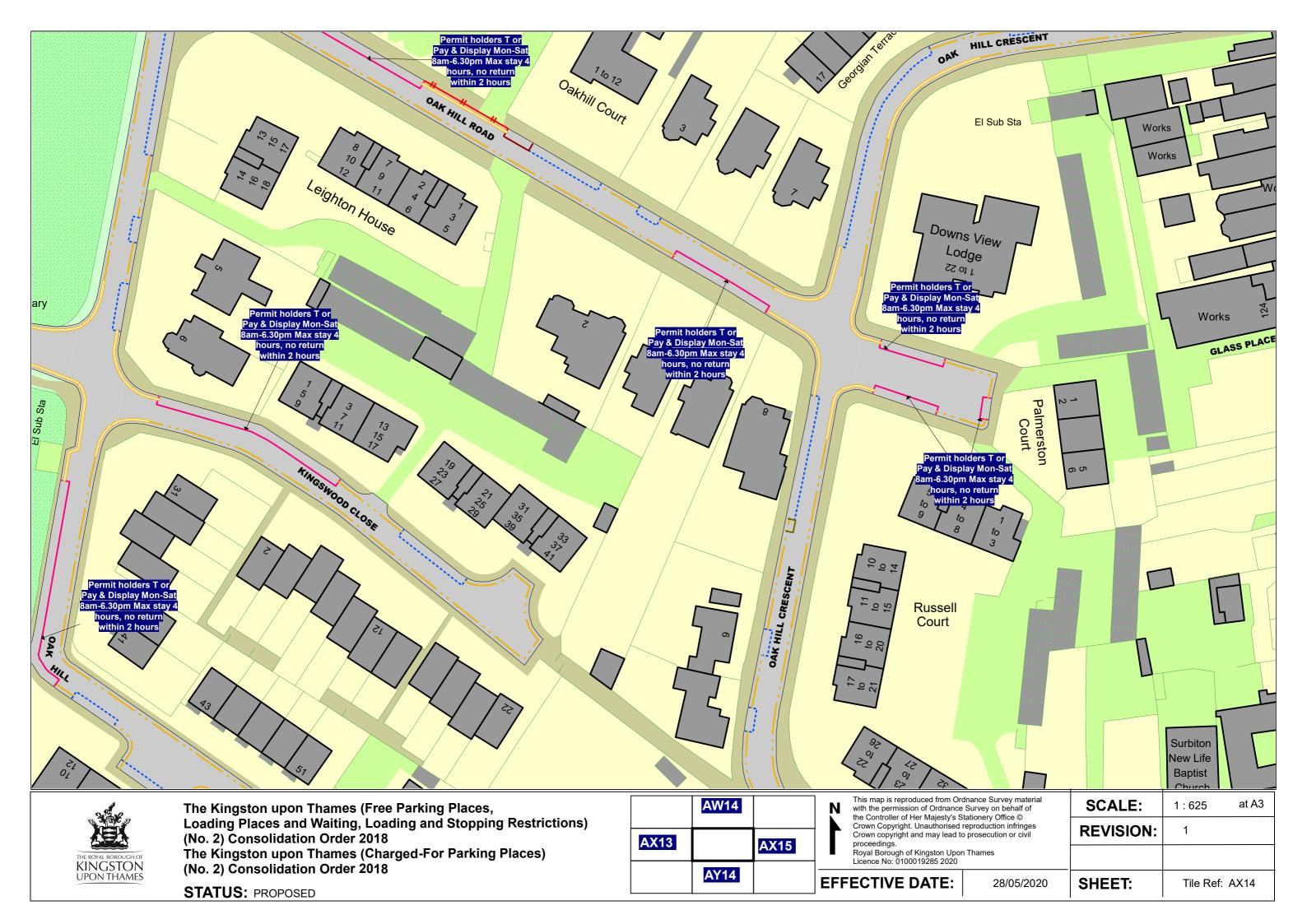
		AV16		
AW15	AW15		AW17	
		AX16		

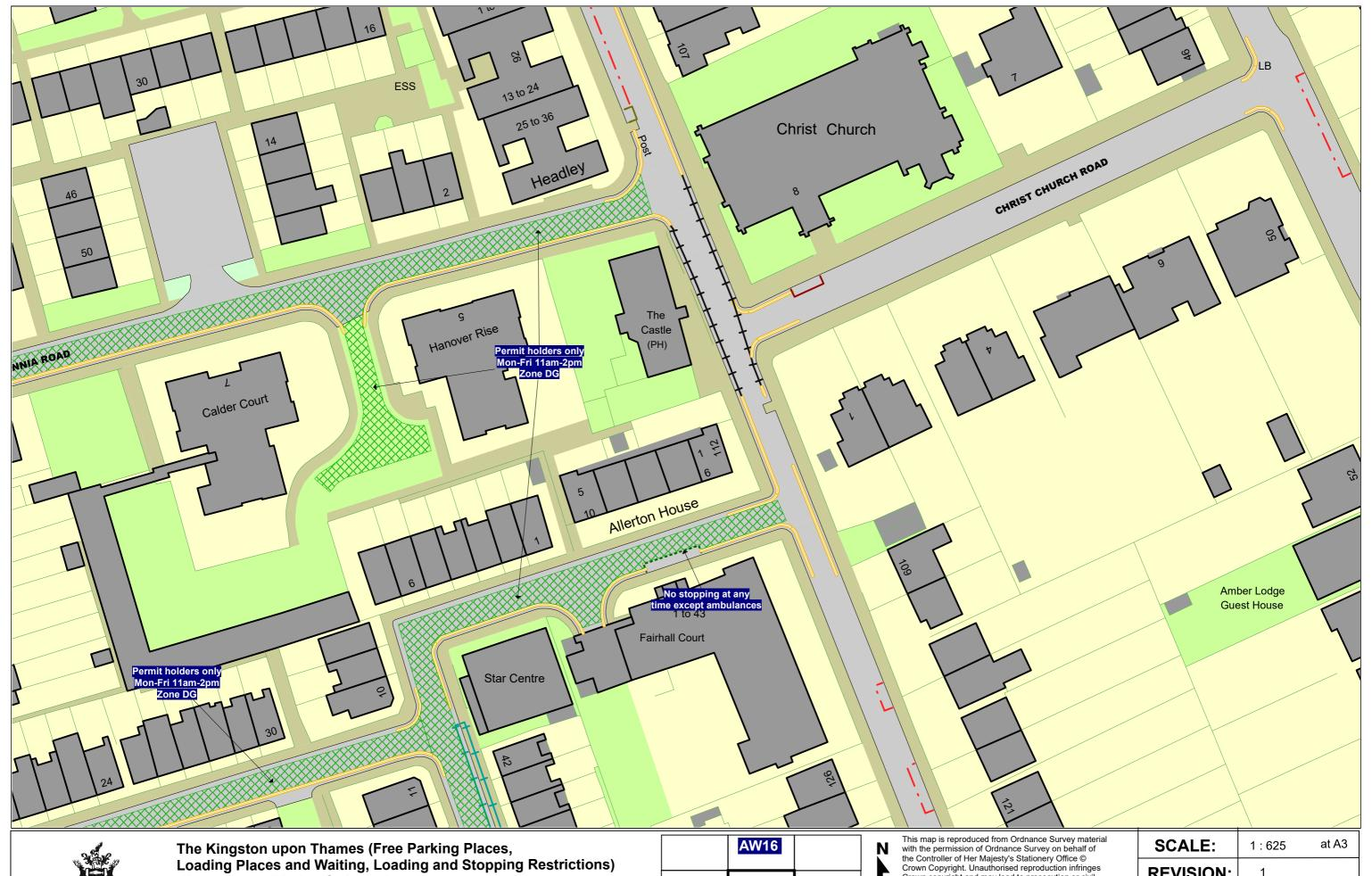
This map is reproduced from Ordnance Survey material with the permission of Ordnance Survey on behalf of the Controller of Her Majesty's Stationery Office © Crown Copyright. Unauthorised reproduction infringes Crown copyright and may lead to prosecution or civil proceedings.

REVISION:

Royal Borough of Kingston Upon Thames Licence No: 0100019285 2020

EFFECTIVE DATE: 28/05/2020 SHEET: Tile Ref: AW16







The Kingston upon Thames (Charged-For Parking Places) (No. 2) Consolidation Order 2018

STATUS: PROPOSED

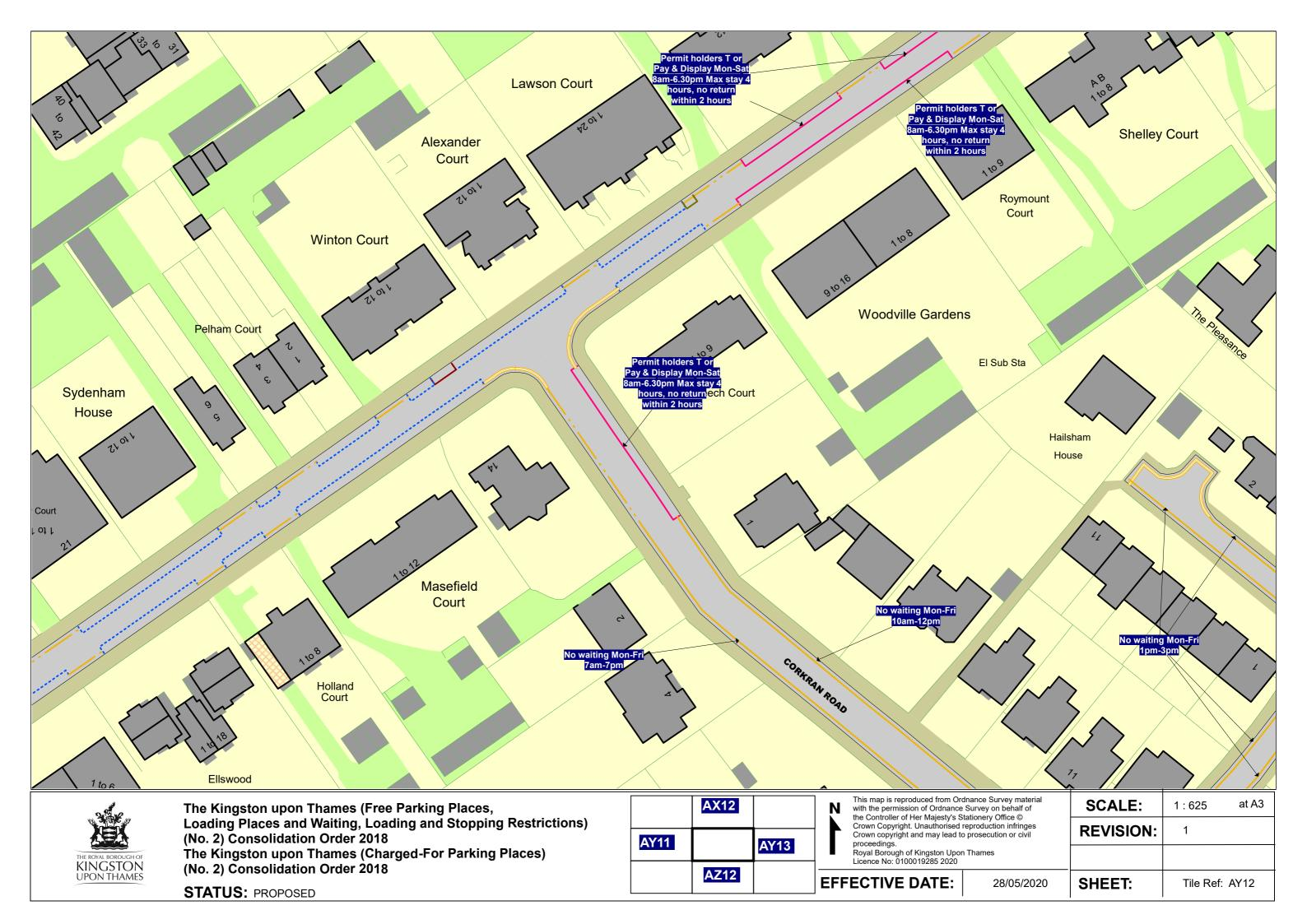
	AW16		
AX15		AX17	
	AY16		-

Crown Copyright. Unauthorised reproduction infringes Crown copyright and may lead to prosecution or civil

Royal Borough of Kingston Upon Thames Licence No: 0100019285 2020

EFFECTIVE DATE: 28/05/2020

REVISION: SHEET: Tile Ref: AX16







The Kingston upon Thames (Free Parking Places, Loading Places and Waiting, Loading and Stopping Restrictions) (No. 2) Consolidation Order 2018 The Kingston upon Thames (Charged-For Parking Places) (No. 2) Consolidation Order 2018

STATUS:	PROPOSED
---------	-----------------

	BD15	
BE14		BE16
	BF15	

	with the permission of Ordnance	This map is reproduced from Ordnance Survey material with the permission of Ordnance Survey on behalf of the Controller of Her Majesty's Stationery Office ©		1 : 625	at A3
	Crown Copyright. Unauthorised reproduction infringes Crown copyright and may lead to prosecution or civil proceedings.		REVISION:	1	
	Royal Borough of Kingston Upor Licence No: 0100019285 2020				
EFFECTIVE DATE:		28/05/2020	SHEET:	Tile Ref:	BE15