APPENDIX A

Site Proforma and Guidelines





Completed By:	Photo Id:	
Q1. Site UID:	Agriculture: Railway Track Bed: n Space: Golf Course: Vacant	
Q10. Amenity and Education Value: See in to site Surrounding area: Educational role: Provision of educational / (Score interpretation information out of 10)	Q11. Does the open space fulfil a structural role? (Tick "YES" if you have ticked "YES" for any of the following criteria) CRITERI Is it clearly distinguishable from built up area providing separation between different communities Does it contribute to the special identity of the borough?	
Q12. Cultural Role:(Tick all which apply)Carnival	Does it create a positive and significant open space experience when passed or crossed while travelling on the adjacent main road networks and railway? Does it contribute to the 'sense of place' of the local area? Does it help to define neighbourhoods within the urban area? Does it accommodate recognised and recognisable features of local importance (e.g. buildings / structures, landscape, events / activities?)	
Indoor Vennue Q13. Access Arrangements: Points of Entry / Access: Disabled: Pedestrian: Cycle Private Car: Push Chairs:	Q14. Signage: No. Quality No. (Very Good, Good, Average, Poor, Very Information Boards:	Po



Cricket (junior) Rugby (full size) Rugby (junior) Hockey Special Football



Q15. General Facilities	s:					Recycling:
	(Tick if provided)	Disabled (Y,N,D/K)		(Tick if provided)	Disabled) (Y,N,D/K)	(Tick if provided)
Water Feature:			Sculptures / Monuments	s:		Glass:
Bandstands:			Cycle Paths:			Plastic:
Play Equipment 0-7:			Trim Trails:			Paper:
Play Equipment 7-13:			Rights of Way:			Clothes:
Operational Toilets:			Bridle Paths:			Cans:
Refreshments:			Shelter:			
Seats:			Dog Litter Bins Area:			
Littler Bins:			Boardwalk:			
Car Parking:			Tarmac Path:			
Nature Trails:			Mown Path:			
Animal / Bird Enclosure	»: 🔲		Gravel Path:			
Historical Features:			Other:			
Q16. Sporting Facilitie	es:					
(Tick if provided)						
Cricket Pitch:			Tennis:		Softball S	urface:
Athletics Track:			Horse Riding		Adventure	e Playground:
Changing Rooms:			Bowls:		Other Pite	ches:
Cycling:			BMX Track:		Basketbal	l Practice Area:
Motor Cross:			Driving Range:		Kick Abou	ıt Area:
Golf Course:			Floodlit Surfaces:			
All Weather Surfaces:			Skateboard Ramp:			
Q17. Pitch Provisio	n:	No. of Ditaba	e and Curface			
Pitch type / size		NO. OF PITCHE	s and Surface All Hard N	lo. Floodlit	No. Enclosed	
	Gra	ss Redgra	Weather Surface	Ptiches	pitches	
Football (full size)						
Football (junior)						
Football (5-a-side)						
Cricket (full size)						





Q18. Other Outdoor Spo	orts Prov	vision:	(Numbe	r of Faciliti	es)						
Pitch type / size	Grass	Pitch S Redgra	Surface All Weather	Hard Surface	No. Pitches - floodlit	No. Enclosed pitches	Pitch Co Good	ondition / [Fair	Drainage Poor	Changing facilities	Social Facilites
All weather pitch (full) Multi use games area Tennis Courts Netball Full size basketball court Bowls Rounders Softball Athletics / running											
Cycle Circuit Comments											
Q19. Childrens Play P Type of play equipme Balancing Rocking Climbing or agility Sliding Social Play Rotating	ent (Tick a Sv Ju Cr Vie		items of ch pply)	Othe Rebo Skate Shell Puttin Pado	er provisio bund wall eboarding f rered seatir ng Green / lling pool	n (Tick all 1	nelter		Informal Seating	I games are	a 🗌
Quality The play area is fenced The play area includes i The play area fulfils the The play area fulfils the The play area fulfils the The play area fulfils the The play area fulfils the	impact ab NPFA cri NPFA cri citeria of citeria of	sorbing sa iteria for a iteria for a a Playcen an Advent	afety surfacin Local Equip Neighbourh tre ure Playgro	ng beneat oped Area nood Equip und	for Play (L	EAP)			Ge Go Fa Po	ir 🗌]

	Major	Minor	N / A	Dedicated Provision	Informa
Active Recreation					
Pitch Sports					
Court based sports					
Golf Course / Putting					
Watersports					
Noisy sports					
Other Activity					
Informal Recreation					
Walking / dog walking					
Childrens play					
Teenagers 'hanging out'					
Sitting out / relaxation					
Cycling					
Other activity / pastimes					



Strengths / Problems Reccommendations

KINGSTON OPEN SPACE ASSESSMENT



Q21. Quality Assessment (all scored out of 10):	
A welcoming place for all	Comments
Welcoming	
Good and safe access	
Signage	Recommendations for improvement
Equal acess for all	
Healthy safe and secure	Comments
Safe equipment and facilities	
Personal security	
Dog Fouling	Recommendations for improvement
Appropriate provision of facilities	
Qualty of facilities	
Clean and well maintained	Comments
Litter and waste management	
Grounds maintenance and horticulture	
Building and infrastructure maintenance	Recommendations for improvement
Equipment maintenance	

Q22. Which of the following best describe the physical character of the open space:

	%		%
Natural heathland / downland / common		Formal recreational grassland	
De woodland		Agricultural land	
Wetland / Marsh		Hard playing surface	
Scrubland		Water (still / moving)	
Unimproved meadows / grassland		Derelict / wasteland	
Formal planted park, with trees and shrubs		Other habitats	
Informal recreational grassland			

Q23. Vegetation coverage and condition:		
Mature tree coverage %	Coverage by shrubs and bushes %	Formal planted gardens %
Type Condition	Type Condition	Condition
Deciduous Good	Deciduous Good	Good
Coniferous Fair	Coniferous 🗌 Fair	Fair
Ornamental Poor	Ornamental Poor	Poor 🗌
Mixed	Mixed	
Arboriculture and woodland management	(Score out of 10)	
Recommendations		
Q24. Conservation and heritage:		
Conservation of natural features	(Score out of 10)	
Conservation of landscape features	(Score out of 10)	
Conservation of buildings and structures	(Score out of 10)	





Q25. Threats and Disturbances:	
(Tick if	Description
applicable) Invading Plants:	Description
Pollution	
Erosion:	
Aircraft Noise:	
Saftey / Security:	
Q26. Allotment Provision and Condition	Site Management Council Self Private Other
No. of plots Level of abandoned %	
Total Occupied / unmanaged plots	Condition Good Fair Poor
Water Supply Comments	
Other Communal Facilities Comments	
Q27. Other Topics:	
Vandalism / Graffiti:	Drainage:
Smells:	Source:
Q28. Scope for change / improvement:	Potential to improve accessibility within the park
Potential for improved site utilisation (through site	Potential to improve accessibility within the park
redesign / improvement	Physical potential to intensify use of existing pitches
Potential opportunities for introducing other open space uses	Physical potential to accommodate changing rooms / social facilities
Potential for usage which could contribute to social /	Physical potential for additional pitches
regeneration objectives	No real scope for improvement
Potential to improve landscaping	Potential to improve safety aspects within the park Other
Comments - Reasons / justifications for selections	
Q29. Management and Marketing:	
Site Management (tick all that apply)	
Rangers Security Site management staff Friends	or other community group Other
Comments	
Q30. Please Note Any Additional Information:	
Comments	

Kingston Open Space Study Site Survey Guidelines

Q2-4	Site reference No.
	To be identified completed prior to survey. Linked to development of GIS.
	Site name to be verified on site and updated if necessary
Q5	Responsibility –
	QUERY WITH RBK
Q6	Area –
	To be measured by GIS (desk based assessment)
Q7	Ownership –
	RBK Owned and Managed
	RBK Owned & Leased
	Non RBK Ownership
Q8	Neighbourhood –
	Kingston Town
	Maidens & Coombe
	Surbiton
	South of the Borough
Q9	Typology –
	Select main purpose.
	Informal Parkland - Contains some natural landscape features and provides for passive recreation.
	Allotment - Open spaces where the primary use is gardening.
	Woodland - Coniferous, deciduous, mixed and scrub.
	Cemetery –
	Public Park/Recreation Ground - Formal park landscape providing for both active and passive recreation. May contain playing fields, or other recreation facilities.
	Playing Field - Sites which are not located within a public park and which the primary role is for formal recreation. Sites include tennis courts, bowling greens, sports pitches, golf courses, athletics tracks, school playing fields, other institutional playing fields and outdoor sports areas
	Amenity Green Space - Includes informal recreational spaces and housing green spaces. This category would include green spaces in and around housing areas, large landscaped areas, and domestic gardens.
	Natural/Semi Natural - Grassland (e.g. downland, meadow), heath or moor, wetlands (e.g. marsh, fen), wastelands (including disturbed ground), bare rock habitats (e.g. cliffs, quarries, pits).
	Horticulture - Land used for cultivation of vegetables, flowers or plants
	Agriculture - Land used for the purposes of agriculture
	Golf Course -
	Water body - Open and running water.

	Railway Track bed –
	Vacant – Land that is no longer in use for its previous purpose. The land may includ some built development but is predominantly open space. In some cases important wildlift habitats may have developed on the site.
	Green Space within grounds of Institution – Open space located within the grounds of hospitals, universities and other institutions which are accessible to the general public of some sections of the public
	Other – Those spaces that do not come under one of the above typologies are 'other' a description of the typology should be provided in each case.
210	Amenity and Educational Value –
	This question assesses the level which the space makes a pleasant contribution to the locality which people can identify with (e.g. views), and the extent to which the site plays role for educational purposes.
	The following factors should be considered:
	- Whether the space is visible from adjacent buildings, transport corridors, footpaths or the wider area.
	- Visual attractiveness. Whilst this is subjective, the attractiveness of the space will be determined by positive features such as the condition, quantity, size and appropriateness of planting features; landforms, street scene; views etc., or negative features such a pylons, industrial features railway tracks etc.
	- Whether the space makes a contribution to the setting of the townscape surrounding e.g. a green corridor providing a space for buildings to look onto it.
	- Provides visual relief of built up areas, such as spacing between buildings including whether the space provides a 'window' for views from adjacent buildings, road or built u areas.
	- Whether the open space helps to shield the surrounding area from unsightly land use such as heavy industry, through the use of buffer, bunding or screening.
	On the Pro- forma record the following summary of the amenity function
	See into site –There are three options to choose from; 'complete' the site is complete visible from surrounding area; 'partial' the site is partially visible from the surrounding area; 'no' the site is not visible from the surrounding area.
	Surrounding area – seeks to determine the landscape of the surrounding area. There are three options; 'All hard surface' the surrounding area is of 'built' form including pavement roads, buildings; 'Some green spaces' the surrounding area contains landscape contair landscape features such as trees and grass verges; 'large wayside gardens' or big from lawns.
	Educational role – Local Authority information will determine existing use of parks by schools for sport/organised games. Sites should have a range of ecological/environmenta features. For the sites to have an existing educational role there should be some form of interpretation provision (e.g. boards, leaflets part of a trail, programme of events/activities This should be determined from site survey. Education role should be assessed in terms of the potential benefit to the wider community (not just schools).
	On the pro-forma one of three levels of use should be selected;
	'Highly used' when the site is either used regularly for sports/organised games and/or had a good level of interpretation provision;
	'Some use' the site is either occasionally used for sport/organised games or has som interpretation provision;
	'No use' the site is not known to be used for sports/organised games and does not ar have any interpretation provision.

	Provision of educational/interpretation information - Rating
	Using a scale of 1-10 consider whether the provision of education/interpretation provision relating to the park is fit for purpose (considering the type of open space).
	0,1, Very Poor / 2,3,4 Poor / 5,6 Fair / 7 Good / 8 Very good / 9 Excellent / 10 Exceptional
Q11	Does the open space fulfil a structural role?
	This question relates to the spaces structural role in the physical environment in which it is located. Physical structure within a large built up area provides a sense of orientation.
	Criteria 1 - sites clearly distinguishable from the built up area providing separation <u>between</u> different settlements or communities. This is likely to apply to large open spaces on the edge of settlements.
	Criteria 2 - contribution to the setting of townscapes which are important in a Borough or Regional context because of location or characteristics.
	Criteria 3 - whether it provides any impression from a major transport corridor.
	Criteria 4 - whether the local population is able to positively identify with the space (e.g. importance for leisure activities, regular visits, important element of their local or wider area).
	Criteria 5 - whether it contributes (by itself or with another space) to a separation/definition of the local neighbourhoods within the Borough, e.g. sites on ward boundaries or transport corridors.
	Criteria 6 - whether the local population is likely to attach a level of importance to the space due to the presence of recognisable features (e.g. historic buildings, sports clubs, significant landscapes or events).
Q12	Cultural Role –
	Criteria relating to existing events at the open space should be ticked. Will be added to from consultation with Kingston to determine sites where the events programme may not be visible.
Q13	Access arrangements –
	Points of Entry/Access
	Pick one of three options; Open access (for whole/part of site); Limited number of entry points; Restricted time/type (membership) entry points.
	Tick each of the criteria that are met;
	Criteria 1 – Site includes access for people with disabilities.
	Criteria 2 – Site includes pedestrian access such as pathways.
	Criteria 3 – Site includes cycle paths, cycle sheds.
	Criteria 4 – The site is served by public transport routes either bus route/stop near to park, or train station nearby.
	Criteria 5 – Car parking is provided.
	Criteria 6 – Paths within the site are suitable for push chairs
Q14	Signage -
	Note the number of each type of sign within the open space, and note the overall quality of each type of sign as; very good, good, poor, average, poor, very poor.
Q15	General Facilities -
	Tick for each of the facilities listed that are present at the open space. For each facility state whether there is disabled access, where it is not known whether disabled access is provided note as Don't Know.

	Sporting Facilities -
	Tick for each of the sports facilities that are provided within the open space.
	Identify whether the facility has provision for disabled access.
Q17	Pitch Provision -
	Write the number of pitches which fall into each category.
	Pitch type/size (size of pitch excluding safety margins)
	Football full size 90-120m (length) x 46-90m (width) (1.4 ha)
	Football Junior Approx 70 x 50m (0.5 ha)
	Football 5-a-side Approx 27-55m (length) x 18-37m (width) (0.2-0.3 ha)
	Cricket full size 46m x 46m (1.6-2.0 ha)
	Cricket junior 37m x 37m
	Rugby full sizeApprox 100m x 55m (min) (1-1.2 ha)
	Rugby junior(smaller than above)
	Hockey 91 x 55m (grass) (0.6 ha)
	Special football (Gaelic, American or Aussie Rules football or camogie – comment which in notes or take picture)
	Pitch surface
	Redgra - red-brown shale surface - this is largely being phased out because of injuries.
	All weather - artificial astroturf type surfaces which are normally green and have a texture surface normally fine plastic strands.
	Hard surface – concrete, or other type of surface not identified above.
Q18	Other outdoor sports provision -
	Pitch/court provision
	Write the number of pitches which fall in to the each category.
	Do not double count pitches which are noted in Q17.
	· · · · · · · · · · · · · · · · · · ·
	Full sized artificial pitches should be noted in Q18 only.
	 Full sized artificial pitches should be noted in Q18 only. Basketball count full sized courts in this section (29x17m). MUGAs (multi use games areas) are totally enclosed games areas which provide facilities for a range of sports normally 5-a-side football, basket ball practice etc. These facilities are a recent 'invention' and will not be more than about 5 years old. For other court type uses (normally concrete surfaces) the facility should be classified according to the court markings and any other tell tale signs (portable goal posts etc. which indicate the range of activities which are supported (tennis, netball, 5-a-side).
	 Full sized artificial pitches should be noted in Q18 only. Basketball count full sized courts in this section (29x17m). MUGAs (multi use games areas) are totally enclosed games areas which provide facilities for a range of sports normally 5-a-side football, basket ball practice etc. These facilities are a recent 'invention' and will not be more than about 5 years old. For other court type uses (normally concrete surfaces) the facility should be classified according to the court markings and any other tell tale signs (portable goal posts etc. which indicate the range of activities which are supported (tennis, netball, 5-a-side). Courts which are used for a number of sports (e.g. tennis& netball) should be noted it
	 Full sized artificial pitches should be noted in Q18 only. Basketball count full sized courts in this section (29x17m). MUGAs (multi use games areas) are totally enclosed games areas which provide facilities for a range of sports normally 5-a-side football, basket ball practice etc. These facilities are a recent 'invention' and will not be more than about 5 years old. For other court type uses (normally concrete surfaces) the facility should be classified according to the court markings and any other tell tale signs (portable goal posts etc. which indicate the range of activities which are supported (tennis, netball, 5-a-side). Courts which are used for a number of sports (e.g. tennis& netball) should be noted i both rows but placed in brackets. Tick if there are dedicated changing or social facilities rather than noting the No.
	 Full sized artificial pitches should be noted in Q18 only. Basketball count full sized courts in this section (29x17m). MUGAs (multi use games areas) are totally enclosed games areas which provide facilities for a range of sports normally 5-a-side football, basket ball practice etc. These facilities are a recent 'invention' and will not be more than about 5 years old. For other court type uses (normally concrete surfaces) the facility should be classified according to the court markings and any other tell tale signs (portable goal posts etc. which indicate the range of activities which are supported (tennis, netball, 5-a-side). Courts which are used for a number of sports (e.g. tennis& netball) should be noted i both rows but placed in brackets. <u>Tick if there are dedicated changing or social facilities</u> rather than noting the No. facilities.
	 Full sized artificial pitches should be noted in Q18 only. Basketball count full sized courts in this section (29x17m). MUGAs (multi use games areas) are totally enclosed games areas which provide facilities for a range of sports normally 5-a-side football, basket ball practice etc. These facilities are a recent 'invention' and will not be more than about 5 years old. For other court type uses (normally concrete surfaces) the facility should be classified according to the court markings and any other tell tale signs (portable goal posts etc. which indicate the range of activities which are supported (tennis, netball, 5-a-side). Courts which are used for a number of sports (e.g. tennis& netball) should be noted i both rows but placed in brackets. <u>Tick</u> if there are dedicated <u>changing or social facilities</u> rather than noting the No. facilities.
	 Full sized artificial pitches should be noted in Q18 only. Basketball count full sized courts in this section (29x17m). MUGAs (multi use games areas) are totally enclosed games areas which provide facilities for a range of sports normally 5-a-side football, basket ball practice etc. These facilities are a recent 'invention' and will not be more than about 5 years old. For other court type uses (normally concrete surfaces) the facility should be classified according to the court markings and any other tell tale signs (portable goal posts etc. which indicate the range of activities which are supported (tennis, netball, 5-a-side). Courts which are used for a number of sports (e.g. tennis& netball) should be noted i both rows but placed in brackets. <u>Tick</u> if there are dedicated <u>changing or social facilities</u> rather than noting the No. facilities. Pitch/court/facility condition Good
	 Full sized artificial pitches should be noted in Q18 only. Basketball count full sized courts in this section (29x17m). MUGAs (multi use games areas) are totally enclosed games areas which provide facilities for a range of sports normally 5-a-side football, basket ball practice etc. These facilities are a recent 'invention' and will not be more than about 5 years old. For other court type uses (normally concrete surfaces) the facility should be classified according to the court markings and any other tell tale signs (portable goal posts etc. which indicate the range of activities which are supported (tennis, netball, 5-a-side). Courts which are used for a number of sports (e.g. tennis& netball) should be noted i both rows but placed in brackets. <u>Tick</u> if there are dedicated <u>changing or social facilities</u> rather than noting the No. facilities. Pitch/court/facility condition Good Grass cover 85-94%
	 Full sized artificial pitches should be noted in Q18 only. Basketball count full sized courts in this section (29x17m). MUGAs (multi use games areas) are totally enclosed games areas which provide facilities for a range of sports normally 5-a-side football, basket ball practice etc. These facilities are a recent 'invention' and will not be more than about 5 years old. For other court type uses (normally concrete surfaces) the facility should be classified according to the court markings and any other tell tale signs (portable goal posts etc. which indicate the range of activities which are supported (tennis, netball, 5-a-side). Courts which are used for a number of sports (e.g. tennis& netball) should be noted i both rows but placed in brackets. <u>Tick if there are dedicated changing or social facilities</u> rather than noting the No. facilities. Pitch/court/facility condition Good Grass cover 85-94% Length of grass and evenness of pitch – Excellent

	Fair
	Grass cover 60-84%
	Length of grass and evenness of pitch – Good
	Pitch/court is of adequate size
	Slope of pitch/court - Slight
	Some evidence of dog fouling, glass, stones, litter, unofficial use or damage to surface.
	Poor
	Grass cover <60%
	Length of grass and evenness of pitch – Poor
	Pitch/court is of inadequate size
	Slope of pitch/court – severe
	Dog fouling, glass, stones, litter, unofficial use or damage to surface pose major problem
ຊ19	Children's Play Provision -
	Note the total number of pieces of children play equipment.
	Type of play equipment
	Tick all boxes that apply to the type of each play item:
	Balancing, e.g. beams, stepping logs, clatter bridges, or graphic line elements such as hopscotch.
	Rocking, e.g. see-saw or spring animals.
	Climbing or agility, e.g. frames, nets, overhead bars, or angled climbers.
	Sliding, e.g. traditional slides, straight or angled 'fire-fighter's' poles.
	Social play, e.g. sheltered areas or child seating.
	Additional items might focus upon rotating, swinging, jumping, crawling, viewing (e.g. ground graphics), or counting.
	Quality
	Tick the boxes for LEAPs and NEAPs if the children's play area meets most of the following criteria:
	Criteria for a LEAP:
	It caters for children of 4-8 years in age
	It has an activity zone a minimum of 400m ² in area
	• It contains at least 5 types of play equipment (i.e. balancing, rocking etc.)
	• There is adequate space around the equipment for children to play games of 'tag' and 'chase'
	It has a barrier to limit the speed of a child entering or leaving the facility
	• There is at least 10 metres between the edge of the play area and the boundary of the nearest property
	• The buffer zone includes planting to enable children to experience natural scent, colour and texture.
	Some individual seats are provided for parents or carers
	It has a notice to indicate that the area is for use by children only
	It has a litter bin
	Criteria for a NEAP:
	It caters predominantly for older children

	• There is adequate space around the equipment for children to play games of 'tag' and 'chase'				
	It has a barrier to limit the speed of a child entering or leaving the facility				
	There is at least 30 metres between the edge of the play area and the boundary of the nearest property				
	• The buffer zone includes planting to enable children to experience natural scent, colour and texture.				
	Some individual seats are provided for parents or carers				
	It has a notice to indicate that the area is for use by children only				
	It has litter bins at each access point and in proximity of each group of seats				
	It has convenient and secure cycle parking				
	Criteria for a Play centre:				
	Largely situated indoors				
	It has play workers and indoor space for arts and crafts activities				
	Its outdoor space will be insufficient or unsuitable for adventurous activities				
	Criteria for an Adventure Playground:				
	A playground with play workers at which children have challenging opportunities				
	Activities may well include using tools, lighting fires, digging etc				
	It has sufficient space outside for such activities				
	Has indoor space for arts and crafts activities				
	Criteria for a Doorstep/Toddler Playground:				
	Designed for small children and is very close to housing				
	• Limited number of items of equipment, usually no more than 3, available.				
	Play area should be located away from busy roads				
	A 5 metre wide buffer zone should exist between the perimeter of the playground and housing				
	Adequate seating should be provided for adults				
Q20	Recreational role -				
	The relevant boxes should be ticked if the site performs one or more of the recreational roles identified.				
	Active Recreation - a major role is where at least 40% of the usage of the site is likely to be dedicated to the type of activity identified.				
	Noisy sports to be identified				
	Informal recreation - a major role is where it is considered that the identified activity accounts for at least 40% of all on site activity.				
	A minor role is where an activity is likely to take place but does constitute a major activity				
	N/A should be ticked where the site does not support the recreational activity identified.				
	Dedicated provision should be identified if there are facilities for undertaking the activity.				
Q21	Informal provision should be ticked of there are no formal facilities but where other				
Q21	Informal provision should be ticked of there are no formal facilities but where other evidence suggests an activity takes place.				

A list of criteria which should be considered in relation to each factor is provided below. If the rating given does not adequately reflect all of the issues/problems identified on site highlight any differences in the comments box.

A WELCOMING PLACE FOR ALL

Welcoming

Is there a clearly defined entrance?

Is there a welcome/advisory sign which is an appropriate size and clear?

Is the entrance clean, tidy, well maintained and inviting

Are the site boundaries including hedges, gates etc. clearly defined and well maintained?

Good and safe access

How well is the open space linked with neighbouring areas? (consider both formal and informal connections and the number of entrances to the open space)

Is there adequate car parking spaces either within or adjacent to the open space? (Note if parking has to be paid for)

Are spaces well defined/maintained?

Is there provision for cycling within the open space including cycle routes (larger spaces) and cycle parking (if there are facilities which cyclists are likely to frequent)

Are roads, pathways and cycle ways constructed using appropriate materials are they level for safe use, are edges well defined, surfaces clean and debris and weed free?

0,1, Very Poor / 2,3,4 Poor / 5,6 Fair / 7 Good / 8 Very good / 9 Excellent / 10 Exceptional

Signage

Is the open space easy to locate?

Is there adequate signage to the open space? (if appropriate)

Is there a site plan within the space identifying the location of facilities/amenities? (if relevant)

Is there appropriate directional signage within the open space? (e.g. finger posts)

Equal access for all

Are there any physical barriers which prevent/obstruct access for pedestrian or cyclists? (Physical barriers may include busy roads with absence of pedestrian crossings in close proximity to the open space)

Are there barriers which would deter/preclude certain user groups from accessing the space (e.g. young children, women, the elderly etc)

Are there any physical barriers of access for people with mobility difficulties?

Flights of steps with no ramps, inadequate pathways ,lack of disabled parking, toilets etc.

HEALTHY, SAFE AND SECURE

Safe equipment and facilities

Do any of the facilities or equipment within the open space present a potential risk to users either because they are damaged or poorly maintained?

Personal security

Consider whether potential park users may be deterred from using the park for reasons of safety and security. Consider the following issues:

Is there natural surveillance from neighbouring properties? Are there potential ambush areas? Is there vandalism of park buildings/changing facilities which presents a poor image of the space Is the space well frequented? Does it have regular flows of people on routes through the open space Is the space well provided with lighting if it is likely to be used or has potential to be used at night Do the approaches to the open space feel open or do they feel intimidating?

Does the park have park rangers or similar?

Dog fouling

Is there evidence of dog fouling within the open space? Are children's play areas and sports pitches fenced from dogs?

Are there clearly defined dog walks or areas for Dogs?

Is there provision of bins for dog waste?

Appropriate provision of facilities

Does the park have the range of facilities (variety, size and number) which would be expected for the type of open space it is? Consider:

Children's play provision (for different age groups)

Spaces for different functions, informal recreation, walks, active sport, spaces for nature

Amenities (toilets, café, seating, shelters, club house, changing facilities)

Provision for a range of age ranges

Does the open space provide a varied and stimulating environment/landscaped

Is there provision for interpretation facilities if there are features of interest

0,1, Very Poor / 2,3,4 Poor / 5,6 Fair / 7 Good / 8 Very good / 9 Excellent / 10 Exceptional

Quality of facilities

Are the facilities which are provided fit for purpose? Consider the quality of facilities, whether they are in use, their physical condition/state of repair and their attractiveness to existing and potential users.

CLEAN AND WELL MAINTAINED

Are facilities within the open space clean and well maintained? (check for signs of graffiti/vandalism, broken glass etc).

Check toilets and other indoor facilities if access is available

Litter and waste management

Are there enough bins? Are they emptied regularly enough?

Are there facilities for recycling?

Is there evidence of fly tipping/abandoned cars etc?

Grounds maintenance and horticulture

Consider the number, variety, condition and health of planted areas within the park including grassed areas, trees, shrubs and bushes and formal planted areas.

Is there the range of vegetation types that may be expected for the type of open space?

	Buildings and infrastructure maintenance
	Park buildings (roofs, windows, signs of grafitti/vandalism, arson)
	Fences/site boundary (safe and secure)
	Other structures (bandstands, historic structures, information/interpretation points)
	Lighting (working)
	Paths etc. Good condition
	Equipment maintenance
	Park benches, Play equipment, Drinking fountains, etc.
Q22	Physical Character -
	Which of the descriptions listed best describe the physical character of the open space?
	Assess the composition of the park in terms of its land use pattern (to nearest 5% for each categor (Aerial photographs may assist with assessing the percentages for some of the larger spaces).
Q23	0,1, Very Poor / 2,3,4 Poor / 5,6 Fair / 7 Good / 8 Very good / 9 Excellent / 10 Exceptional
	Vegetation coverage and condition
	Assess the coverage and type of vegetation within the space to nearest 5% for each category. Assess the condition each type of vegetation (Good, Fair or Poor).
	Using a scale of 1-10 consider the appropriateness of arboricultural and woodland management arrangements.
	Identify any recommendations for change
Q24	Conservation and heritage -
	i) Using a scale of 1-10 consider the state of conservation of <u>natural</u> features within the site
	Natural defined as (Geomorphological features, woodland, scrub, grasslands, wetlands, open sand, running water, wasteland and derelict open land).
	0,1, Very Poor / 2,3,4 Poor / 5,6 Fair / 7 Good / 8 Very good / 9 Excellent / 10 Exceptional
	ii) Using a scale of 1-10 consider the conservation of <u>landscape</u> features within the site including individual landscape components, the 'strength of character' of the landscape defined as its distinctiveness and integrity and its overall condition.
	ii) Using a scale of 1-10 consider the <i>condition</i> of historic buildings and structures.
	Structures includes railings, gates and gate posts, walls, statues, fountains, bandstands etc.
	(Condition: the appearance and present management of the feature, along with its stability and likely rate of change from existing state).
	Not to be confused with survival. This can be defined as: the percentage of the original structure or features which remains intact/extant)
	Poor – little of the original style and finish can be recognised and the present condition wil likely lead to further degradation.
	Moderate – most of the original style and finish can be recognised but unless the rate of degradation can be arrested it will lead to loss of the present intelligibly of the feature.
	Good – the feature survives in its perceived original condition and at present no factors an

	Where appropriate refer to the extent/survival of historical features/structures in the comments box.
Q25	Threats and Disturbances –
	Tick where each threat or disturbance is present in the open space. Provide a description of each threat or disturbance.
Q26	Allotment provision and condition -
	No. plots & no. occupied from council records (for council sites)
	Estimate % abandoned/unmanaged plots
	Identify the nature of the water supply (piped water, water butts, none?
	Identify the presence of any communal facilities (trading shed, storage, meeting facilities etc. and their condition).
Q27	Other Topics –
	Vandalism/graffiti
	Note either none, some, or considerable for vandalism and graffiti.
	Drainage
	Note whether the open space has drainage, or whether flooding has affected the use of the open space.
	Smells
	Note whether the smells at the site are pleasant or unpleasant smells, and the potential source of the smell.
Q28	Scope for change/improvement -
	Select options for change or improvement bearing in mind the type of open space.
	Consider the feasibility, viability of options for improvement based upon answers to preceding questions and a visual assessment.
	Identify the rationale for the changes suggested.
Q29	Management & Marketing -
	Site Management
	Select relevant boxes based upon site assessment supplemented by information provided by Kingston.
Q30	Any other comments

APPENDIX B

List of Open Spaces by Ward and Type


Site UID	Site Name	Size (Ha)	Sub Area	Ownership	Typology	Details
1	Winey Hill	10.33	South of the Borough	RBK Own and Manage	natural and semi natural urban greenspaces	horse pasture
2	Sir Frances Baker Ground	2.87	South of the Borough	RBK Own and Manage	parks and gardens	· · · · · · · · · · · · · · · · · · ·
3	Jubilee Wood	3.44	South of the Borough	RBK Own and Manage	natural and semi natural urban greenspaces	LNR
4	Allotments	5.78	South of the Borough	RBK Own and Lease	allotments, commuinity gardens and city (urban) farms	
5	Gardens	0.45	Surbiton	RBK Own and Manage	amenity greenspace	conservation area and gardens
6	Victoria Recreation Ground	3.30	Surbiton	RBK Own and Manage	parks and gardens	
7	Union Street	0.01	Kingston Town	RBK Own and Manage	allotments, community gardens and city (urban) farms	SAME AS 9
8	Canbury Gardens	6.62	Kingston Town	RBK Own and Manage	parks and gardens	
9	Memorial Gardens	0.25	Kingston Town	RBK Own and Manage	allotments, commuinity gardens and city (urban) farms	
10	Union Street	0.01	Kingston Town	RBK Own and Manage	allotments, commulaity gardens and city (urban) farms	could not locate site SAME AS 9
13	118 - 132 Mount Road	0.28	South of the Borough	RBK Own and Manage	amenity greenspace	
12	Land at Mount Road	0.56	South of the Borough	RBK Own and Manage	amenity greenspace	
13	Claremont Gardens	0.67	South of the Borough	RBK Own and Manage	parks and gardens	gardens and conservation area
14	Fishponds	5.51	Surbiton	RBK Own and Manage	parks and gardens	Conservation area
15	Alexandra Recreation Ground	6.84	Surbiton	RBK Own and Manage	parks and gardens	
16	The Wood	1.46	Surbiton	RBK Own and Manage	natural and semi natural urban greenspaces	
17	Athlestan Recreation Ground	1.85	Kingston Town	RBK Own and Manage	parks and gardens	
18	Addison Garden Allotments	1.43	Kingston Town	RBK Own and Manage	allotments, community gardens and city (urban) farms	
	Parkfields	0.82	Kingston Town	RBK Own and Manage	allotments, community gardens and city (urban) farms	Allotments and open space next to youth
19 20	Park Road Allotments	0.82	Kingston Town	RBK Own and Lease	allotments, community gardens and city (urban) farms	Allourients and open space next to your
			Kingston Town	RBK Own and Lease	allotments, community gardens and city (urban) farms	
21	Wolsey Drive Allotments	1.32				
22	Latchmere Recreation Ground	3.61	Kingston Town	RBK Own and Manage	parks and gardens	
23	Public Open Space, Chessington Hill Park	11.98	South of the Borough	RBK Own and Manage	provision for children and teenagers	
24	Tolworth Main Allotments	8.57	Surbiton	RBK Own and Manage	allotments, community gardens and city (urban) farms	
25	Ladywood Allotments	0.40	South of the Borough	RBK Own and Manage	allotments, community gardens and city (urban) farms	
26	Recreation Ground	1.95	Maidens and Coombe	RBK Own and Manage	parks and gardens	adventure playground
27	Allotments	1.45	Maldens and Coombe	RBK Own and Manage	allotments, community gardens and city (urban) farms	
28	Knollmead Allotments	4.53	Surbiton	RBK Own and Manage	allotments, community gardens and city (urban) farms	
29	Elm Road Allotments	2.16	Maidens and Coombe	RBK Own and Lease	allotments, commuinity gardens and city (urban) farms	
30	land at Traps Lane Junction	0.15	Maldens and Coombe	RBK Own and Manage	amenity greenspace	small wayside garden
31	Recreation Ground	0.35	Maldens and Coombe	RBK Own and Manage	parks and gardens	
32	Dickerage Road Allotments	0.54	Maldens and Coombe	RBK Own and Manage	allotments, commuinity gardens and city (urban) farms	
33	Land at Traps Lane Junction	0.31	Maldens and Coombe	RBK Own and Manage	amenity greenspace	
34	Cromwell Avenue Recreation Ground	0.99	Maldens and Coombe	RBK Own and Manage	parks and gardens	
35	Alric Avenue Allotments	4.14	Maldens and Coombe	RBK Own and Lease	allotments, commuinity gardens and city (urban) farms	
36	Kingston Vale Allotments	0.92	Maldens and Coombe	RBK Own and Lease	allotments, commuinity gardens and city (urban) farms	
37	Allotment Gardens	0.87	Maldens and Coombe	RBK Own and Manage	allotments, commuinity gardens and city (urban) farms	
38	Open Space	2.04	Maldens and Coombe	RBK Own and Manage	natural and semi natural urban greenspaces	local nature reserve
39	Beverley Park	7.16	Maldens and Coombe	RBK Own and Manage	parks and gardens	Nature conservation, football + hockey p
40	Green Lane Recreation Ground	5.00	Maldens and Coombe	RBK Own and Manage	parks and gardens	children's playground
41	Public Open Space West of Elmbridge Avenue	8.51	Surbiton	RBK Own and Manage	parks and gardens	part of Hogsmill Valley Walk LNR
42	Raeburn Open Space	8.08	Surbiton	RBK Own and Manage	parks and gardens	Part of Hogsmill Valley walk LNR
43	Rose Walk Public Open Space	2.78	Surbiton	RBK Own and Manage	parks and gardens	· ·
44	Hogsmill Wood Public Open Space East	0.56	Maldens and Coombe	RBK Own and Manage	natural and semi natural urban greenspaces	
45	Public Open Space West	3.63	Surbiton	RBK Own and Manage	parks and gardens	
46	Public Open Space East	8.76	Maldens and Coombe	RBK Own and Manage	parks and gardens	local nature reserve part of Hogsmill VW
47	Jubilee Mead	1.20	Maldens and Coombe	RBK Own and Manage	natural and semi natural urban greenspaces	plnr old allotment managed for nature co
48	The Hollows + 6acre meadow Field 1203	0.60	Maldens and Coombe	RBK Own and Manage	natural and semi natural urban greenspaces	LNR
49	Field 2096	1.20	Maldens and Coombe	RBK Own and Manage	natural and semi natural urban greenspaces	
	Wilverley Crescent Allotments	0.09	Maldens and Coombe	RBK Own and Manage	allotments, community gardens and city (urban) farms	
50 51	The Plough	0.05	Maldens and Coombe	RBK Own and Manage	amenity greenspace	wayside garden
52	The Plough	0.05	Maldens and Coombe	RBK Own and Manage	amenity greenspace	verge
	Manor Park		Maldens and Coombe	RBK Own and Manage	parks and gardens	
53 54		10.36				
54	Open Land adjoining Dysart Avenue	4.65	Kingston Town	RBK Own and Manage	parks and gardens	wavaido apreloa
55	Land at Tangmere Grove	0.04	Kingston Town	RBK Own and Manage	parks and gardens	wayside garden

uth club

y pitches

VW conservation

56		0.00	Kingston Town	RBK Own and Manage	amenity greenspace	verges
57	•	0.00	Kingston Town	RBK Own and Manage	amenity greenspace	green verge with small trees
58	B Junction of Northweald Lane, Royal Park Gate	0.04	Kingston Town	RBK Own and Manage	provision for children and teenagers	verges
61	1 Grange Road Allotment Gardens	0.04	Kingston Town	RBK Own and Manage	allotments, commuinity gardens and city (urban) farms	
62	2 Elm Road Playground	0.81	Kingston Town	RBK Own and Manage	parks and gardens	
63	3 Kingston Road Allotment Gardens	4.68	Kingston Town	RBK Own and Manage	allotments, commuinity gardens and city (urban) farms	
64	4 Queen's Promenade	1.43	Kingston Town	RBK Own and Manage	linear open space/green corridor	riverside walkway
65	5 Land adjacent to River Thames	0.09	Kingston Town	RBK Own and Manage	linear open space/green corridor	riverside path
66	6 Thames Path beside John Lewis	0.10	Kingston Town	RBK Own and Manage	linear open space/green corridor	path adjacent to river
67	7 Riverside Walk	0.10	Kingston Town	RBK Own and Manage	linear open space/green corridor	riverside walkway
68	B The Gazebo Riverside Walk	0.04	Kingston Town	RBK Own and Manage	linear open space/green corridor	riverside walkway
69	9 Land at Queen's Reach	0.07	Kingston Town	RBK Own and Manage	amenity greenspace	formal gardens
70	2 Land adjacent to Queens Promenade	0.00	Kingston Town	RBK Own and Manage	linear open space/green corridor	couldn't locate site only land is p
7	1 Land at 106A	0.16	South of the Borough.	RBK Own and Manage	provision for children and teenagers	
72	2 Rear of Borax	0.63	South of the Borough	RBK Own and Manage	provision for children and teenagers	
73	3 Upper Brighton Road	0.06	Surbiton	RBK Own and Manage	amenity greenspace	grass verges
74	4 Crown Court, Library and Council Offices	0.51	Surbiton	RBK Own and Manage	green spaces within grounds of institution	formal gardens- war memorial
78	5 Red Lion Gardens	0.14	Surbiton	RBK Own and Manage	amenity greenspace	wayside garden
76	6 Alexandra Drive	0.19	Surbiton	RBK Own and Manage	provision for children and teenagers	
77	7 Rear of 23 - 32 Edith Gardens	0.48	Surbiton	RBK Own and Manage	natural and semi natural urban greenspaces	local nature reserve
78		0.07	Maldens and Coombe	RBK Own and Manage	provision for children and teenagers	
79		0.41	Maldens and Coombe	RBK Own and Manage	amenity greenspace	sports centre
80	· · · · · · · · · · · · · · · · · · ·	0.18	Maldens and Coombe	RBK Own and Manage	amenity greenspace	, garden
81		0.00	Maldens and Coombe	RBK Own and Manage	provision for children and teenagers	с
82	-	0.27	Maldens and Coombe	RBK Own and Manage	provision for children and teenagers	links to Hogsmill Walk
83		0.03	Maldens and Coombe	RBK Own and Manage	provision for children and teenagers	
84		0.03	Maldens and Coombe	RBK Own and Manage	provision for children and teenagers	
85		0.09	Surbiton	RBK Own and Manage	provision for children and teenagers	
86		0.60	South of the Borough	RBK Own and Manage	provision for children and teenagers	
89	. –	5.09	Kingston Town	RBK Own and Manage	parks and gardens	
90		1.17	Kingston Town	RBK Own and Manage	parks and gardens	Next to Leisure Centre
91	· · · · · · · · · · · · · · · · · · ·	1.25	Kingston Town	RBK Own and Manage	allotments, community gardens and city (urban) farms	
92		0.51	Kingston Town	RBK Own and Manage	cemeteries and churchyards	
93		0.41	Surbiton	RBK Own and Manage	cemeteries and churchyards	
94		0.17	Kingston Town	RBK Own and Manage	allotments, community gardens and city (urban) farms	garden
95		0.21	Kingston Town	RBK Own and Manage	linear open space/green corridor	Riverside Walk
97		0.23	Maldens and Coombe	RBK Own and Manage	provision for children and teenagers	
98		1.27	Maldens and Coombe	RBK Own and Manage	provision for children and teenagers	
99		8.43	South of the Borough	RBK Own and Manage	parks and gardens	playground
10		0.02	Surbiton	RBK Own and Manage	provision for children and teenagers	playground
10		17.31	Surbiton	RBK Own and Manage	parks and gardens	
10		10.17	South of the Borough	RBK Own and Manage	parks and gardens	
10			South of the Borough	RBK Own and Manage	parks and gardens	
		2.53	Surbiton	RBK Own and Manage	natural and semi natural urban greenspaces	woodland/glades LNR
10		1.83		•		woodiand/glades_ENT
10		0.48	Kingston Town	RBK Own and Manage	parks and gardens	wavaida aardan
10		0.15	Kingston Town	RBK Own and Manage	amenity greenspace	wayside garden
10	•	0.19	Kingston Town	RBK Own and Manage	amenity greenspace	boathouse with land
11		7.23	Kingston Town	RBK Own and Manage	parks and gardens	playground
11:	-	7.23	Kingston Town	RBK Own and Manage	outdoor sports facilities	football club
11		0.10	Kingston Town	RBK Own and Manage	cemeteries and churchyards	Church Yard
11	-	0.72	Kingston Town	RBK Own and Manage	amenity greenspace	small wayside garden and grass
11		1.83	Kingston Town	RBK Own and Manage	outdoor sports facilities	school
11:		2.49	Kingston Town	RBK Own and Manage	outdoor sports facilities	·
11:		0.82	Kingston Town	RBK Own and Manage	outdoor sports facilities	school with playground
12		0.32	Kingston Town	RBK Own and Manage	provision for children and teenagers	formerly playground, small conc
12	1 Tiffin Girls School and North Kingston Centre	6.65	Kingston Town	RBK Own and Manage	outdoor sports facilities	school



122 Alexandra Infant School and St Pauls Junior School 123 Robin Hood Primary School 124 Coombe Girls School 125 Coorpus Christi School 126 Corpus Christi School 127 King Athelstan Infants and Junior School 128 New Malden Library 129 Land at Martin House 130 The Mount Primary School 131 Christ Church C of E Junior School 132 Fairfield Nursery School 133 Fairfield Nursery School 134 St Josephs RC Primary School 135 Agar House 136 Bedelsford School 137 Burlington Road School 138 St Andrews and St Marks C of E Junior School 140 Grand Avenue Infant and Primary School 141 Dysart School 142 King Charles Centre 133 Dorist Church School 144 Redevelopment Area South Place off Alpha Rd 149 Christ Church School 150 St Andrews and St Marks 151 Malden Manor School 152 Land at L	
124Coombe Hill School125Coombe Girls School126Corpus Christi School127King Athelstan Infants and Junior School128New Malden Library129Land at Martin House130The Mount Primary School131Christ Church C of E Junior School132Christ Church C of E Junior School133Fairfield Nursery School134St Josephs RC Primary School135Agar House136Bedelsford School137Burlington Road School138St Andrews and St Marks C of E Junior School139Tolworth Junior School140Grand Avenue Infant and Primary School141Dysart School142King Charles Centre143Surbiton Hill Nursery School146Redevelopment Area South Place off Alpha Rd149Christ Church School150St Andrews and St Marks151Malden Manor School152Land at Library153Doris Venner Youth Centre154Green Lane Primary School155165-171 The Manor Drive156Malden Parochial School157Tolworth Recreation Centre158St Phillips Sch, Ellingham Sch and Chessington Co160Playing Field and School Playing Field161Moor Lane Junior School162Southborough Boys School163Buckland Infant and Nursery School164Land at 1-7 Victoria Road165Hook Commu	Infant School and St Pauls Junior Schoo 1.24
125Coombe Girls School126Corpus Christi School127King Athelstan Infants and Junior School128New Malden Library129Land at Martin House130The Mount Primary School131Christ Church C of E Junior School133Fairfield Nursery School134St Josephs RC Primary School135Agar House136Bedelsford School137Burlington Road School138St Andrews and St Marks C of E Junior School140Grand Avenue Infant and Primary School141Dysart School142King Charles Centre143Surbiton Hill Nursery School146Redevelopment Area South Place off Alpha Rd147Christ Church School150St Andrews and St Marks151Malden Manor School152Land at Library153Doris Venner Youth Centre154Green Lane Primary School155165-171 The Manor Drive166Malden Parochial School177Tolworth Recreation Centre158St Phillips Sch, Ellingham Sch and Chessington Co169Playing Field and School Playing Field161Moor Lane Junior School162Southborough Boys School163Buckland Infant and Nursery Schooi164Land at 1-7 Victoria Road165Hook Community Centre166Land at 1-7 Victoria Road167Land at Excelsior Close172Land at Residua	d Primary School 1.40
126Corpus Christi School127King Athelstan Infants and Junior School128New Malden Library129Land at Martin House130The Mount Primary School131Christ Church C of E Junior School132Christ Church C of E Junior School133Fairfield Nursery School134St Josephs RC Primary School135Agar House136Bedelsford School137Burlington Road School138St Andrews and St Marks C of E Junior School140Grand Avenue Infant and Primary School141Dysart School142King Charles Centre143Surbiton Hill Nursery School146Redevelopment Area South Place off Alpha Rd147Christ Church School150St Andrews and St Marks151Malden Manor School152Land at Library153Doris Venner Youth Centre154Green Lane Primary School155165-171 The Manor Drive156Malden Parochial School157Tolworth Recreation Centre159St Phillips Sch, Ellingham Sch and Chessington Co160Playing Field and School161Moor Lane Junior School162Southborough Boys School163Buckland Infant and Nursery School164Land at 1-7 Victoria Road165Hook Community Centre166Land at 1-7 Victoria Road167Land at Excelsior Close172Land at Rickle	ill School 2.77
127King Athelstan Infants and Junior School128New Malden Library129Land at Martin House130The Mount Primary School131Christ Church Infants School132Christ Church C of E Junior School133Fairfield Nursery School134St Josephs RC Primary School135Agar House136Bedelsford School137Burlington Road School138St Andrews and St Marks C of E Junior School139Tolworth Junior School140Grand Avenue Infant and Primary School141Dysart School142King Charles Centre143Surbiton Hill Nursery School146Redevelopment Area South Place off Alpha Rd149Christ Church School150St Andrews and St Marks151Malden Manor School152Land at Library153Doris Venner Youth Centre154Green Lane Primary School155165-171 The Manor Drive166Malden Parochial School157Tolworth Recreation Centre159St Phillips Sch, Ellingharm Sch and Chessington Co161Playing Field and School Playing Field163Buckland Infant and Nursery School164Land at Lovelace School165Hook Community Centre166Land at 1-7 Victoria Road167Land at 1-7 Victoria Road168Residual Land at 1-7 Victoria Road169Land at Excelsior Close170 <td>Sirls School 2.81</td>	Sirls School 2.81
128New Malden Library129Land at Martin House130The Mount Primary School131Christ Church Infants School132Christ Church C of E Junior School133Fairfield Nursery School134St Josephs RC Primary School135Agar House136Bedelsford School137Burlington Road School138St Andrews and St Marks C of E Junior School139Tolworth Junior School140Grand Avenue Infant and Primary School141Dysart School142King Charles Centre143Surbiton Hill Nursery School146Redevelopment Area South Place off Alpha Rd149Christ Church School150St Andrews and St Marks151Malden Manor School152Land at Library153Doris Venner Youth Centre154Green Lane Primary School155165-171 The Manor Drive156Malden Parochial School157Tolworth Recreation Centre159St Phillips Sch, Ellingharn Sch and Chessington Co160Playing Field and School Playing Field161Moor Lane Junior School162Southborough Boys School163Buckland Infant and Nursery School164Land at Lovelace School165Hook Community Centre166Land at 1-7 Victoria Road167Land at 1-7 Victoria Road168Residual Land at 1-7 Victoria Road169Land at Ex	risti School 3.90
129Land at Martin House130The Mount Primary School131Christ Church Infants School132Christ Church C of E Junior School133Fairfield Nursery School134St Josephs RC Primary School135Agar House136Bedelsford School137Burlington Road School138St Andrews and St Marks C of E Junior School139Tolworth Junior School140Grand Avenue Infant and Primary School141Dysart School142King Charles Centre143Surbiton Hill Nursery School146Redevelopment Area South Place off Alpha Rd147Christ Church School150St Andrews and St Marks151Malden Manor School152Land at Library153Doris Venner Youth Centre154Green Lane Primary School155165-171 The Maror Drive156Malden Parochial School157Tolworth Recreation Centre158Southborough Boys School169St Phillips Sch, Ellingham Sch and Chessington Co160Playing Field and School162Southborough Boys School163Buckland Infant and Nursery School164Land at Lovelace School165Hook Community Centre166Land at 1-7 Victoria Road167Land at 1-7 Victoria Road168Residual Land at 1-7 Victoria Road169Land at School Close170Land at Binkley Burrit	stan Infants and Junior School 1.20
130The Mount Primary School131Christ Church Infants School132Christ Church C of E Junior School133Fairfield Nursery School134St Josephs RC Primary School135Agar House136Bedelsford School137Burlington Road School138St Andrews and St Marks C of E Junior School139Tolworth Junior School140Grand Avenue Infant and Primary School141Dysart School142King Charles Centre143Surbiton Hill Nursery School146Redevelopment Area South Place off Alpha Rd149Christ Church School150St Andrews and St Marks151Malden Manor School152Land at Library153Doris Venner Youth Centre154Green Lane Primary School155165-171 The Manor Drive156Malden Parochial School157Tolworth Recreation Centre159St Phillips Sch, Ellingham Sch and Chessington Co160Playing Field and School Playing Field161Moor Lane Junior School162Southborough Boys School163Buckland Infant and Nursery School164Land at 1-7 Victoria Road165Hook Community Centre166Land at 1-7 Victoria Road167Land at 1-7 Victoria Road168Residual Land at 1-7 Victoria Road169Land at Brinkley Burritt Road169Land at Brinkley Burritt Road1	en Library 0.08
131Christ Church Infants School132Christ Church C of E Junior School133Fairfield Nursery School134St Josephs RC Primary School135Agar House136Bedelsford School137Burlington Road School138St Andrews and St Marks C of E Junior School139Tolworth Junior School140Grand Avenue Infant and Primary School141Dysart School142King Charles Centre143Surbiton Hill Nursery School146Redevelopment Area South Place off Alpha Rd149Christ Church School150St Andrews and St Marks151Malden Manor School152Land at Library153Doris Venner Youth Centre154Green Lane Primary School155165-171 The Manor Drive156Malden Parochial School157Tolworth Recreation Centre159St Phillips Sch, Ellingham Sch and Chessington Co160Playing Field and School Playing Field161Moor Lane Junior School162Southborough Boys School163Buckland Infant and Nursery School164Land at 1-7 Victoria Road165Hook Community Centre166Land at 1-7 Victoria Road167Land at 1-7 Victoria Road168Residual Land at 1-7 Victoria Road169Land at Excelsior Close170Land at Brinkley Burritt Road171Land at Brinkley Burritt Road17	
132Christ Church C of E Junior School133Fairfield Nursery School134St Josephs RC Primary School135Agar House136Bedelsford School137Burlington Road School138St Andrews and St Marks C of E Junior School139Tolworth Junior School140Grand Avenue Infant and Primary School141Dysart School142King Charles Centre143Surbiton Hill Nursery School146Redevelopment Area South Place off Alpha Rd150St Andrews and St Marks151Malden Manor School152Land at Library153Doris Venner Youth Centre154Green Lane Primary School155165-171 The Manor Drive166Malden Parochial School157Tolworth Recreation Centre158St Phillips Sch, Ellingham Sch and Chessington Co169Playing Field and School Playing Field161Moor Lane Junior School162Southborough Boys School163Buckland Infant and Nursery School164Land at 1-7 Victoria Road165Hook Community Centre166Land at 1-7 Victoria Road167Land at 1-7 Victoria Road168Residual Land at 1-7 Victoria Road169Land at Birnkley Burritt Road170Land at Birnkley Burritt Road171Land at Birnkley Burritt Road172Land at Childerley176Coronation Baths177 <t< td=""><td>t Primary School 1.54</td></t<>	t Primary School 1.54
133Fairfield Nursery School134St Josephs RC Primary School135Agar House136Bedelsford School137Burlington Road School138St Andrews and St Marks C of E Junior School139Tolworth Junior School140Grand Avenue Infant and Primary School141Dysart School142King Charles Centre143Surbiton Hill Nursery School144Redevelopment Area South Place off Alpha Rd159St Andrews and St Marks151Malden Manor School152Land at Library153Doris Venner Youth Centre154Green Lane Primary School155165-171 The Manor Drive166Malden Parochial School157Tolworth Recreation Centre158St Phillips Sch, Ellingham Sch and Chessington Co160Playing Field and School161Moor Lane Junior School162Southborough Boys School163Buckland Infant and Nursery School164Land at 1-7 Victoria Road165Hook Community Centre166Land at 1-7 Victoria Road167Land at Excelsior Close170Land at Excelsior Close171Land at Residual Land at 1-7 Victoria Road168Residual Land at 1-7 Victoria Road169Land at Childerley170Land at Sinkley Burritt Road173Land at 16-30 Willingham Way174Land at Childerley176Coronation B	
134St Josephs RC Primary School135Agar House136Bedelsford School137Burlington Road School138St Andrews and St Marks C of E Junior School139Tolworth Junior School140Grand Avenue Infant and Primary School141Dysart School142King Charles Centre143Surbiton Hill Nursery School144Redevelopment Area South Place off Alpha Rd149Christ Church School150St Andrews and St Marks151Malden Manor School152Land at Library153Doris Venner Youth Centre154Green Lane Primary School155165-171 The Manor Drive156Malden Parochial School157Tolworth Recreation Centre159St Phillips Sch, Ellingham Sch and Chessington Co160Playing Field and School Playing Field161Moor Lane Junior School162Southborough Boys School163Buckland Infant and Nursery School164Land at Lovelace School165Hook Community Centre166Land at 1-7 Victoria Road167Land at 1-7 Victoria Road168Residual Land at 1-7 Victoria Road169Land at Barinkley Burritt Road171Land at 16-30 Willingham Way174Land at Childerley176Coronation Baths177Land at Childerley176Coronation Baths177Land at watersplash close <td></td>	
135Agar House136Bedelsford School137Burlington Road School138St Andrews and St Marks C of E Junior School139Tolworth Junior School140Grand Avenue Infant and Primary School141Dysart School142King Charles Centre143Surbiton Hill Nursery School146Redevelopment Area South Place off Alpha Rd149Christ Church School150St Andrews and St Marks151Malden Manor School152Land at Library153Doris Venner Youth Centre154Green Lane Primary School155165-171 The Manor Drive156Malden Parochial School157Tolworth Recreation Centre159St Phillips Sch, Ellingham Sch and Chessington Co160Playing Field and School Playing Field161Moor Lane Junior School162Southborough Boys School163Buckland Infant and Nursery Schooi164Land at Lovelace School165Hook Community Centre166Land at 1-7 Victoria Road167Land at 1-7 Victoria Road168Residual Land at 1-7 Victoria Road169Land at Excelsior Close170Land at Binkley Burritt Road175Land at Childerley176Coronation Baths177Land at Childerley176Coronation Baths177Land at watersplash close178Coronation Baths179<	
136Bedelsford School137Burlington Road School138St Andrews and St Marks C of E Junior School139Tolworth Junior School140Grand Avenue Infant and Primary School141Dysart School142King Charles Centre143Surbiton Hill Nursery School144Redevelopment Area South Place off Alpha Rd149Christ Church School150St Andrews and St Marks151Malden Manor School152Land at Library153Doris Venner Youth Centre154Green Lane Primary School155165-171 The Manor Drive166Malden Parochial School167Tolworth Recreation Centre159St Phillips Sch, Ellingham Sch and Chessington Co160Playing Field and School161Moor Lane Junior School162Southborough Boys School163Buckland Infant and Nursery Schooi164Land at Lovelace School165Hook Community Centre166Land at 1-7 Victoria Road167Land at 1-7 Victoria Road168Residual Land at 1-7 Victoria Road169Land at Excelsior Close170Land at Excelsior Close171Land at Binkley Burritt Road175Land at Childerley176Coronation Baths177Land at Childerley178Coronation Baths179Rosebery Square180Gardens, Penrhyn Gardens	•
137Burlington Road School138St Andrews and St Marks C of E Junior School139Tolworth Junior School140Grand Avenue Infant and Primary School141Dysart School142King Charles Centre143Surbiton Hill Nursery School146Redevelopment Area South Place off Alpha Rd149Christ Church School150St Andrews and St Marks151Malden Manor School152Land at Library153Doris Venner Youth Centre154Green Lane Primary School155165-171 The Manor Drive156Malden Parochial School157Tolworth Recreation Centre159St Phillips Sch, Ellingharn Sch and Chessington Co160Playing Field and School Playing Field161Moor Lane Junior School162Southborough Boys School163Buckland Infant and Nursery School164Land at Lovelace School165Hook Community Centre166Land at 1-7 Victoria Road167Land at 1-7 Victoria Road168Residual Land at 1-7 Victoria Road169Land at Excelsior Close170Land at Excelsior Close171Land at 16-30 Willingharn Way174Land at Srinkley Burritt Road175Land at Childerley176Coronation Baths177Land at Watersplash close178Coronation Baths179Rosebery Square180Gardens, Penrhyn Ga	
138St Andrews and St Marks C of E Junior School139Tolworth Junior School140Grand Avenue Infant and Primary School141Dysart School142King Charles Centre143Surbiton Hill Nursery School146Redevelopment Area South Place off Alpha Rd149Christ Church School150St Andrews and St Marks151Malden Manor School152Land at Library153Doris Venner Youth Centre154Green Lane Primary School155165-171 The Manor Drive166Malden Parochial School157Tolworth Recreation Centre158St Phillips Sch, Ellingham Sch and Chessington Co160Playing Field and School Playing Field161Moor Lane Junior School162Southborough Boys School163Buckland Infant and Nursery School164Land at Lovelace School165Hook Community Centre166Land at 1-7 Victoria Road167Land at 1-7 Victoria Road168Residual Land at 1-7 Victoria Road169Land at Excelsior Close170Land at Excelsior Close172Land at Brinkley Burritt Road175Land at Childerley176Coronation Baths177Land at watersplash close178Coronation Baths179Rosebery Square180Gardens, Penrhyn Gardens	
139Tolworth Junior School140Grand Avenue Infant and Primary School141Dysart School142King Charles Centre143Surbiton Hill Nursery School146Redevelopment Area South Place off Alpha Rd149Christ Church School150St Andrews and St Marks151Malden Manor School152Land at Library153Doris Venner Youth Centre154Green Lane Primary School155165-171 The Manor Drive166Malden Parochial School157Tolworth Recreation Centre158St Phillips Sch, Ellingham Sch and Chessington Co160Playing Field and School Playing Field161Moor Lane Junior School162Southborough Boys School163Buckland Infant and Nursery School164Land at Lovelace School165Hook Community Centre166Land at 1-7 Victoria Road167Land at 1-7 Victoria Road168Residual Land at 1-7 Victoria Road169Land at Excelsior Close170Land at Excelsior Close171Land at Brinkley Burritt Road175Land at Childerley176Coronation Baths177Land at watersplash close178Coronation Baths179Rosebery Square180Gardens, Penrhyn Gardens	
140Grand Avenue Infant and Primary School141Dysart School142King Charles Centre143Surbiton Hill Nursery School146Redevelopment Area South Place off Alpha Rd149Christ Church School150St Andrews and St Marks151Malden Manor School152Land at Library153Doris Venner Youth Centre154Green Lane Primary School155165-171 The Manor Drive166Malden Parochial School157Tolworth Recreation Centre158St Phillips Sch, Ellingham Sch and Chessington Co160Playing Field and School Playing Field161Moor Lane Junior School162Southborough Boys School163Buckland Infant and Nursery School164Land at Lovelace School165Hook Community Centre166Land at 1-7 Victoria Road167Land at 1-7 Victoria Road168Residual Land at 1-7 Victoria Road169Land at Excelsior Close170Land at Excelsior Close171Land at Brinkley Burritt Road175Land at Childerley176Coronation Baths177Land at watersplash close178Coronation Baths179Rosebery Square180Gardens, Penrhyn Gardens	
141Dysart School142King Charles Centre143Surbiton Hill Nursery School144Redevelopment Area South Place off Alpha Rd149Christ Church School150St Andrews and St Marks151Malden Manor School152Land at Library153Doris Venner Youth Centre154Green Lane Primary School155165-171 The Manor Drive156Malden Parochial School157Tolworth Recreation Centre158St Phillips Sch, Ellingham Sch and Chessington Co160Playing Field and School Playing Field161Moor Lane Junior School162Southborough Boys School163Buckland Infant and Nursery Schooi164Land at Lovelace School165Hook Community Centre166Land at 1-7 Victoria Road167Land at 1-7 Victoria Road168Residual Land at 1-7 Victoria Road169Land at Excelsior Close170Land at Excelsior Close171Land at 16-30 Willingharn Way174Land at Brinkley Burritt Road175Land at Childerley176Coronation Baths177Land at watersplash close178Coronation Baths179Rosebery Square180Gardens, Penrhyn Gardens	
142King Charles Centre143Surbiton Hill Nursery School146Redevelopment Area South Place off Alpha Rd149Christ Church School150St Andrews and St Marks151Malden Manor School152Land at Library153Doris Venner Youth Centre154Green Lane Primary School155165-171 The Manor Drive156Malden Parochial School157Tolworth Recreation Centre159St Phillips Sch, Ellingham Sch and Chessington Co160Playing Field and School Playing Field161Moor Lane Junior School162Southborough Boys School163Buckland Infant and Nursery Schooi164Land at Lovelace School165Hook Community Centre166Land at 1-7 Victoria Road167Land at 1-7 Victoria Road168Residual Land at 1-7 Victoria Road169Land at Excelsior Close170Land at Ely Court173Land at 16-30 Willingham Way174Land at Brinkley Burritt Road175Land at Childerley176Coronation Baths177Land at watersplash close178Coronation Baths179Rosebery Square180Gardens, Penrhyn Gardens	•
143Surbiton Hill Nursery School146Redevelopment Area South Place off Alpha Rd149Christ Church School150St Andrews and St Marks151Malden Manor School152Land at Library153Doris Venner Youth Centre154Green Lane Primary School155165-171 The Manor Drive156Malden Parochial School157Tolworth Recreation Centre159St Phillips Sch, Ellingham Sch and Chessington Co160Playing Field and School Playing Field161Moor Lane Junior School162Southborough Boys School163Buckland Infant and Nursery Schooi164Land at Lovelace School165Hook Community Centre166Land at 1-7 Victoria Road167Land at 1-7 Victoria Road168Residual Land at 1-7 Victoria Road169Land at Excelsior Close170Land at Ely Court173Land at 16-30 Willingham Way174Land at Brinkley Burritt Road175Land at Childerley176Coronation Baths177Land at watersplash close178Coronation Baths179Rosebery Square180Gardens, Penrhyn Gardens	
146Redevelopment Area South Place off Alpha Rd149Christ Church School150St Andrews and St Marks151Malden Manor School152Land at Library153Doris Venner Youth Centre154Green Lane Primary School155165-171 The Manor Drive156Malden Parochial School157Tolworth Recreation Centre159St Phillips Sch, Ellingham Sch and Chessington Co160Playing Field and School Playing Field161Moor Lane Junior School162Southborough Boys School163Buckland Infant and Nursery School164Land at Lovelace School165Hook Community Centre166Land at 1-7 Victoria Road167Land at 1-7 Victoria Road168Residual Land at 1-7 Victoria Road169Land at Excelsior Close170Land at Ely Court173Land at 16-30 Willingham Way174Land at Childerley175Land at Childerley176Coronation Baths177Land at watersplash close178Coronation Baths179Rosebery Square180Gardens, Penrhyn Gardens	
149Christ Church School150St Andrews and St Marks151Malden Manor School152Land at Library153Doris Venner Youth Centre154Green Lane Primary School155165-171 The Manor Drive156Malden Parochial School157Tolworth Recreation Centre159St Phillips Sch, Ellingham Sch and Chessington Co160Playing Field and School Playing Field161Moor Lane Junior School162Southborough Boys School163Buckland Infant and Nursery School164Land at Lovelace School165Hook Community Centre166Land at 1-7 Victoria Road167Land at 1-7 Victoria Road168Residual Land at 1-7 Victoria Road169Land at Excelsior Close170Land at Excelsior Close171Land at 16-30 Willingham Way174Land at Srinkley Burritt Road175Land at Childerley176Coronation Baths177Land at watersplash close178Coronation Baths179Rosebery Square180Gardens, Penrhyn Gardens	•
150St Andrews and St Marks151Malden Manor School152Land at Library153Doris Venner Youth Centre154Green Lane Primary School155165-171 The Manor Drive156Malden Parochial School157Tolworth Recreation Centre158St Phillips Sch, Ellingham Sch and Chessington Co160Playing Field and School Playing Field161Moor Lane Junior School162Southborough Boys School163Buckland Infant and Nursery School164Land at Lovelace School165Hook Community Centre166Land at 1-7 Victoria Road167Land at 1-7 Victoria Road168Residual Land at 1-7 Victoria Road169Land at Excelsior Close170Land at Excelsior Close171Land at 16-30 Willingham Way174Land at Childerley175Land at Childerley176Coronation Baths177Land at watersplash close178Coronation Baths179Rosebery Square180Gardens, Penrhyn Gardens	
151Malden Manor School152Land at Library153Doris Venner Youth Centre154Green Lane Primary School155165-171 The Manor Drive156Malden Parochial School157Tolworth Recreation Centre159St Phillips Sch, Ellingham Sch and Chessington Co160Playing Field and School Playing Field161Moor Lane Junior School162Southborough Boys School163Buckland Infant and Nursery School164Land at Lovelace School165Hook Community Centre166Land at 1-7 Victoria Road167Land at 1-7 Victoria Road168Residual Land at 1-7 Victoria Road169Land at Excelsior Close170Land at Excelsior Close171Land at Finkley Burritt Road173Land at Grilderley174Land at Childerley175Land at Childerley176Coronation Baths177Land at watersplash close178Coronation Baths179Rosebery Square180Gardens, Penrhyn Gardens	
152Land at Library153Doris Venner Youth Centre154Green Lane Primary School155165-171 The Manor Drive156Malden Parochial School157Tolworth Recreation Centre159St Phillips Sch, Ellingham Sch and Chessington Co160Playing Field and School Playing Field161Moor Lane Junior School162Southborough Boys School163Buckland Infant and Nursery School164Land at Lovelace School165Hook Community Centre166Land at 1-7 Victoria Road167Land at 1-7 Victoria Road168Residual Land at 1-7 Victoria Road169Land at Excelsior Close170Land at Excelsior Close171Land at 16-30 Willingham Way174Land at Brinkley Burritt Road175Land at Childerley176Coronation Baths177Land at watersplash close178Coronation Baths179Rosebery Square180Gardens, Penrhyn Gardens	· · · · · · · · · · · · · · · · · · ·
153Doris Venner Youth Centre154Green Lane Primary School155165-171 The Manor Drive156Malden Parochial School157Tolworth Recreation Centre159St Phillips Sch, Ellingham Sch and Chessington Co160Playing Field and School Playing Field161Moor Lane Junior School162Southborough Boys School163Buckland Infant and Nursery School164Land at Lovelace School165Hook Community Centre166Land at 1-7 Victoria Road167Land at 1-7 Victoria Road168Residual Land at 1-7 Victoria Road169Land at Excelsior Close170Land at Excelsior Close171Land at 16-30 Willingham Way174Land at Prinkley Burritt Road175Land at Childerley176Coronation Baths177Land at watersplash close178Coronation Baths179Rosebery Square180Gardens, Penrhyn Gardens	
154Green Lane Primary School155165-171 The Manor Drive156Malden Parochial School157Tolworth Recreation Centre159St Phillips Sch, Ellingham Sch and Chessington Co160Playing Field and School Playing Field161Moor Lane Junior School162Southborough Boys School163Buckland Infant and Nursery School164Land at Lovelace School165Hook Community Centre166Land at 1-7 Victoria Road167Land at 1-7 Victoria Road168Residual Land at 1-7 Victoria Road169Land at Excelsior Close170Land at Excelsior Close172Land at 16-30 Willingham Way174Land at Srinkley Burritt Road175Land at Childerley176Coronation Baths177Land at watersplash close178Coronation Baths179Rosebery Square180Gardens, Penrhyn Gardens	•
155165-171 The Manor Drive156Malden Parochial School157Tolworth Recreation Centre159St Phillips Sch, Ellingham Sch and Chessington Co160Playing Field and School Playing Field161Moor Lane Junior School162Southborough Boys School163Buckland Infant and Nursery School164Land at Lovelace School165Hook Community Centre166Land at 1-7 Victoria Road167Land at 1-7 Victoria Road168Residual Land at 1-7 Victoria Road169Land at Excelsior Close170Land at Excelsior Close171Land at 16-30 Willingham Way174Land at Childerley175Land at Childerley176Coronation Baths177Land at watersplash close178Coronation Baths179Rosebery Square180Gardens, Penrhyn Gardens	
 Malden Parochial School Tolworth Recreation Centre St Phillips Sch, Ellingham Sch and Chessington Co Playing Field and School Playing Field Moor Lane Junior School Southborough Boys School Buckland Infant and Nursery School Land at Lovelace School Hook Community Centre Land at 1-7 Victoria Road Residual Land at 1-7 Victoria Road Residual Land at 1-7 Victoria Road Land at Excelsior Close Land at Excelsior Close Land at 16-30 Willingham Way Land at Brinkley Burritt Road Coronation Baths Coronation Baths Coronation Baths Rosebery Square Gardens, Penrhyn Gardens 	•
 157 Tolworth Recreation Centre 159 St Phillips Sch, Ellingham Sch and Chessington Co 160 Playing Field and School Playing Field 161 Moor Lane Junior School 162 Southborough Boys School 163 Buckland Infant and Nursery Schooi 164 Land at Lovelace School 165 Hook Community Centre 166 Land at 1-7 Victoria Road 167 Land at 1-7 Victoria Road 168 Residual Land at 1-7 Victoria Road 169 Land at Excelsior Close 170 Land at Excelsior Close 172 Land at 16-30 Willingham Way 174 Land at Srinkley Burritt Road 175 Land at Childerley 176 Coronation Baths 177 Land at watersplash close 178 Coronation Baths 179 Rosebery Square 180 Gardens, Penrhyn Gardens 	•••••
159St Phillips Sch, Ellingham Sch and Chessington Co160Playing Field and School Playing Field161Moor Lane Junior School162Southborough Boys School163Buckland Infant and Nursery School164Land at Lovelace School165Hook Community Centre166Land at 1-7 Victoria Road167Land at 1-7 Victoria Road168Residual Land at 1-7 Victoria Road169Land at Excelsior Close170Land at Excelsior Close172Land at 16-30 Willingham Way174Land at Childerley176Coronation Baths177Land at watersplash close178Coronation Baths179Rosebery Square180Gardens, Penrhyn Gardens	
 Playing Field and School Playing Field Moor Lane Junior School Southborough Boys School Buckland Infant and Nursery School Buckland Infant and Nursery School Land at Lovelace School Hook Community Centre Land at 1-7 Victoria Road Land at 1-7 Victoria Road Residual Land at 1-7 Victoria Road Land at Excelsior Close Land at Excelsior Close Land at 16-30 Willingham Way Land at Brinkley Burritt Road Coronation Baths Coronation Baths Rosebery Square Gardens, Penrhyn Gardens 	
161Moor Lane Junior School162Southborough Boys School163Buckland Infant and Nursery School164Land at Lovelace School165Hook Community Centre166Land at 1-7 Victoria Road167Land at 1-7 Victoria Road168Residual Land at 1-7 Victoria Road169Land at Excelsior Close170Land at Excelsior Close172Land at Birnkley Burritt Road173Land at Srinkley Burritt Road175Land at Childerley176Coronation Baths177Land at watersplash close178Coronation Baths179Rosebery Square180Gardens, Penrhyn Gardens	
162Southborough Boys School163Buckland Infant and Nursery School164Land at Lovelace School165Hook Community Centre166Land at 1-7 Victoria Road167Land at 1-7 Victoria Road168Residual Land at 1-7 Victoria Road169Land at Excelsior Close170Land at Excelsior Close172Land at Ely Court173Land at 16-30 Willingham Way174Land at Brinkley Burritt Road175Land at Childerley176Coronation Baths177Land at watersplash close178Coronation Baths179Rosebery Square180Gardens, Penrhyn Gardens	
163Buckland Infant and Nursery School164Land at Lovelace School165Hook Community Centre166Land at 1-7 Victoria Road167Land at 1-7 Victoria Road168Residual Land at 1-7 Victoria Road169Land at Excelsior Close170Land at Excelsior Close172Land at Ely Court173Land at 16-30 Willingham Way174Land at Brinkley Burritt Road175Land at Childerley176Coronation Baths177Land at watersplash close178Coronation Baths179Rosebery Square180Gardens, Penrhyn Gardens	
 164 Land at Lovelace School 165 Hook Community Centre 166 Land at 1-7 Victoria Road 167 Land at 1-7 Victoria Road 168 Residual Land at 1-7 Victoria Road 169 Land at Excelsior Close 170 Land at Excelsior Close 172 Land at Ely Court 173 Land at 16-30 Willingham Way 174 Land at Brinkley Burritt Road 175 Land at Childerley 176 Coronation Baths 177 Land at watersplash close 178 Coronation Baths 179 Rosebery Square 180 Gardens, Penrhyn Gardens 	5 ,
 Hook Community Centre Land at 1-7 Victoria Road Land at 1-7 Victoria Road Residual Land at 1-7 Victoria Road Residual Land at 1-7 Victoria Road Land at Excelsior Close Land at Excelsior Close Land at Ely Court Land at Ely Court Land at 16-30 Willingham Way Land at Brinkley Burritt Road Land at Childerley Coronation Baths Coronation Baths Rosebery Square Gardens, Penrhyn Gardens 	-
166Land at 1-7 Victoria Road167Land at 1-7 Victoria Road168Residual Land at 1-7 Victoria Road169Land at Excelsior Close170Land at Excelsior Close171Land at Excelsior Close172Land at Ely Court173Land at 16-30 Willingham Way174Land at Brinkley Burritt Road175Land at Childerley176Coronation Baths177Land at watersplash close178Coronation Baths179Rosebery Square180Gardens, Penrhyn Gardens	
 167 Land at 1-7 Victoria Road 168 Residual Land at 1-7 Victoria Road 169 Land at Excelsior Close 170 Land at Excelsior Close 172 Land at Ely Court 173 Land at 16-30 Willingham Way 174 Land at Brinkley Burritt Road 175 Land at Childerley 176 Coronation Baths 177 Land at watersplash close 178 Coronation Baths 179 Rosebery Square 180 Gardens, Penrhyn Gardens 	,
 169 Land at Excelsior Close 170 Land at Excelsior Close 172 Land at Ely Court 173 Land at 16-30 Willingham Way 174 Land at Brinkley Burritt Road 175 Land at Childerley 176 Coronation Baths 177 Land at watersplash close 178 Coronation Baths 179 Rosebery Square 180 Gardens, Penrhyn Gardens 	÷
 170 Land at Excelsior Close 172 Land at Ely Court 173 Land at 16-30 Willingham Way 174 Land at Brinkley Burritt Road 175 Land at Childerley 176 Coronation Baths 177 Land at watersplash close 178 Coronation Baths 179 Rosebery Square 180 Gardens, Penrhyn Gardens 	
 172 Land at Ely Court 173 Land at 16-30 Willingham Way 174 Land at Brinkley Burritt Road 175 Land at Childerley 176 Coronation Baths 177 Land at watersplash close 178 Coronation Baths 179 Rosebery Square 180 Gardens, Penrhyn Gardens 	celsior Close 0.16
 173 Land at 16-30 Willingham Way 174 Land at Brinkley Burritt Road 175 Land at Childerley 176 Coronation Baths 177 Land at watersplash close 178 Coronation Baths 179 Rosebery Square 180 Gardens, Penrhyn Gardens 	celsior Close 0.06
 174 Land at Brinkley Burritt Road 175 Land at Childerley 176 Coronation Baths 177 Land at watersplash close 178 Coronation Baths 179 Rosebery Square 180 Gardens, Penrhyn Gardens 	Court 0.07
 175 Land at Childerley 176 Coronation Baths 177 Land at watersplash close 178 Coronation Baths 179 Rosebery Square 180 Gardens, Penrhyn Gardens 	-30 Willingham Way 0.03
 176 Coronation Baths 177 Land at watersplash close 178 Coronation Baths 179 Rosebery Square 180 Gardens, Penrhyn Gardens 	nkley Burritt Road 0.07
 177 Land at watersplash close 178 Coronation Baths 179 Rosebery Square 180 Gardens, Penrhyn Gardens 	ilderley 0.12
 178 Coronation Baths 179 Rosebery Square 180 Gardens, Penrhyn Gardens 	Baths 0.07
179 Rosebery Square180 Gardens, Penrhyn Gardens	tersplash close 0.01
180 Gardens, Penrhyn Gardens	Baths 0.01
180 Gardens, Penrhyn Gardens	Square 0.10
181 Gardens, Penrhyn Gardens	-
	-
182 Gardens, Penrhyn Gardens	Penrhyn Gardens 0.04
183 1 Gloucester Road	er Road 0.06
	· ·

Kingston Town Maldens and Coombe Maldens and Coombe Maldens and Coombe Maldens and Coombe Kingston Town Maldens and Coombe Maldens and Coombe Kingston Town Maldens and Coombe Maldens and Coombe Kingston Town Kingston Town Kingston Town Kingston Town Maidens and Coombe Surbiton Surbiton Surbiton Surbiton Surbiton Surbiton Surbiton Surbiton Surbiton Maldens and Coombe Surbiton South of the Borough Surbiton South of the Borough Kingston Town Maldens and Coombe

RBK Own and Manage **RBK Own and Manage** RBK Own and Manage **RBK Own and Manage** RBK Own and Manage **RBK Own and Manage** RBK Own and Manage **RBK Own and Manage**

outdoor sports facilities outdoor sports facilities green spaces within grounds of institution outdoor sports facilities outdoor sports facilities provision for children and teenagers amenity greenspace amenity greenspace outdoor sports facilities provision for children and teenagers green spaces within grounds of institution amenity greenspace green spaces within grounds of institution amenity greenspace provision for children and teenagers outdoor sports facilities outdoor sports facilities outdoor sports facilities green spaces within grounds of institution green spaces within grounds of institution allotments, community gardens and city (urban) farms green spaces within grounds of institution natural and semi natural urban greenspaces green spaces within grounds of institution outdoor sports facilities outdoor sports facilities amenity greenspace amenity greenspace outdoor sports facilities amenity greenspace outdoor sports facilities amenity greenspace provision for children and teenagers amenity greenspace amenity greenspace provision for children and teenagers amenity greenspace amenity greenspace amenity greenspace amenity greenspace amenity greenspace amenity greenspace

school with playground school school- tarmac playground school with playground school with playground and field library - hard landscaping

large grass verge school playground, asphalt courts mixed use playground/wayside garden Hard surface combined with corpus christi school small wayside garden playground and wayside garden wayside garden playground school with playground school with playground playground playground (majority asphalt/tar surface) school with playground rose garden playcentre ground overgrown site school playground SAME AS 138 Schoo! large verge wayside garden school not found school Schools school school School

school school hard surface SAME AS 166 SAME AS 166 SAME AS 169 Hard standing and grasses area Hard standing Playground open land Housing land Playground and grass land Housing Estate Housing Estate

wayside garden SAME AS 180

wayside garden SAME AS 180

wayside garden

outside flats

184 Residual Land Rear of Deerhurst Wessex Close 0.12 185 Wessex Close 0.03 186 35 Bowness Crescent 0.02 187 40 Keswick Avenue 0.03 188 Land at 29-39 Keswick Avenue 0.17 189 Land at 185 Robin Hood Way 0.02 190 Land at 183 Robin Hood Way 0.02 191 Residual Land at Bramley House 0.38 193 Land at Kingston Lodge and Acacia House 0.16 195 Cumberland House 1.48 196 Lumley House 0.65 197 Land at Widden House and Downfield House 0.89 198 Land at South Lane, New House and Sheephouse 2.60 199 Land at 8 Kingswood Close 0.02 200 Land on corner of Voewood Close and Motspur Par 0.01 201 Rear of 5-11 Villiers Close 0.02 202 Rear of 47-59 Addison Gardens 0.01 207 Redevelopment Area Howard Road - rear of 1a Hov 0.02 208 Part of Redevelopment area - Howard Road 0.01 209 Oakwood King Charles Road 0.04Land at Cranleigh Hobill Walk 210 0.63 211 Hobill Walk 0.07 213 Rear of 68-86 Hobill Walk 0.05 214 Land at the front of 5-10 Holmwood 0.03 215 Residual land at Holm-Percy Court 0.14 216 Surbiton Children's Centre, Alpha Road 0.06 217 Alfriston 0.20 218 Vacant Land 0.08 219 Vacant land on the corner of Chessington Court 0.01 220 Vacant land on the corner of Chessington Court 0.04 221 Residual land at 14 Holmwood Road 0.09 222 Land in front of 22 Frimley Road 0.01 223 Residual land at 22-32 Frimley Road 0.01 224 Residual land in front of 50-64 Frimley Road 0.23 225 Residual land at 81-113 Frimley Road 0.10 226 Residual land in front of Chessington Court 0.02 227 1 and in front of 57 Station Road 0.03 228 Rear of 18-26 York Way 0.12 230 Residual outside 8-29 Bailey Crescent 0.03 231 Residual land at Fleetwood Close 0.02 232 Residual land at Glen Road 0.20 233 Land at Southborough Boys School 0.21 234 Land along Hook Rise North 0.37 235 Allotment Gardens 1-15 Pear Tree Close (playgrou) 0.09 236 Residual land at 33-44 Willcocks Close 0.04 237 Residual land at 21-32 Willcocks Close 0.06 238 Residual land 9-20 Willcocks Close 0.03 239 Madingley/ Cambridge Road Estate 1.04 240 Canbury Court 0.35 241 Land on the corner of Kings Road 0.10 242 Waights Court (west side) 0.09 243 Waights Court (east side) 0.04 244 Residual land at 1-42 York Road, Dale Court 0.13 245 Drovers Court 0.04 247 Residual land at Lovekyn Close 0.06 248 Land on the edge of Greenleas 0.03

Maidens and Coombe Maldens and Coombe Kingston Town Maidens and Coombe Maldens and Coombe Maldens and Coombe Maldens and Coombe Maldens and Coombe Surbiton Surhiton South of the Borough Kingston Town Kingston Town

RBK Own and Manage **RBK Own and Manage** RBK Own and Manage **RBK Own and Manage** RBK Own and Manage RBK Own and Manage RBK Own and Manage **RBK Own and Manage** RBK Own and Manage **RBK Own and Manage** RBK Own and Manage **RBK Own and Manage** RBK Own and Manage RBK Own and Manage

amenity greenspace amenity greenspace amenity greenspace amenity greenspace amenity greenspace natural and semi natural urban greenspaces outdoor sports facilities amenity greenspace provision for children and teenagers provision for children and teenagers amenity greenspace provision for children and teenagers amenity greenspace amenity greenspace provision for children and teenagers amenity greenspace provision for children and teenagers amenity greenspace amenity greenspace provision for children and teenagers amenity greenspace amenity greenspace amenity greenspace amenity greenspace provision for children and teenagers amenity greenspace amenity greenspace amenity greenspace provision for children and teenaders amenity greenspace provision for children and teenagers amenity greenspace amenity greenspace provision for children and teenagers provision for children and teenagers amenity greenspace amenity greenspace provision for children and teenagers amenity greenspace natural and semi natural urban greenspaces

grass area

small o/s with children's play equipment outside housing block outside housing block verge verge verges backland backland

small green roadside verge grassy mound attached to housing estate basketball court outside housing grassed area surrounding houses. Car Parking outside housing outside housing children's playground outside housing small verges in front of housing Developed land grass verge verges veraes

verges verges

veraes

Backland small wayside garden

verges surrounding school veraes Playground

wayside garden Wayside Garden Wayside Garden ? Can't find? wayside garden and car park wayside garden and car park wayside garden small wayside garden wayside garden disused car park and grass verges

249	Land on the edge of Greenleas
250	Land at Millfield
252	Land at Millfield outside Kestral Lodge
253	Land at Millfield
254	Land on Dickerage Lane and back of Lincoln Road
255	Field 9741 Fairoak Lane
256	Balgowan Close
257	Tolworth Crt Farm Field
258	Tolworth Court Farm
259	Coombe Hill Golf Club
260	Coombe Wood Golf Course
263	Kingston Cemetery
264	Surbiton Cemetery
265	Land at The Green
266	Malden Golf Club
267	Railway Verge from Poplar Grove to Coombe Rd
268	Mansfield Open Space and playground
269	Public Open Space
270	Rear of Fennel Court
271	Field 0843
272	Queen Mary Recreation Ground and Field 8365
274	Surbiton Tennis Club
275	Surbiton Croquet Club
276	Deckers Sports and Social Club
277	Playing Fields
278	Beverley Park Allotment Gardens
279	Hawker Centre
280	Addison Allotment Extensions
281	Moor Lane Allotments
282	Malden Manor Allotments
284	Raebum Avenue Allotments
285	Churchfields Allotments
286	Woodview Playground
288	Knollmead Playground
289	King Edwards Recreation Ground
291	Rear of Chessington Hill Park
300	Blagdon Road Recreation Ground
301	North End of Leatherhead Golf Course
302	Land adjacent to Jubilee Wood
303	Jubilee Wood
304	Sixty Acre Wood
305	Barwell Lane
306	Chessington Wood
307	Land South of Golf Centre
308	Chessington Golf Centre
309	Land behind Drake Road
310	Land at Drake Road
311	Sports ground
312	Former Sports Ground, Clayton Road
313	Kingston Uni Sports Ground
314	Maori Sports Ground, now The River Club
315	Richard Challoner School Playing Fields
316	Kings College Extensions
317	LSE Sports Ground
318	Kings College New Malden Sports Ground
319	Richard Challoner School

Kingston Town Kingston Town Kingston Town Kingston Town Kingston Town South of the Borough Maldens and Coombe South of the Borough Surbiton Maldens and Coombe Maldens and Coombe Kingston Town Surbiton Maldens and Coombe Maldens and Coombe Maldens and Coombe South of the Borough Surbiton Surbiton Surbiton Maldens and Coombe Maldens and Coombe Kingston Town Kingston Town South of the Borough Maldens and Coombe Surbiton South of the Borough South of the Borough Surbiton South of the Borough South of the Borough Maldens and Coombe South of the Borough Surbiton Surbiton Surbiton Maldens and Coombe Maldens and Coombe Maldens and Coombe Maldens and Coombe

0.00

0.04

0.02

0.03

0.16

0.17

0.16

41.68

2.54

51.29

16.61

13.15

4.37

0.34

43.10

0.36

0.59

0.80

0.01

3.07

4.82

1.97

1.03

4.10

3.88

0.72

3.08

1.47

1.71

0.86

0.52

1.21

0.11

0.06

7.34

1.91

2.10

0.81

1.37

2.14

17.72

7.36

8.37

2.66

11.60

0.89

8.35

2.79

6.24

1.27

7.96

4.27

5.49

11.73

6.32

1.14

RBK Own and Manage **RBK Own and Manage** RBK Own and Manage RBK Own and Lease RBK Own and Lease **RBK Own and Manage RBK Own and Manage RBK Own and Manage** RBK Own and Manage **RBK Own and Manage RBK Own and Manage RBK Own and Manage** RBK Own and Manage RBK Own and Manage RBK Own and Manage RBK Own and Lease RBK Own and Lease RBK Own and Manage RBK Own and Manage RBK Own and Lease RBK Own and Manage RBK Own and Manage RBK Own and Manage RBK Own and Lease RBK Own and Manage Non RBK Ownership Non RBK Ownership

natural and semi natural urban greenspaces amenity greenspace amenity greenspace amenity greenspace amenity greenspace accessible countryside in urban fringe areas amenity greenspace natural and semi natural urban greenspaces accessible countryside in urban fringe areas outdoor sports facilities outdoor sports facilities cemeteries and churchyards cemeteries and churchyards amenity greenspace outdoor sports facilities green corridors parks and gardens provision for children and teenagers provision for children and teenagers natural and semi natural urban greenspaces outdoor sports facilities allotments, community gardens and city (urban) farms parks and gardens allotments, commuinity gardens and city (urban) farms allotments, community gardens and city (urban) farms provision for children and teenagers provision for children and teenagers parks and gardens parks and gardens parks and gardens natural and semi natural urban greenspaces outdoor sports facilities parks and gardens natural and semi natural urban greenspaces outdoor sports facilities natural and semi natural urban greenspaces outdoor sports facilities outdoor sports facilities

outdoor sports facilities

SAME AS 248 Grassed area SAME AS 250 SAME AS 250 land on side of railway track and by road field in front of house LNR LNR SEE ID 257


Playground playground playground SAM LNR

private tennis club croquet radio controlled car track

(same as 279) community centre

playground playground

Private health club school



	320	Field 1203	2.61	Malo
	321	BBC Sports Ground	9.45	Malo
	322	Fulham Football Club Training	10.79	Malo
	323	Beverley Boys School	1.96	Malo
•	324	Sewage Filter Beds	5.47	Surt
	325	Kingston Uni Amenity Space	0.89	Surb
	326	Tiffin Boys School Playing Field	0.93	King
	327	Land at Kenley Road	0.24	Malo
÷	328	Coombe House	0.25	Malo
	329	Malden Wanderers Cricket Club	2.31	Malo
	330	Amenity Space	0.20	King
	331	Kingston Uni Amenity Space	9.90	Malo
	334	Playing Fields	17.45	Malo
	335	Playing Fields	4.23	Malo
	336	Playing Fields	11.03	Malo
	337	Worcester Park Cricket Club	3.62	
	338	New Malden Squash, Tennis & Badminton Club	0.51	Malo
	339	Old Emanuel	4.91	
	340	Lower Marsh Lane Sewage Works	32.65	King
	341	Scout Hall	0.41	King
	342	Malden Bowling Club	0.14	Malo
	343	R/O of 15 Burford Rd (part of former allotment)	0.37	Malo
	346	Holy Cross School for Girls	1.23	Malo
	347	Holy Cross Prep School	2.89	Malo
	348	Marymount Int'l School	1.59	Malo
	349	Shrewsbury House School	2.01	Surb
	350	Surbiton High School	0.51	King
	351	Field 2647	8.95	Sout
	355	Field 9975	1.19	Surb
	356	Former Nurseries, now Rokeby school playing field	4.04	Surb
	357	St Paul's Primary School	0.70	Sout
	358	Barnfield Youth Centre	0.53	King
	359	Open Space	0.57	Mald
	360	Land to the South of Bargate Close	1.34	Mald
	361	Land southside of Old Kingston Road	3.00	Surb
	362	Land next to Hogsmill River	1.98	Surb
	363	Land at Fox Glove Lane	2.50	Sout
	364	Shrewsbury House School Playing Field	0.00	Sout
	365	Land south of Barwell Trading Estate	0.00	Sout

Idens and Coombe Idens and Coombe Idens and Coombe Idens and Coombe rbiton rbiton igston Town Idens and Coombe Idens and Coombe Idens and Coombe igston Town Idens and Coombe igston Town igston Town Idens and Coombe rbiton gston Town uth of the Borough rbiton rbiton uth of the Borough gston Town Idens and Coombe Idens and Coombe rbiton biton uth of the Borough ath of the Borough uth of the Borough

Non RBK Ownership Non RBK Ownership

natural and semi natural urban greenspaces outdoor sports facilities outdoor sports facilities outdoor sports facilities natural and semi natural urban greenspaces amenity greenspace green spaces within grounds of institution amenity greenspace natural and semi natural urban greenspaces outdoor sports facilities natural and semi natural urban greenspaces natural and semi natural urban greenspaces outdoor sports facilities other amenity greenspace outdoor sports facilities natural and semi natural urban greenspaces green spaces within grounds of institution green spaces within grounds of institution outdoor sports facilities outdoor sports facilities green spaces within grounds of institution natural and semi natural urban greenspaces natural and semi natural urban greenspaces outdoor sports facilities green spaces within grounds of institution outdoor sports facilities amenity greenspace natural and semi natural urban greenspaces outdoor sports facilities

natural and semi natural urban greenspaces

school

Tennis club


Sewage works

Bowls green

Hard playing surface

Hardcourt

school



APPENDIX C

Approach to Value Sorting

Value Matrix

Attribute	Weighting
Site Context	15%
Recreational Value	15%
Structural Role	15%
Amenity Role	15%
Heritage Value	10%
Ecological Value	10%
Educational Value	10%
Cultural Value	10%

Approach to scoring

Site Context (Score out of 15) Weighting 15%

Site Access Arrangements (Q13 of site assessment) Open Access = 5 points Limited number of entry points= 2 points Restricted time/type (membership entry points = 0 points

1 Point awarded for each of the following that applies to the site;

Disabled Pedestrian Cycle Public Transport Private Car Push Chair

Recreational Value (Score out of 48) Weighting 15%

To assess the recreational value of the sites that were surveyed Q21 of Site Assessment was used;

Active Recreation For each major role identified = 2 points For each minor role identified = 1 point N/A = 0

For each role if dedicated provision exists add 2 extra points, if the role is supported informally add 1 extra point.

Informal Recreation For each major role identified = 2 points For each minor role identified = 1 point N/A = 0 For each role if dedicated provision exists add 2 extra points, if the role is supported informally add 1 extra point.

To assess the recreational value of those sites not surveyed as part of the study Q15, Q16 were used to identify the different recreational functions that the open space has. A point was awarded for each of the following recreational functions (N.B score out of 10 - 15% weighting);

Pitch Sports Court Sports Golf Noisy Sports Other Active Children's Play Walking Sitting Cycling Other Informal

Structural Role (Score out of 6) 15% Weighting

With reference to Q11 of the site assessment add one point for each structural role identified.

For those open spaces not surveyed as part of the study structural value was based on existing land use designations. Sites that were designated as green belt, or metropolitan open land scored 1 out of 6 points (N.B they may play more than one structural role but it is not possible to tell without assessing).

Amenity Value (Score out of 20) 15% Weighting

With reference to Q10 of the site assessment points were awarded on the basis of the whether the open space can be viewed from the surrounding area, the type of landscape around the open space;

Complete view = 10 points Partial view = 5 points No view = 0 Points

All hard surface = 10 points Some green spaces e.g. trees or grass verges = 5 points Large wayside gardens or big front lawns = 0 points

Heritage Value (Score out of 10) 10% weighting

Based on existing land use designations.

Score 10 if site includes:

Site located within Conservation area

If not score 0

Ecological Value (Score out of 12) 10% weighting

Based on existing ecological designations.

Site of Metropolitan Importance = 10Site of Borough Importance Grade 1 = 8Site of Borough Importance Grade 2 = 6Site of Local Importance = 4Local Nature Reserve = 2

Educational Value (Score out of 6) 10% Weighting

With reference to Q10 of site survey pro-forma score

Cultural Role (Score out of 6) 10% Weighting

With reference to Q12 of the assessment

One point allocated to each role that an open space plays from the following

Carnival Fair Fireworks Markets Events Programme Indoor Venue

APPENDIX D

Results of Combining Quality and Value for Each Open Space

Relationship between Quality and Value

	Above Average Quality and		•
	Value		Below Average Quality Above Average Value
2	Sir Frances Baker Ground	17	Athlestan Recreation Ground
6	Victoria Recreation Ground	22	Latchmere Recreation Ground
8	Canbury Gardens	26	Recreation Ground
13	Claremont Gardens	40	Green Lane Recreation Ground
14	Fishponds	41	Public Open Space West of Elmbridge Avenue
15	Alexandra Recreation Ground	42	Raeburn Open Space
39	Beverley Park	43	Rose Walk Public Open Space
53	Manor Park	46	Public Open Space East
	Open Land adjoining Dysart		
54	Avenue	62	Elm Road Playground
300	Blagdon Rd Rec Grd	89	Recreation Ground, Fairfield Road
118	Dinton Field	102	King Georges Field
308	Chessington Golf Centre	279	Hawker Centre
	Kings College New Malden Sports		
318	Ground	302	Land adjacent to Jubilee Wood
319	Richard Challoner School	303	Jubilee Wood
323	Beverley Boys School	306	Chessington Wood
326	Tiffin Boys School Playing Field		
328	Coombe House		
331	Kingston Uni Amenity Space		
334	Playing Fields		
335	Playing Fields		· · · · · · · · · · · · · · · · · · ·
336	Playing Fields		
347	Holy Cross Prep School	· .	
349	Shrewsbury House School		
350	Surbiton High School		
357	St Paul's Primary School		
358	Barnfield Youth Centre		
	Shrewsbury House School Playing		
364	Field		

31 34 45 99 103 104	Below Average Quality and Value Recreation Ground Cromwell Avenue Recreation Ground Public Open Space West Land at Coppard Hill North Church Fields Recreation Ground Nature Reserve, Public Open Space	90 289 309 313 314 315	Below Average Kingfisher Centri King Edwards R Land behind Dra Kingston Uni Sp Maori Sports Gr Richard Challon
111	Kingston Road Recreation Ground	316	Kings College E
268	Mansfield Open Space and playground	<u>3</u> 17	LSE Sports Gro
269	Public Open Space	322	Fulham Football
291	Rear of Chessington Hill Park	325	Kingston Uni An
301	North End of Leatherhead Golf Course	327	Land at Kenley
304	Sixty Acre Wood	329	Malden Wander
305	Barwell Lane	330	Amenity Space
307	Land South of Golf Centre	337	Worcester Park
310	Land at Drake Road	338	New Malden Sq
311	Sports ground	339	Old Emanuel
312	Former Sports Ground, Clayton Road	342	Malden Bowling
320	Field 1203	346	Holy Cross Scho
324 340 341 351 355 360 361 362	Sewage Filter Beds Lower Marsh Lane Sewage Works Scout Hall Field 2647 Field 9975 Land to the South of Bargate Close Land southside of Old Kingston Road Land next to Hogsmill River	356 359	Former Nurserie Open Space
363	Land at Fox Glove Lane		
365	Land south of Barwell Trading Estate		

verage Value, Above Average Quality r Centre, ards Recreation Ground ind Drake Road

Uni Sports Ground orts Ground, now The River Club Challoner School Playing Fields

lege Extensions ts Ground

ootball Club Training Uni Amenity Space enley Road /anderers Cricket Club

r Park Cricket Club len Squash, Tennis & Badminton Club

owling Club s School for Girls

urseries, now Rokeby school playing field